

EAST RIVERFRONT ASSET STUDY

PREPARED FOR

City of Detroit General Services Department Parks and Recreation Division Public Space Planning Unit

Tim Karl, Chief of Landscape Architecture Dara O'Byrne, Cheif Parks Planner Maria Galarza, Parks Planner

SPECIAL THANKS TO

the residents and stakeholders who contributed their time and provided their expertise to this study and throughout the process by attending meetings, focus groups, interviews, and taking surveys.

CONSULTING PARTNERS

ROSSETTI Crossroads Consulting E. Austell Associates F3 Marina Interface Studio L.S. Brinker Company Michael Stone Richards Miller, Canfield, Paddock and Stone Paxahau Plante Moran Real Estate Investment Advisors

The Mannik & Smith Group

2021 - 2022

TABLE OF CONTENTS

00	EXECUTIVE SUMMARY PROJECT PURPOSE AND GOALS PROCESS AND COMMUNITY ENGAGEMENT RECOMMENDATIONS DEVELOPMENT PROCESS SITES IN CONTEXT
01	CIVIC CENTER
02	THE ARETHA FRANKLIN AMPHITHEATRE & PARK
03	GOLD COAST OWEN PARK ERMA HENDERSON PARK AND MARINA STOCKTON PARK
04	MARINA DISTRICT
A	APPENDIX A - COMPREHENSIVE CONDITIONS ASSESSMENT APPENDIX B - COMMUNITY ENGAGEMENT SUMMARIES APPENDIX C - SITE ANALYSIS DIAGRAMS APPENDIX D - ERMA HENDERSON MARINA ASSESSMENT APPENDIX E - RIVERSIDE MARINA ASSESSMENT REPORT


OO ABOUT THE STUDY

EXECUTIVE SUMMARY

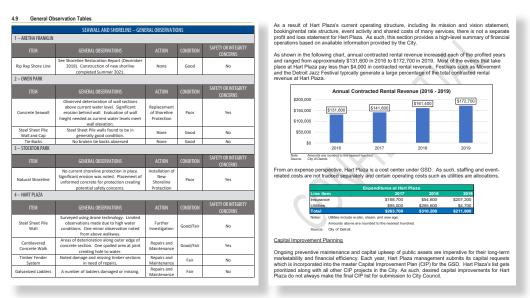
Every five years the City of Detroit undergoes a process to update its Parks & Recreation Strategic Plan (PRSP). In 2021, the Parks & Recreation Division launched a citywide community engagement campaign including surveys, focus groups, and meetings across the city. As part of the overall effort to analyze the park system (the PRSP), the City of Detroit conducted an in-depth analysis of unique city-owned sites along the city's East Riverfront (the East Riverfront Asset Study-ERAS) to understand how Detroiters use these riverfront sites now and how they envision them in the future. The goal of the ERAS was to understand the condition of the sites and develop a collective vision and actionable plan for creating vibrant, sustainable destinations.

As part of the planning process for these important riverfront sites, the City of Detroit and the planning team hosted

a series of public engagements which served as a forum for residents, park users, and community leaders to review the opportunities and challenges of the sites and collectively propose ideas and recommendations to improve them in the future. Throughout the project there were three rounds of public engagement at different stages of the planning process. In total, approximately 810 community participants provided input to this study.



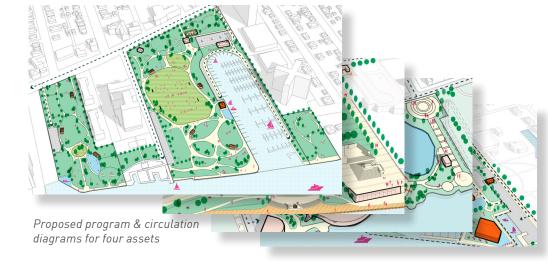
The planning team performed an extensive analysis of the structural, civil, electrical, mechanical, and operational components current sites and participants in community meetings and surveys provided valuable feedback about the site's existing conditions from a users' perspective, all which informed the concept designs and overall recommendations.



An excerpt from Condition Assessment & Seawall Shoreline Investigation Report

An excerpt from Hart Plaza Management and Operations Analysis Report

High level, pragmatic concepts were developed to align with both required infrastructure improvements and public input, as well as capitalizing on opportunities and needs in the larger network of the collection of public assets on the Riverfront. These design concepts were used to estimate future capital improvement projects that will require additional planning design and engineering.



Design concepts were coordinated between various City departments to ensure alignment with future strategies and priorities. Preliminary cost estimates were developed around two categories: capital projects and capital improvements and repairs that were identified in the conditions assessment phase. The concept for each asset combined with community input and estimated costs, informed the preliminary phasing.

While future planning, community engagement and inter-departmental coordination will be required to deliver specific implementation projects, – The City of Detroit can utilize this comprehensive study and recommendations to assist in capital planning with the goal of providing quality public spaces on the Riverfront to Detroiters.

EAST RIVERFRONT ASSET STUDY

PURPOSE & GOALS OF THE PROJECT

PARKS & RECREATION STRATEGIC PLAN

Every five years the City of Detroit undergoes a process to update its Parks & Recreation Strategic Plan (PRSP). In 2021, the Parks & Recreation Division launched a citywide community engagement campaign including surveys, focus groups, and meetings across the city. The information gathered during this engagement process was analyzed and used to produce the 2022-2032 Parks and Recreation Strategic Plan.

EAST RIVERFRONT ASSET STUDY

As part of the overall effort to analyze the park system (the PRSP), the City of Detroit selected the Detroit based firm ROSSETTI through a competitive bidding process to conduct an in-depth analysis and provide recommendations of unique city-owned sites along the city's East Riverfront aimed to learn how Detroiters use these riverfront sites now and how they envision them in the future, and develop a collective vision and actionable plan for creating vibrant, sustainable destinations along the riverfront.

The goals of this study are to:

- 1. Assess current infrastructure conditions and prioritize critical improvements,
- 2. Develop strategies and conceptual designs for redevelopment, and
- 3. Establish a strategy for operations and phased capital investment.

The four areas included in the study are:

- Civic Center
 (Hart Plaza, Spirit Plaza and The monument to Joe Loius)
- 2. The Aretha
- 3. Gold Coast

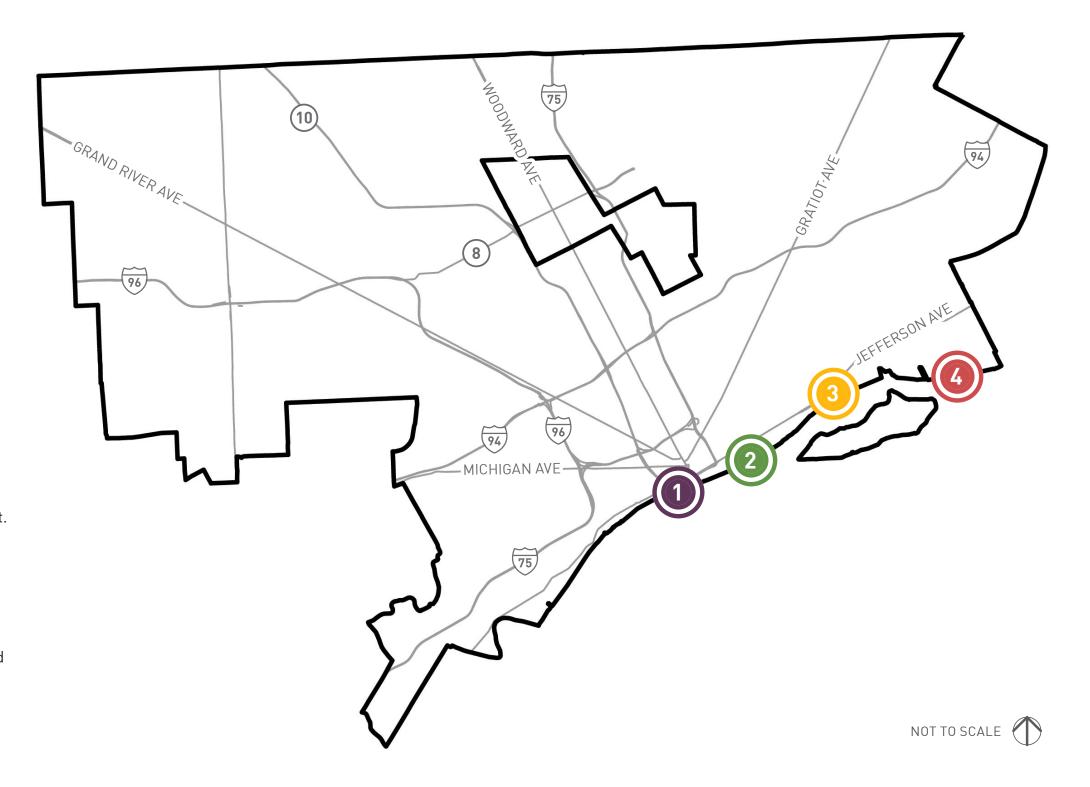
(Owen Park, Erma Henderson Park, Erma Henderson Marina, and Stockton Park)

4. Marina District

(Riverside Marina, St. Jean Boat Launch, Engel Memorial Park, and Reid Memorial Park)

Opportunities for further analysis that are not covered in this study include:

- Shoreline habitat restoration and typologies
- Blueways and connections to the Great Lakes



PROJECT TIMELINE AND COMMUNITY ENGAGEMENT

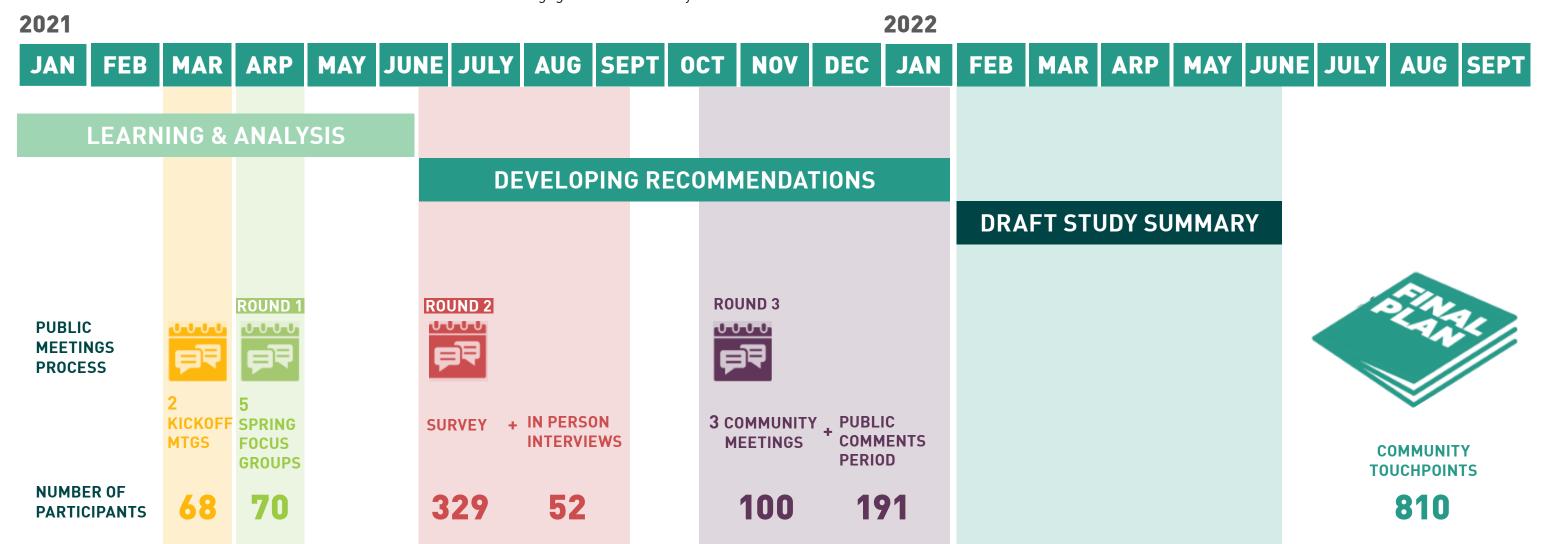
To incorporate an inclusive planning process for these important riverfront sites, the City of Detroit and the planning team hosted a series of public engagement events that allowed residents, park users, and community leaders to review the opportunities and challenges of the sites and collectively propose ideas and recommendations to improve them in the future.

Throughout the project there were three rounds of public engagement at different stages of the planning process.

Round 1, which took place in the spring of 2021, included two kickoff meetings and five focus group meetings; Round 2, in the summer

of 2021, included surveys and in-person interviews; and Round 3, in the fall of 2021, included three community meetings to review recommendations and gather feedback. In total, approximately 810 community participants provided input to this plan throughout the planning process.

In total, 68 participants joined round 1 kickoff meetings and 70 participants joined focus group meeting; 329 community participants shared their inputs in the community survey in round 2, and 52 stakeholders were interviewed in person by the team; 100 participants attended community meetings and 191 participants provided input to the marina survey during round 3. See project Appendix C for more information on public engagement and survey results.



DEVELOPING RECOMMENDATIONS



1.COMMUNITY FEEDBACK

COMMUNITY MEETINGS

FOCUS GROUPS

STAKEHOLDER MEETINGS

COMMUNITY SURVEY

EVENT PRODUCERS STAKEHOLDER SESSIONS



2. TECHNICAL OBSERVATIONS AND ANALYSIS

CONDITION ASSESSMENT AND SEAWALL SHORELINE INVESTIGATION

URBAN DESIGN AND CIRCULATION AND PROGRAMMING ANALYSIS

HART PLAZA MANAGEMENT AND OPERATIONS REVIEW

HART PLAZA HISTORY REVIEW AND RECOMMENDATIONS

HART PLAZA EVENTS RECOMMENDATIONS

BEST PRACTICES FOR THE ARETHA MANAGEMENT

RIVERSIDE MARINA CONDITION ASSESSMENT AND RECOMMENDATIONS

ERMA HENDERSON MARINA CONDITION ASSESSMENT AND RECOMMENDATIONS

ST. JEAN BOAT LAUNCH CONDITION ASSESSMENT



3. INTER-AGENCY COORDINATION

HISTORIC DESIGNATION ADVISORY BOARD (HDAB)

PLANNING AND DEVELOPMENT DEPARTMENT (PDD)

PLANNING AND DEVELOPMENT DEPARTMENT (PDD) - HISTORIC

DEPARTMENT OF PUBLIC WORKS (DPW)

BUILDINGS, SAFETY ENGINEERING, AND ENVIRONMENTAL DEPARTMENT (BSEED)

GREAT LAKES WATER AUTHORITY (GLWA)



RECOMMENDATIONS

Recommendations in this study will serve as a guide when each of the sites is considered for future improvements. In general, recommendations and design concepts will be further develop through additional community engagement and City departments coordination.

SITES IN CONTEXT

In recent years there have been renewed efforts undertaken to transform the Detroit Riverfront into a dynamic accessible public space. The first phase of this transformation began in 2003 with the development of the first three and a half miles of the Riverwalk between the former Joe Louis Arena and Gabriel Richard Park. Since that time, the Detroit Riverfront Conservancy (The Conservancy) has worked to make Detroit's riverfront vibrant and accessible from the Ambassador Bridge to the MacArthur (Belle Isle) Bridge.

While The Conservancy continues to play a leading role in the revitalization of Detroit's riverfront, the organization has partnered with a number of other entities to develop the assets and public

spaces that now comprise the East Riverfront. This includes: the recent improvements to Milliken State Park and Harbor by the Michigan Department of Natural Resources (MDNR); planning efforts by the City's Planning and Development Department; the completion of the East Riverfront Framework Plan in 2018 by the Detroit Economic Growth Corporation; and major ongoing investments by the General Services Department in Hart Plaza, the Aretha Franklin Amphitheater (formerly Chene Park) and Erma Henderson Park and Marina.

Assets and Planning Context

City of Detroit-owned assets along the East Riverfront make up approximately 180 acres, of which 30 acres are managed and operated by partner organizations. These assets play a key role

in the character and development of the riverfront and were considered within the context of adjacent sites.

The four East Riverfront sites at the focus of this study are part of a larger network of riverfront parks along the Detroit River. Each park within the network offers Detroiters a distinct experience.

Types of parks assets along the East Riverfront include:

- East Riverfront Asset Study sites (part of this study)
- City-owned parkland
- State-operated parkland
- Parks managed and operated by the Detroit Riverfront Conservancy

