HLAND

HAMTRAMCK

### JOE LOUIS GREENWAY

ALL PARTICIPANTS ARE MUTED AND VIDEO IS OFF

WE'LL GET STARTED IN A FEW MINUTES

WE WILL BE RECORDING THE DONCAST MEETING TO SHARE ONLINE.

COMMUNITY OUTREACH MEETING

## JOE LOUIS GREENWAY

JUNE 27, 2022







### MEETING NOTICE

#### **CITY OF DETROIT**

### **Notice of Public Outreach**

You are invited to give input on the following proposal.

#### **PROPOSAL**

#### Joe Louis Greenway Community Outreach Meetings (W Davison to E McNichols)

#### **OUTREACH DETAILS**

GSD will present at 2 city-wide online DONCAST meetings on May 23, 2022 and June 27, 2022, in partnership with the Department of Neighborhoods.

Join via Conference Call

(312) 626-6799 (346) 248-7799 Meeting ID # 363-140-9738 Zoom: http://cityofdetroit.zoom.us/j/3631409738

#### **ADMINISTRATIVE SUMMARY**

The Joe Louis Greenway is a proposed 27.5-mile pathway for walkers, joggers, and cyclists. The goal of this presentation is to share the designs and costs of installing bike lanes and the security system on segments between Davison to E McNichols.

The approximate costs of the bike lanes and security system are below: Installation of the bike lanes will cost approximately \$4.6 million. Installation of the camera surveillance technology is estimated at \$3.9 million. Construction start date anticipated for Spring 2024.

#### **ONLINE FEEDBACK**

Send feedback to: joelouisgreenway@detroitmi.gov

For information about the Joe Louis Greenway, visit www.joelouisgreenway.com



With advance notice of seven calendar days, the City of Detroit will provide interpreter services at public meetings, including language translation and reasonable ADA accommodations. Please contact the Civil Rights, Inclusion and Opportunity Department at (313) 224-4950, through the ITY number 711, or email circle@detroitmil.gov to schedule these services.

# AGENDA

- 1. INTRODUCTIONS
- 2. FRAMEWORK PLAN
- 3. CURRENT CONSTRUCTION
- 4. FUTURE CONSTRUCTION
- 5. NEIGHBORHOOD PLANNING STUDY
- 6. DISCUSSION



### INTRODUCTIONS

GENERAL SERVICES
DEPARTMENT STAFF



JASMINE BARNES Chief of Policy and Engagement



**DARA O'BYRNE**Chief Parks Planner



**TIM KARL**Chief of Landscape
Architecture



CHRISTINA
PELTIER
Project Manager,
Joe Louis Greenway



**DAVE TOBAR**Construction
Administration



WILLIAM McCARLEY Landscape Architect, Joe Louis Greenway



**HANAN YAHYA**Project Manager,
Joe Louis Greenway



IDREES MUTAHR Project Manager, Joe Louis Greenway

JOE LOUIS GREENWAY

### FRAMEWORK PLAN

www.joelouisgreenway.com























# CITIZEN ADVISORY COUNCIL



ROCHELLE LENTO

District 2



VICTORIA GRIFFIN District 3



ASHIA PHILLIPS

District 5



RUSHANN

**LONG**District 6



SHANDRA PICKENS

District 7 High



**WILLIE FAISON** 

Highland Park



KATHY ANGERER

Hamtramck



KAILEIGH BIANCHINI

Dearborn

# THE VISION

#### The greenway will:

- 1. Enhance residents' **quality of life** and promote community development
- 2. Promote equality and equity
- 3. **Connect** people and places



### ROUTE

### 27.5 miles of pathway that provides a safe loop around the region and:

Consists of new trails and on-street bike lanes

Links to existing trails and an international pedestrian and bicycle crossing

Connects Dearborn, Hamtramck, Highland Park, and five council districts



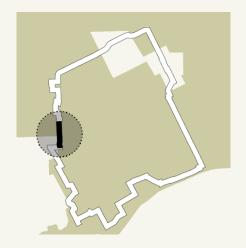
# CURRENT CONSTRUCTION





# FUTURE TRAIL

WARREN TO JOY



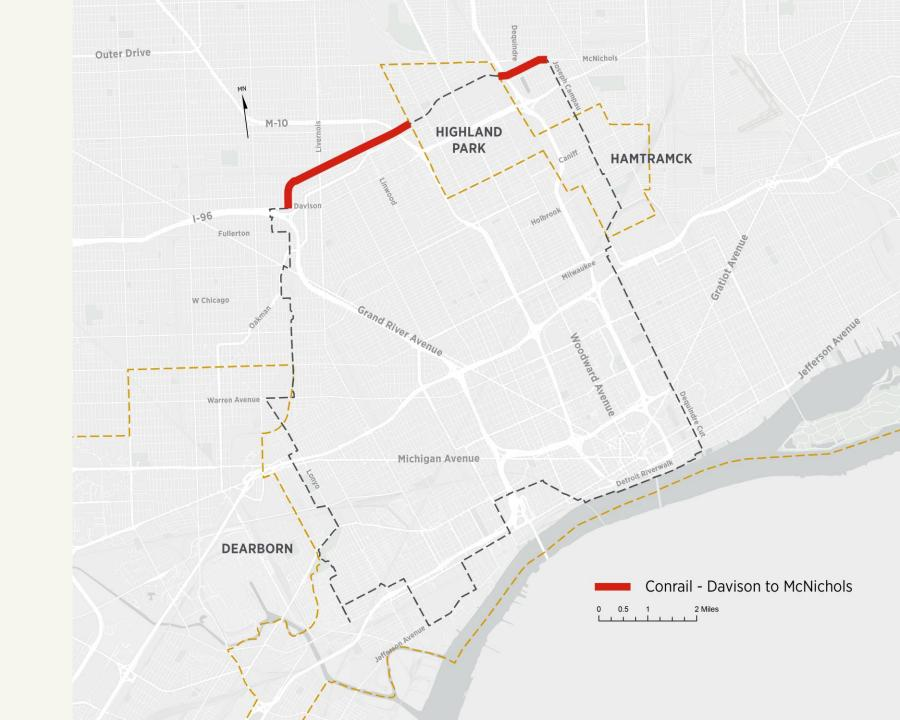




# FUTURE CONSTRUCTION

PAST MEETING
DECEMBER 08, 2021
Response activity plan required meeting

CONSTRUCTION BEGINS 2024



# ENVIRONMENTAL CLEAN-UP

### Environmental cleanup required by the State (EGLE):

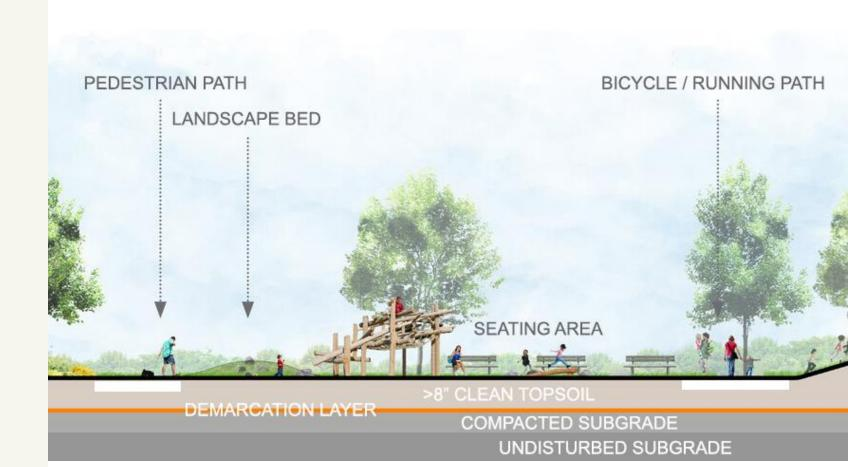
Environmental assessment and analysis

Removal and disposal of soil in some places; replacing with clean fill

8" minimum of clean soil and restored landscape over Greenway

Brightly colored fabric separates clean soil from contamination

Completed greenway will not pose unacceptable environmental risks to users



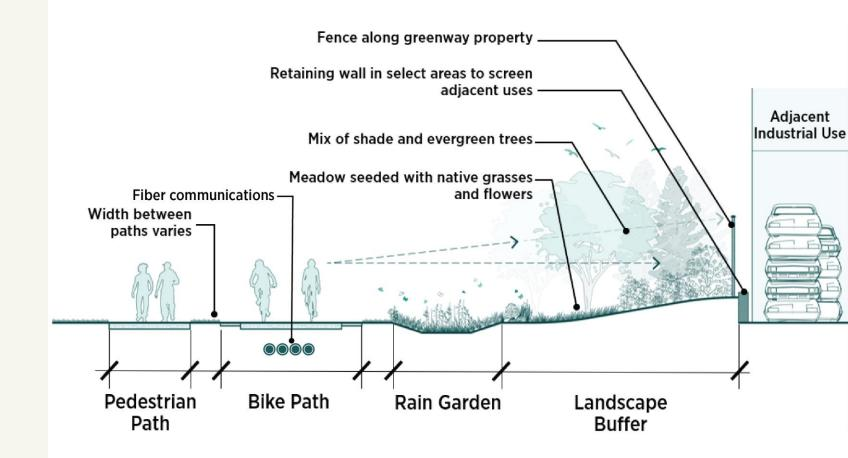
### LANDSCAPE BUFFER

Stormwater management

Fiber-optic cables

Industrial buffer

Native species



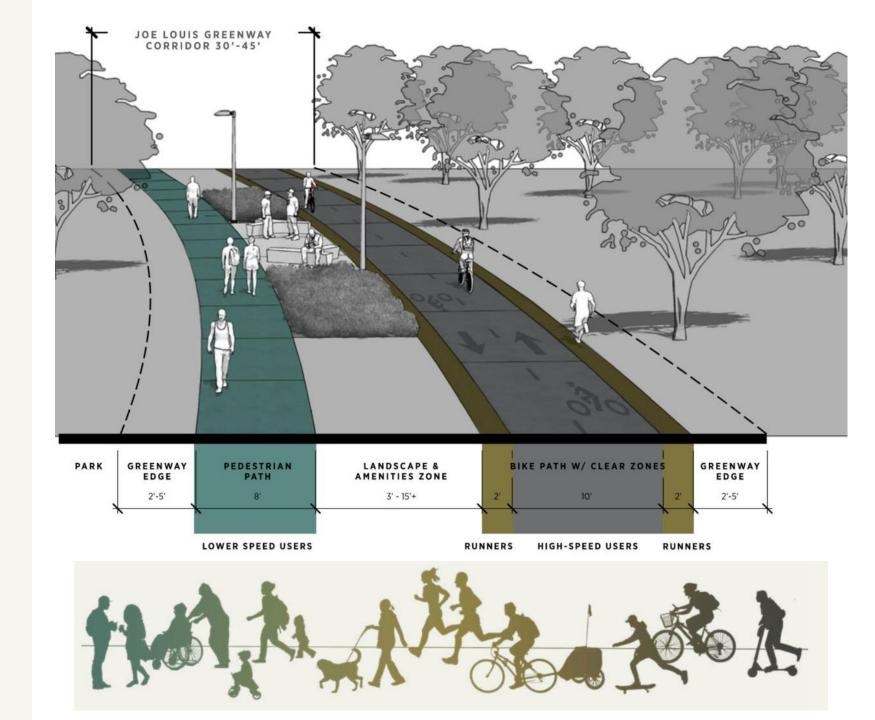
# PATHS FOR DIFFERENT USERS

Dedicated pedestrian path for slower users

Clear zone on edge of bike path for runners and joggers

Bike path for high-speed uses such as bikes and scooters

Bike lane installation: \$4.6 Million



## SAFETY FEATURES

Maintained visibility

Multiple access points

Safe street crossings and bike lanes

Security elements such as call boxes and cameras

Lighting

Wayfinding signage



### SAFETY ELEMENTS

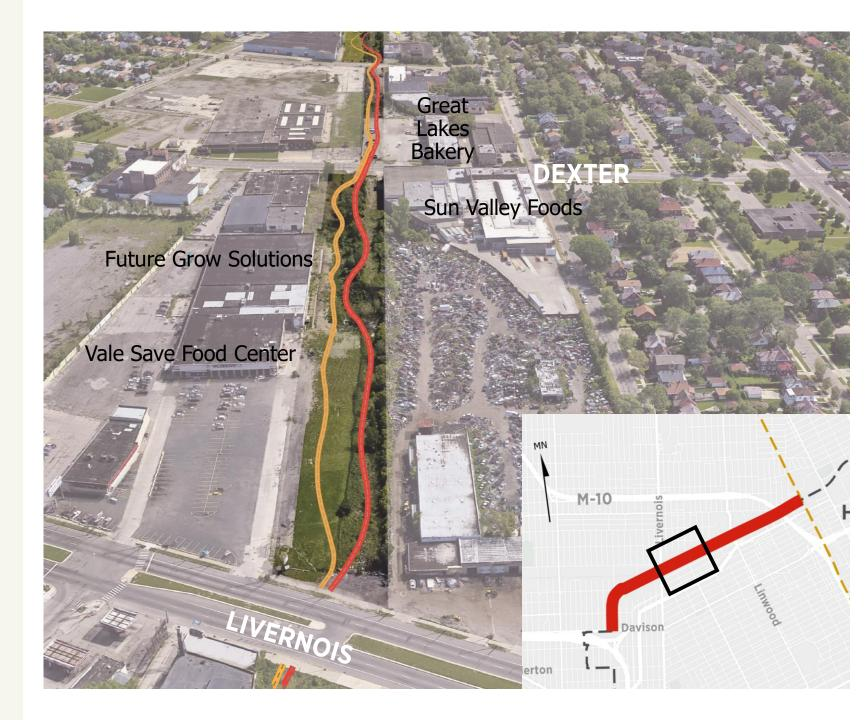
"SAFETY IS VERY IMPORTANT TO ME AND I FEEL VERY COMFORTABLE USING THE EXISTING GREENWAYS."

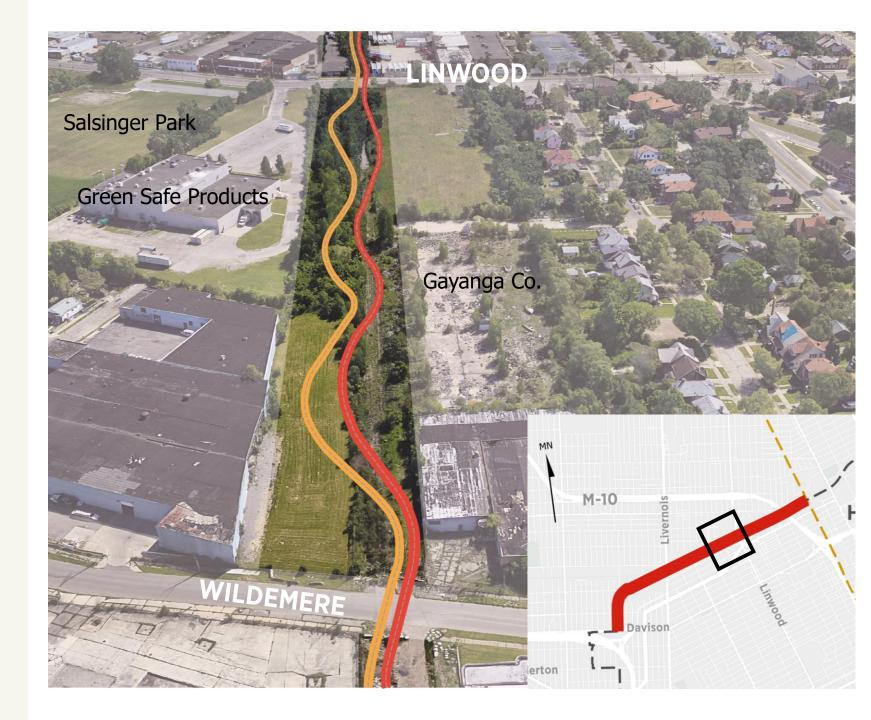
—Phase 1 CommunitySurvey Response

Security features: \$3.9 Million

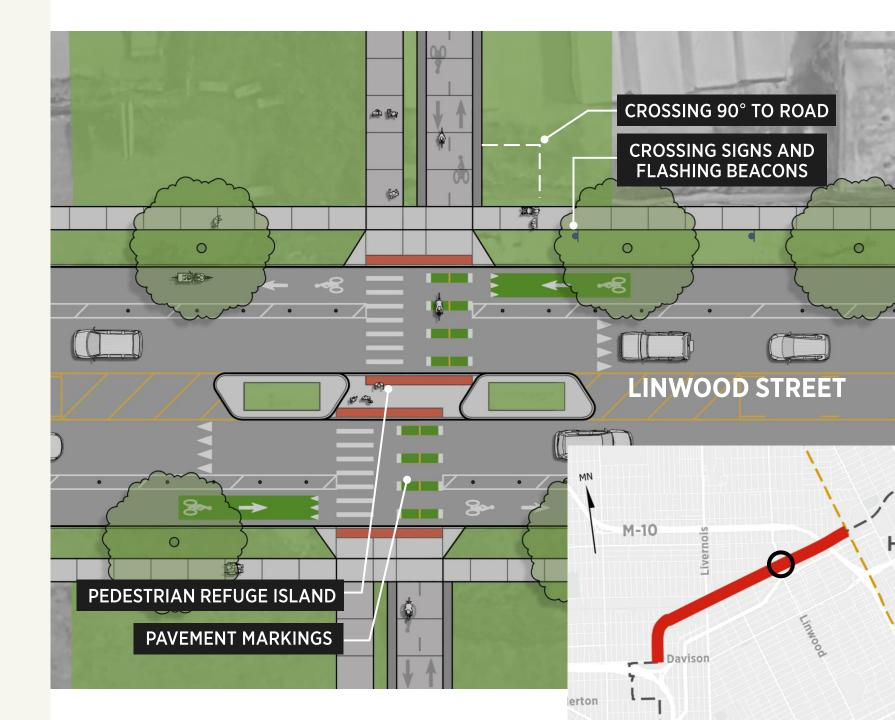








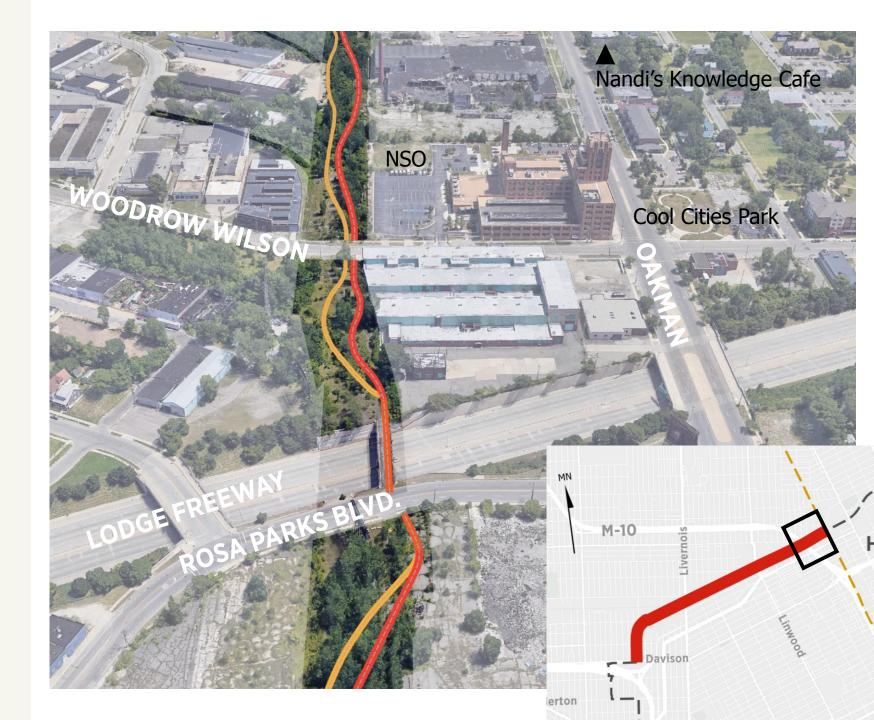
# PROPOSED CROSSING



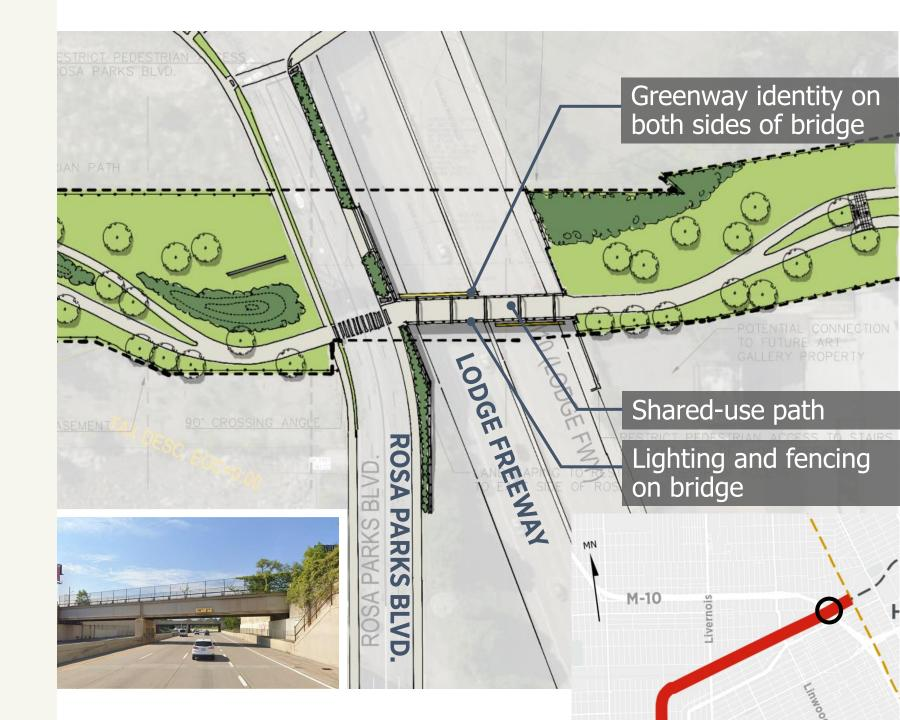
# LINWOOD CROSSING



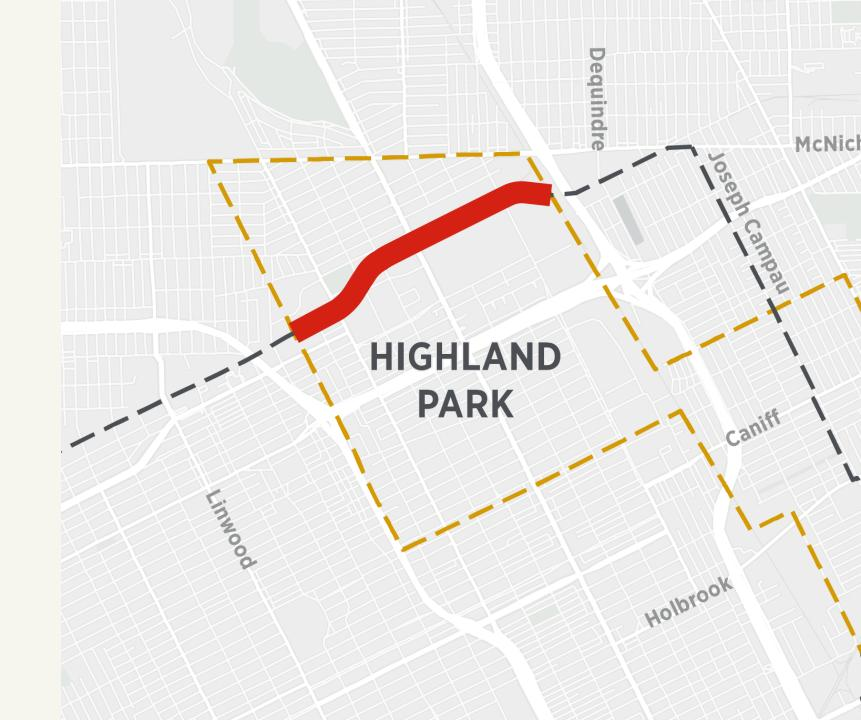




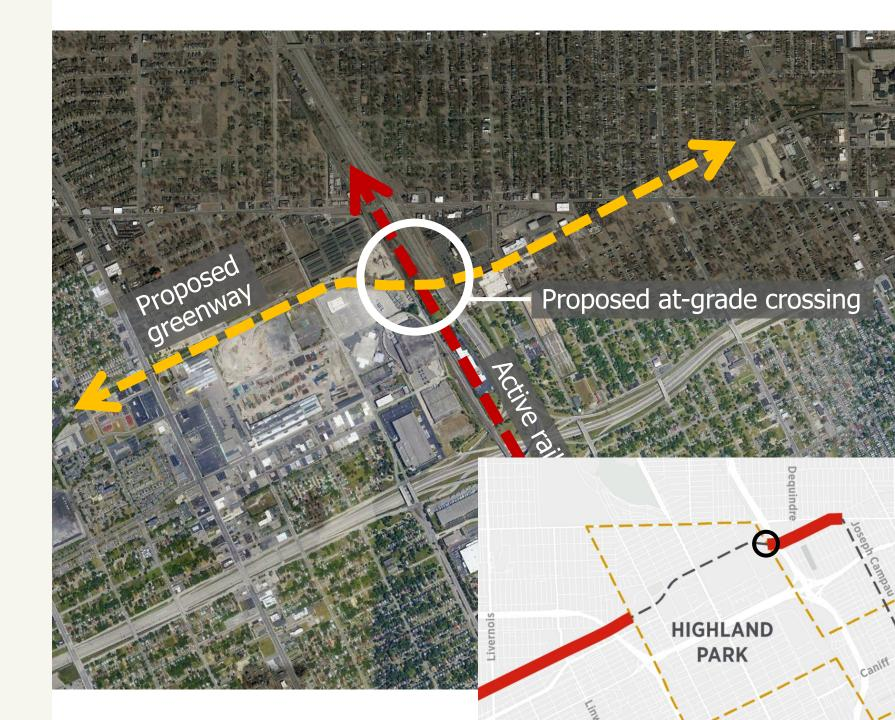
### M-10 CROSSING



# HIGHLAND PARK



## RAIL CROSSING

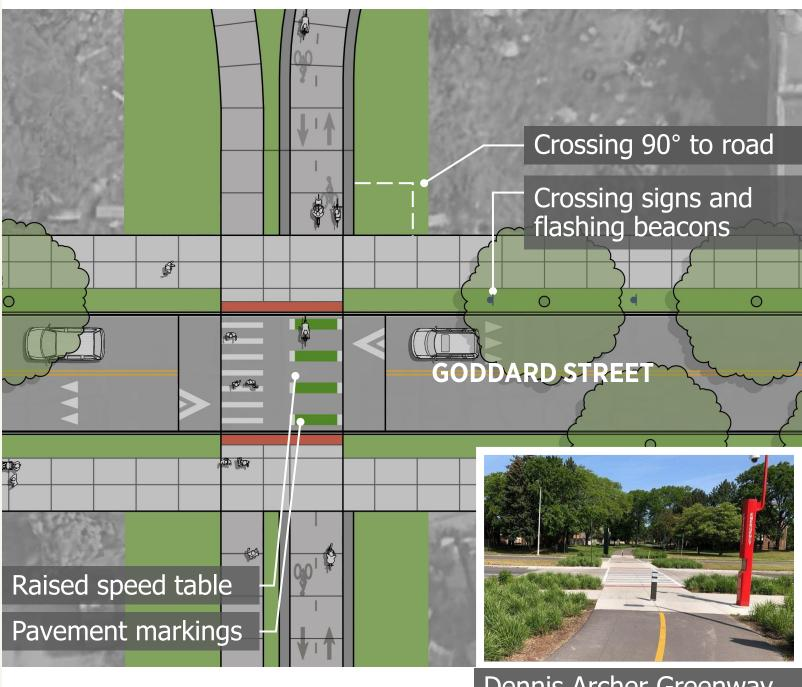


# 1-75 UNDERPASS





### ROAD CROSSING



Dennis Archer Greenway

NEIGHBORHOOD PLANNING STUDY

### MEETING NOTICE

#### CITY OF DETROIT

### **Notice of Public Outreach**

You are invited to give input on the following proposal.

#### **PROPOSAL**

Joe Louis Greenway Neighborhood Planning Study Contract Community Outreach Meetings

#### **OUTREACH DETAILS**

PDD will present at 2 city-wide online DONCAST meetings at 5pm on May 23, 2022 and June 27, 2022, in partnership with the Department of Neighborhoods.

Join via ZoomConference Call (312) 626-6799 (346) 248-7799 Meeting ID # 363-140-9738

#### **ADMINISTRATIVE SUMMARY**

The Joe Louis Greenway is a proposed 27.5-mile pathway for walkers, joggers, and cyclists. The Joe Louis Greenway Neighborhood Planning Study will create a consolidated and actionable vision for the neighborhoods and industrial corridors adjacent to the Joe Louis Greenway route within the City of Detroit, building upon the vision for inclusive growth and economic opportunity identified in the previously completed Joe Louis Greenway Framework Plan.

The goal of this presentation is to share the scope of work and outreach methodology proposed for the neighborhood planning study, which is anticipated to start approximately Fall 2022 and impact neighborhoods adjacent to the 27.5 mile Joe Louis Greenway route.

Full costs of this planning study contract can not be confirmed until all proposals are received.

#### **ONLINE FEEDBACK**

Send feedback to: joelouisgreenway@detroitmi.gov

For information about the Joe Louis Greenway, visit www.joelouisgreenway.com



With advance notice of seven calendar days, the City of Detroit will provide interpreter services at public meetings, including language translation and reasonable ADA accommodations. Please contact the Civil Rights, Inclusion and Opportunity Department at (313) 224-4950, through the TIY number 711.0 email circle@edictionil.gov to schedule these services.

### INTRODUCTIONS

PLANNING AND DEVELOPMENT DEPARTMENT STAFF:



KATY TRUDEAU

Deputy Director,
Planning & Development
Department



KAREN GAGE

Director of Design and
Development
Innovation



JULIE CONNOCHIE Industrial Planner



MICHELE FLOURNOY Urban Designer, Greenways and Open Space Coordinator



JOSEPH KEMP
City Planner, Engagement
Coordinator, Joe Louis
Greenway




DANIEL STEFANSKI Real Estate Development Manager, Joe Louis Greenway

### JLG NEIGHBORHOOD INVESTMENT OPPORTUNITIES







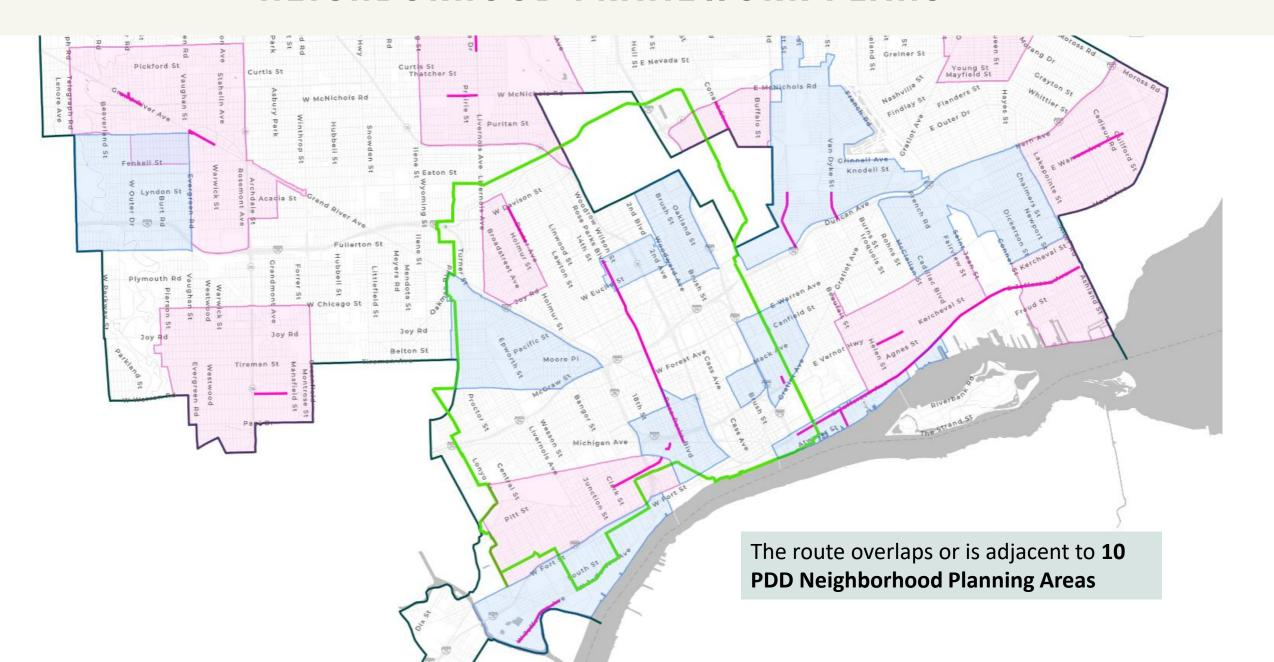






MICROENTERPRISE & SMALL BUSINESS

### **NEIGHBORHOOD FRAMEWORK PLANS**



# INCLUSIVE ECONOMIC OPPORTUNITY

#### **OBJECTIVES:**

Build Wealth

Ensure affordable housing

Create jobs

Sustain and grow existing businesses

GROWING MARKET

STABLE MARKET

CHALLENGED MARKET

INDUSTRIAL MARKET Activate and Protect: Encourage new investment and protect existing residents/businesses

**Stabilize and Prepare:** Protect homeownership and prepare for future investment

**Sustain and Enhance:** Improve quality of life through enhanced maintenance

**Cultivate and Fuel:** Grow industrial jobs of all types




### **BUILDING ON LESSONS FROM OTHER CITIES**



**ATLANTA** 



**INDIANAPOLIS** 

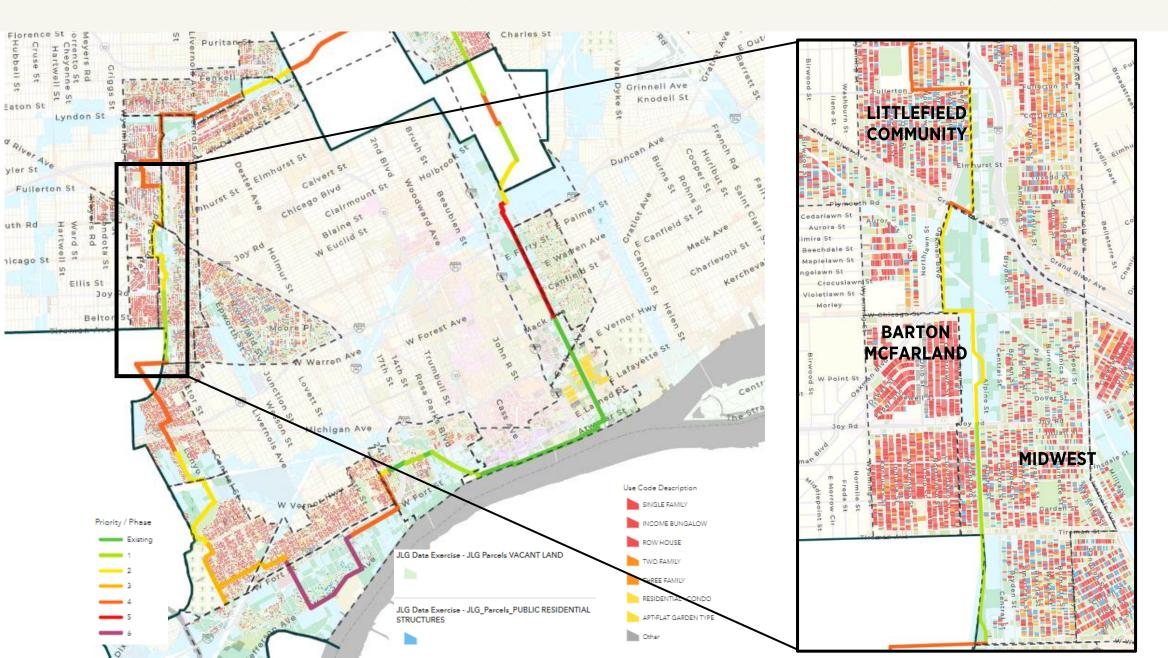


CHICAGO

#### **NEIGHBORHOOD PLANNING SCOPE OF WORK**

- 1. **Community Engagement:** Engage the communities adjacent to the Joe Louis Greenway in a specific conversation about neighborhood development including not only <u>near term needs</u> to ensure successful connections to the Greenway as a neighborhood asset, but also a long-term <u>vision for equitable growth</u> to inform land use and policy recommendations.
- 2. Market Growth Projection: Quantify economic impacts anticipated as a result of greenway construction in order to provide confidence to residents and investment community as well as inform strategies to protect affordability and establish a phased development pipeline strategy.
- **Zoning Analysis & Land Use Policy:** Identify updates to Zoning & Master Plan of Policies to incorporate the JLG itself as well as additional updates and design guidelines based on neighborhood feedback, existing conditions, and future land use recommendations.
- 4. Neighborhood Development Strategy Investigate Financing strategies to support future development and expanded programs to stabilize neighborhoods and protect housing affordability. Explore partnerships, policies and programs to enable and promote activation along and on the greenway by local small business and community partners and streamline new investment to strengthen neighborhoods and business corridors near the greenway.
- 5. Neighborhood Areas Development Framework Develop a place-based, resident-informed framework to catalog existing neighborhood assets, cultural landmarks, destinations and critical corridors/routes as well as identify opportunities for new investment to activate, beautify and connect spaces along or near the Joe Louis Greenway.
- 6. Implementation Plan Develop phased strategy for implementation of new policy, processes and programs, including identification of implementation partners, quantification of anticipated outcomes and clarification of funding gaps and/or resources to prepare the City to seek additional funds as required.
- 7. **Concept Design:** Develop vision for priority opportunities including right-of-way improvements, commercial corridor beautification, tactical, temporary and permanent vacant land activation and where merited, new development sites.

### RESIDENTIAL NEIGHBORHOODS ENGAGEMENT & OUTREACH



#### **ZONING ANALYSIS & LAND USE POLICY**




#### **OUTCOMES**

- Quantify potential market impacts of greenway investment on surrounding neighborhoods
- Recommend future land uses alongside greenway
- Summarize proposed Masterplan map & text updates to incorporate Joe Louis Greenway
- Establish design guidelines & policy recommendations to support future development and beautify existing properties along the greenway
- Identify critical infrastructure gaps & opportunities

#### **NEIGHBORHOOD AREA FRAMEWORK PLANS**

#### **CONNECTIONS**

#### TO EXISTING ASSETS



**LOCAL SPURS & WAYFINDING** 

#### **DEVELOPMENT**

#### TO ACTIVATE VACANT BUILDINGS & LOTS







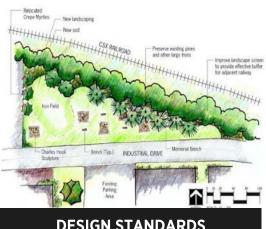


**DESTINATIONS ON GREENWAY** 

#### **POLICY**

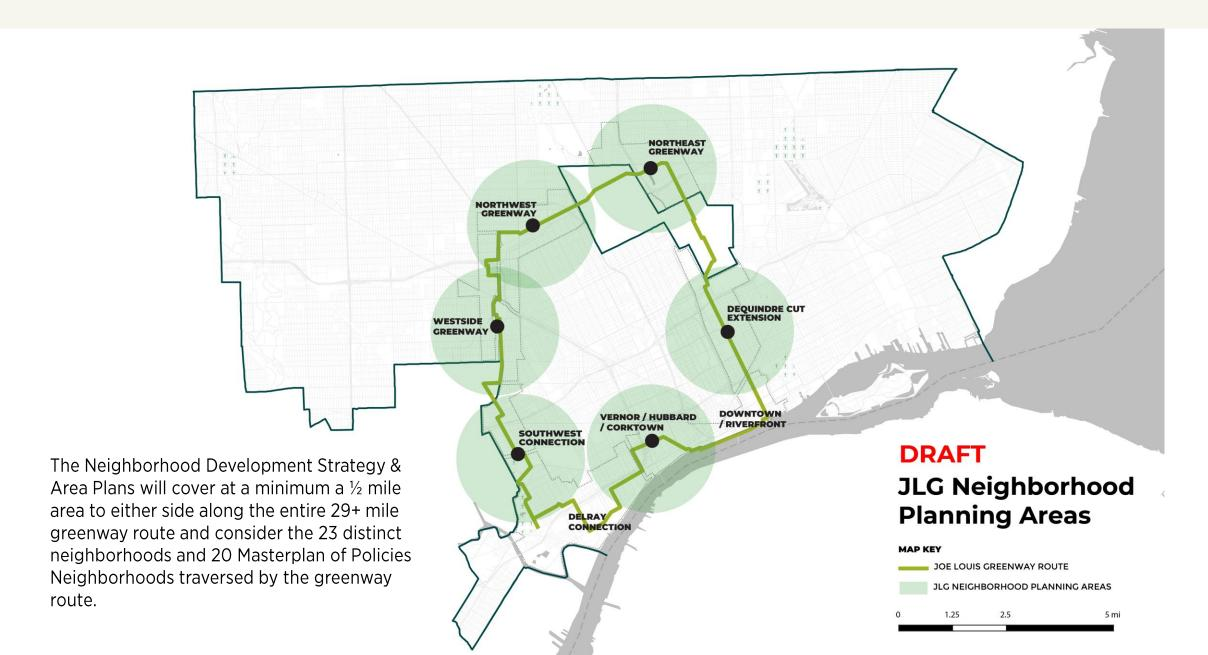
#### TO GUIDE FUTURE LAND USE





**DESIGN STANDARDS** 

#### **NEIGHBORHOOD PLANNING AREAS**



#### PLANNING TIMELINE

#### **GREENWAY CONSTRUCTION**

CONRAIL PHASE 1
& WARREN GATEWAY

CONRAIL PHASE 2 LITTLEFIELD EXT. DEQUINDRE CUT EXTENSION

LONYO
PATTON PARK

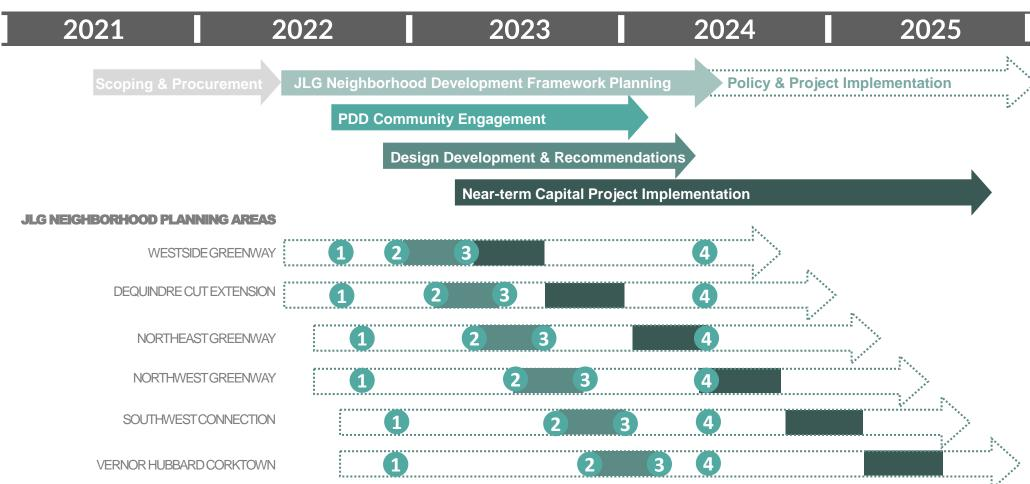
CONRAIL NORTHSIDE

SPRINGWELLS & DELRAY

CHADSEY

CONRAIL HIGHLAND PARK

#### JLG NEIGHBORHOOD PLANNING



#### **COMMUNITY ENGAGEMENT MEETINGS**



#### THANK YOU!

### STAY INVOLVED

### ADDITIONAL QUESTIONS OR COMMENTS:

joelouisgreenway@detroitmi.gov (313)279-8248

#### **FOLLOW FOR UPDATES:**

- www.joelouisgreenway.com
- Facebook.com/JoeLouisGreenwayy

