

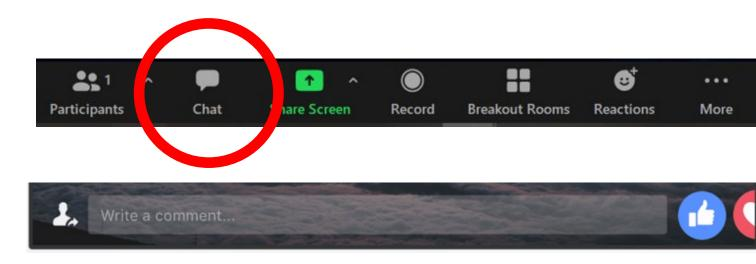
## How to Participate + Sign In

#### **Zoom Participants:**

Send questions or comments using the 'Chat' tool

#### **Phone Participants:**

Press \*6 to Unmute, then \*9 to Raise Hand



# This meeting will be recorded and posted to: detroitmi.gov/RooseveltPark



## Agenda

About the Project

Continuing the Vision

**Community Engagement** 

Roosevelt Park Design Concept

**Breakout Rooms** 

Conclusion

#### **Project Team**



#### **Antoine Bryant**

Director of Planning and Development

#### **Kevin Schronce**

**Design Director** 



#### Vince Keenan

Major Projects Manager

#### **Eva Torres**

District 6 Manager

#### **Antonio Mora-Mills**

District 6 Deputy Manager



#### Tim Karl

Chief of Landscape Architecture **Sandra Stahl** 

General Services Department Director

#### **Brad Dick**

**Group Executive** 

#### **Barry Burton**

Horticulturist/Beautification

#### **Dara O'Byrne**

Chief Parks Planner



#### **Shamori Whitt**

Parks Planner



Deputy Chief of Landscape Architecture

Jeff Klein



#### John DeRuiter

**Assistant Chief of** Landscape Architect



**OHM Advisors** 

SCAPE Woods and Watts Effect | Tim Boscarino SME

# About the Project

#### Goals and Objectives



Outcome from the Corktown Neighborhood Framework Plan



Prioritize Surrounding Communities



**Unify Roosevelt Park** 



Respect Park's History and Legacy



**Create Iconic Park for the Present and Future** 





## **Budgeted Investment**

- Phase 1 Investment will set the vision for the park
- \$4 Million investment will provide:
  - Road removal
  - Unify the Park
  - New walks
  - New plantings
  - Lighting





#### **Project Timeline**

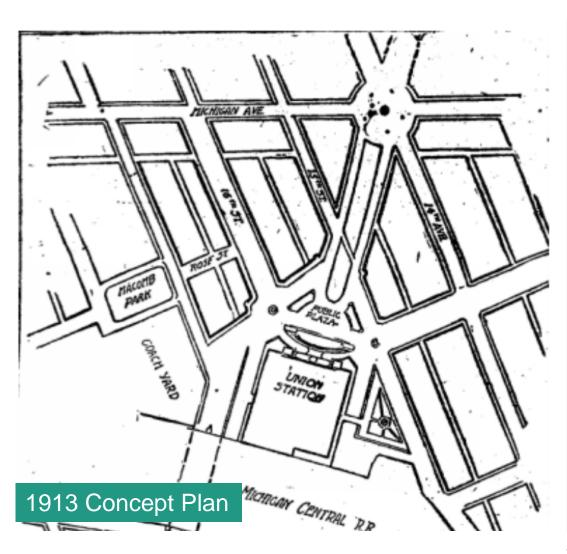






# Continuing the Vision

## Park History and Legacy



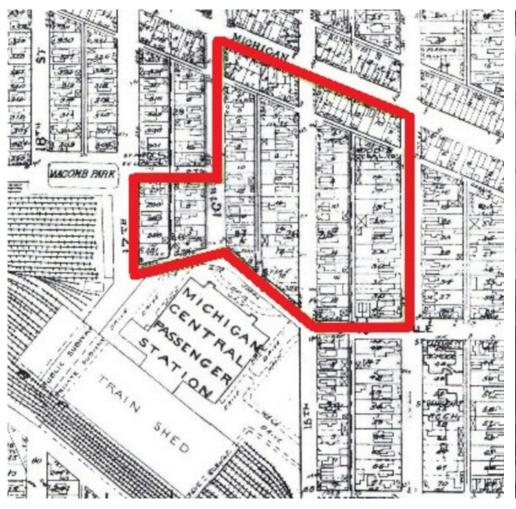


## Park History and Legacy





## Park History and Legacy







#### **Greater Corktown Framework Plan**



## 2.5 Year Effort



**35** Conversations about Roosevelt Park



#### **Plan Goals and Objectives**

"Create a diverse, multipurpose, park that can bring together various groups of the community, and be used as a neighborhood park and a destination"

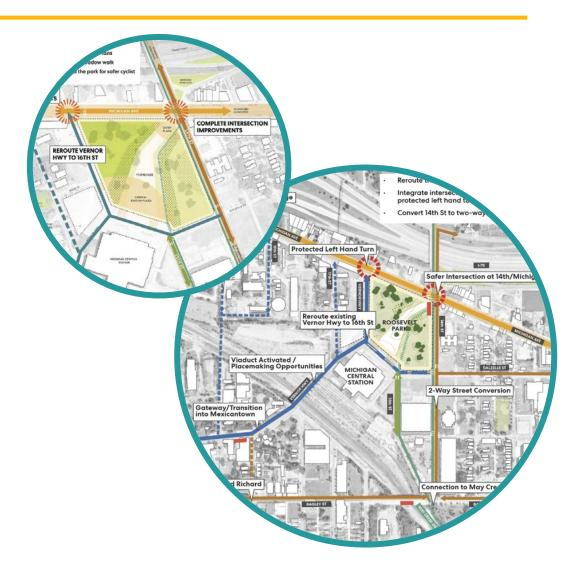




#### Greater Corktown Framework Plan

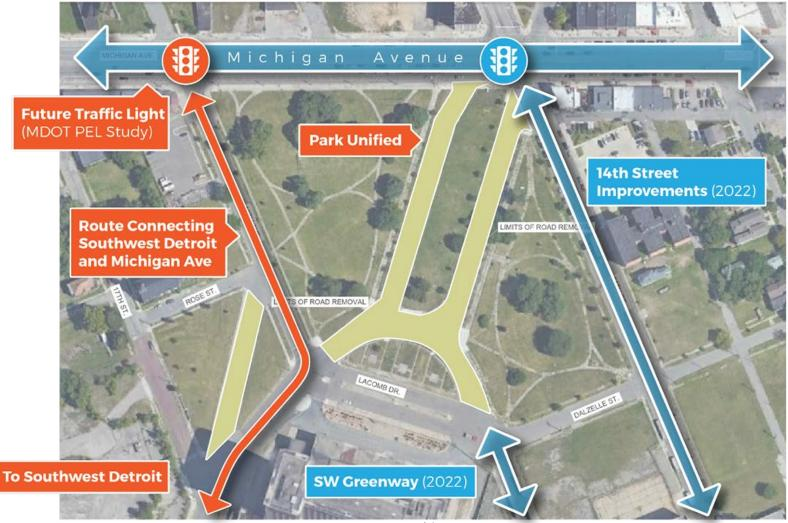
#### **Goals for Roosevelt Park**

- Unify Roosevelt Park
- Park that Welcomes and Serves Everybody
- Vision as a Central Meeting Point
- Sensitivity and Connection to Surrounding
  Communities of Corktown, Southwest Detroit and Southwest Greenway
- Create an Inviting, Active and Multipurpose
  Park for Existing and Future Residents
- Respect the Historic Michigan Central Station, and Civic Life along Michigan Ave.





## Vernor Realignment





# **Community Engagement**

#### Unified Roosevelt Park Community Festival | August 2021





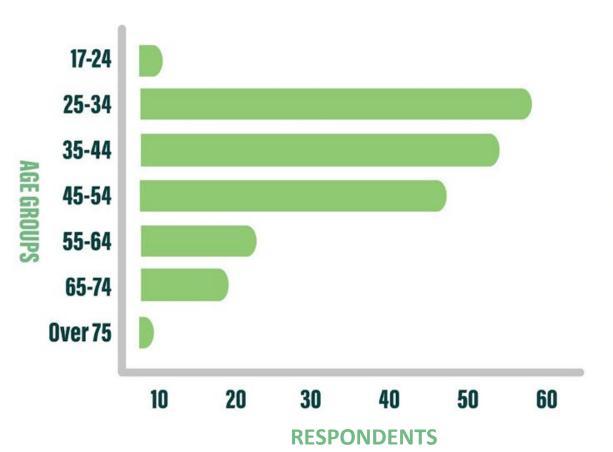




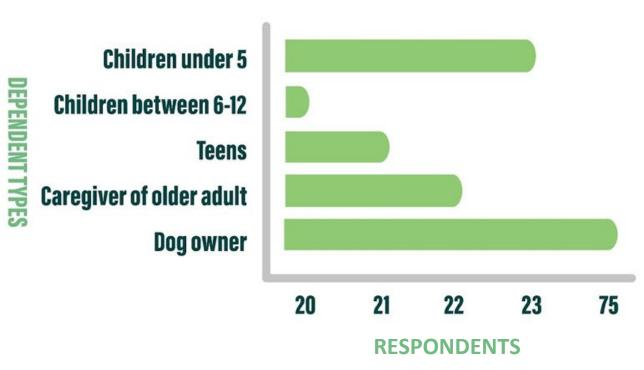


## Unified Roosevelt Park Community Feedback | August 2021

## **Surveyor Age Groups**

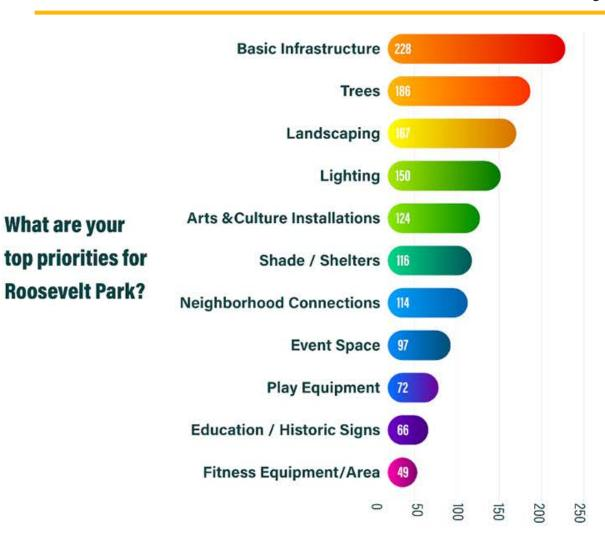


## **Parent/Caregiver/Dog Owner**





## Unified Roosevelt Park Community Feedback | August 2021







What are your

## Community Poll | November 2021

#### On a Scale of 1 to 5...





## Community Feedback- Breakout Room Discussion | November 2021

#### **Breakout Room Questions:**

- What do you like most?
  What do you like least?
- How do you see yourself using these spaces?
- How do you feel about the look of the park?
- What do you imagine are the activities, events and elements that fill the park?

- Excited to see action!
- Prioritize the community; Find balance between celebrating Michigan Central Station and creating community-centric spaces
- Create spaces for socializing, relaxing, strolling, picnicking and enjoying nature. Spaces which are family-friendly
- Can space host large events like the Irish/Mexican Festival?
- Ensure park feels active and programmed, but don't over-program
- Strengthen connections to surrounding neighborhoods





## Roosevelt Park Concept Design

#### Goals and Objectives



Outcome from the Corktown Neighborhood Framework Plan



Prioritize Surrounding Communities



**Unify Roosevelt Park** 



Respect Park's History and Legacy

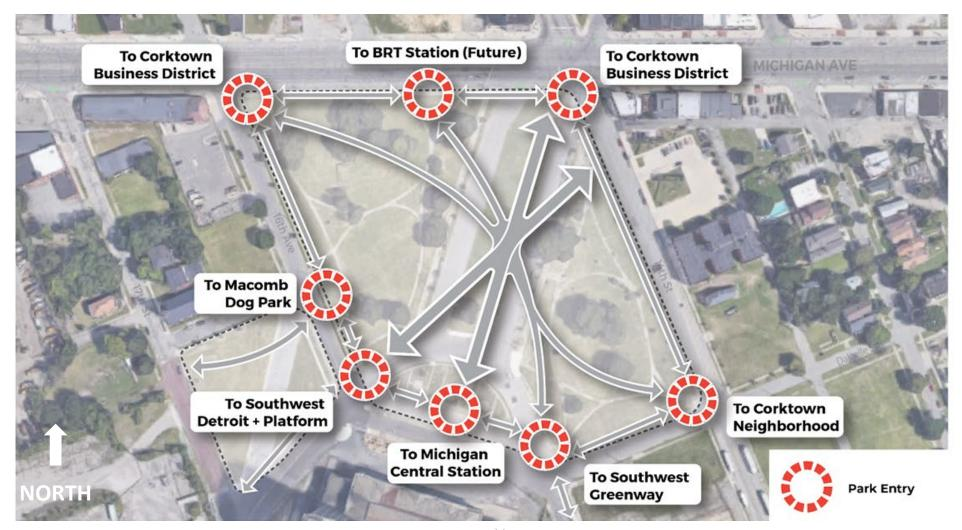


**Create Iconic Park for the Present and Future** 



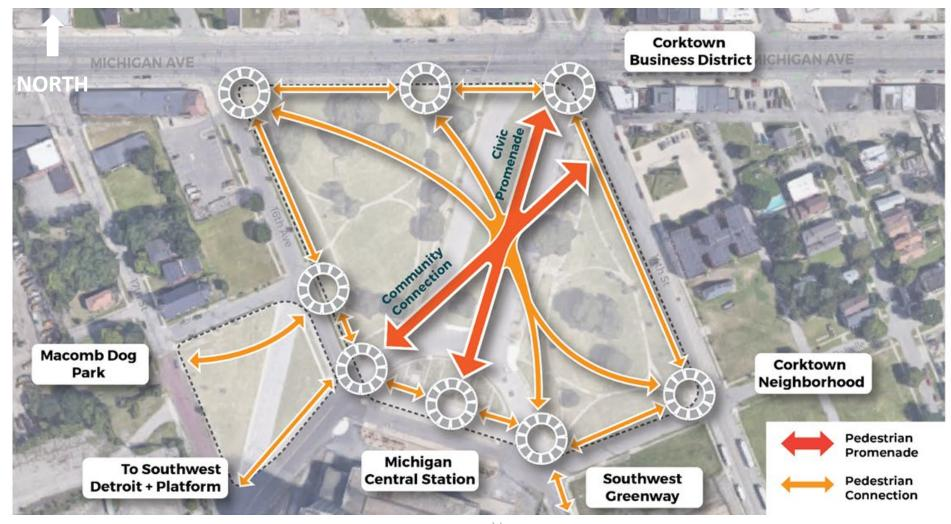


## Concept Development Park Entries



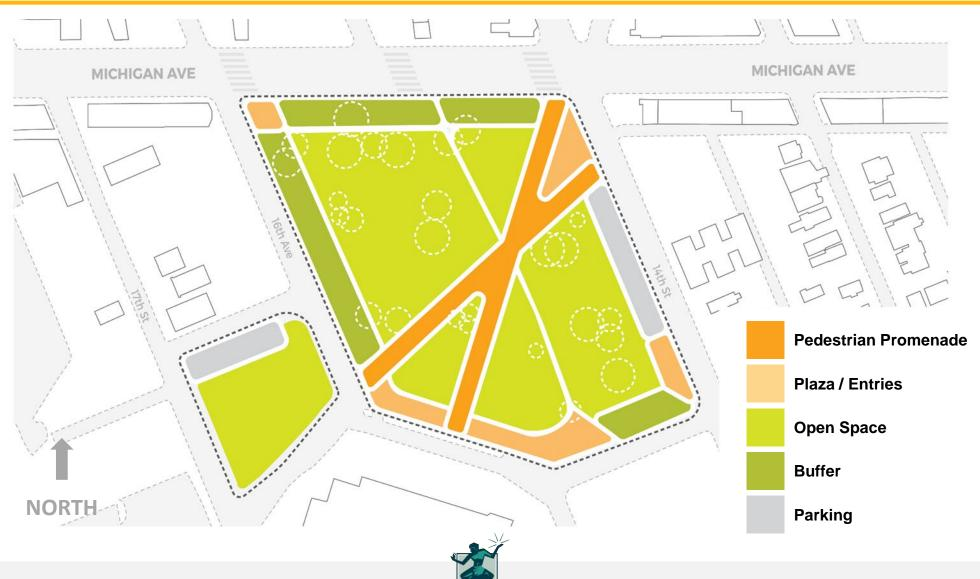


## Concept Development Walking Routes

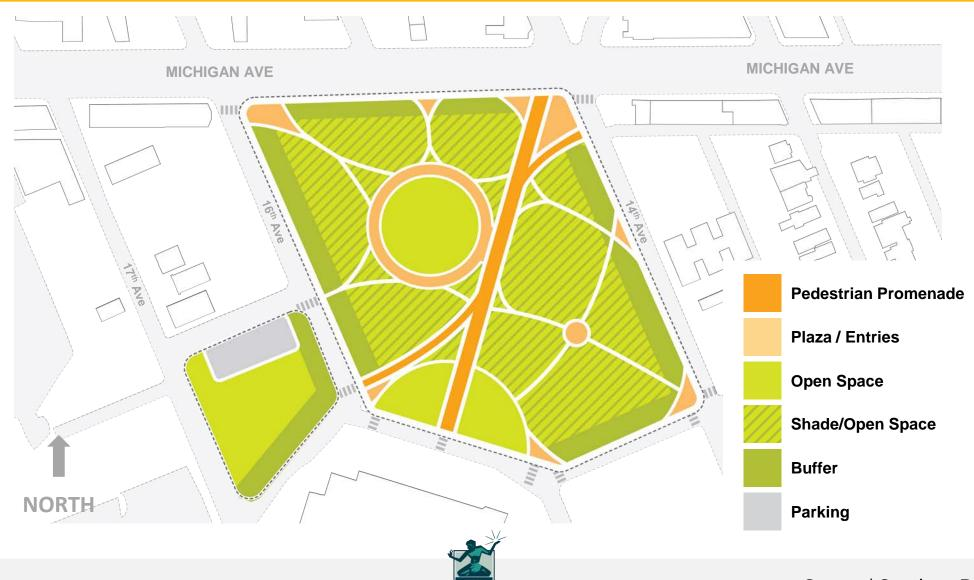




## Concept Development Concept Diagram



## **Updated Concept Diagram**

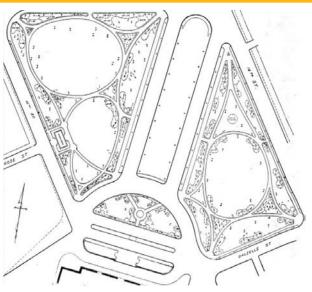





## Historical Park Design



- Respect City Beautiful design motifs
- Strong geometry and forms balanced by organic curves and landscaping
- Focused views to Michigan Central Station
- Gardens, Walks and Open Space



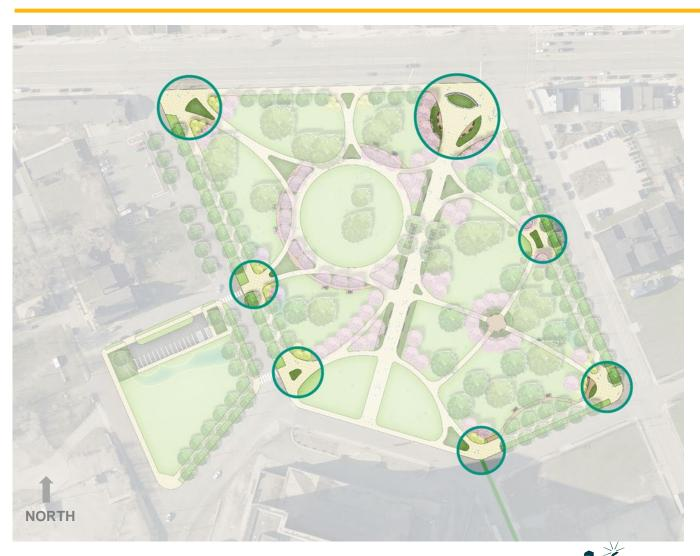








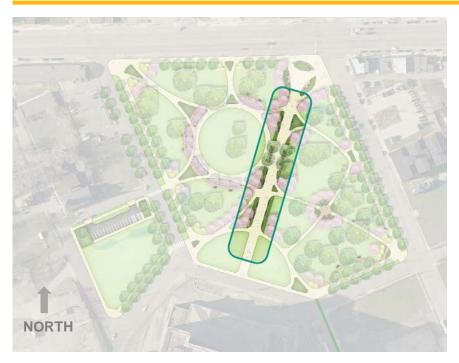
#### **Entries**



- **Create Welcoming and Engaging Entrances**
- Create Flexible Space for Individuals and Small Groups to Gather
- Entry Features
  - Recognizable and Similar All the Way Around Park
  - Include Landscape Garden Beds
  - Flowering Trees
  - Seating
  - Bottle Fillers (Strategically Located)
  - Expanded Bike Facilities (Located as Needed)



#### Promenade



- Continue Historic Park Character
- Connect Southwest Detroit and Corktown Neighborhoods
- Focus Views to Michigan Central Station and Southwest Detroit



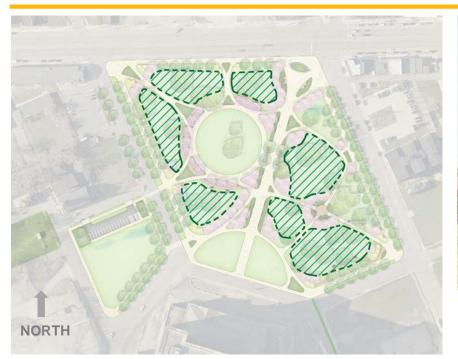








#### **Open Spaces**



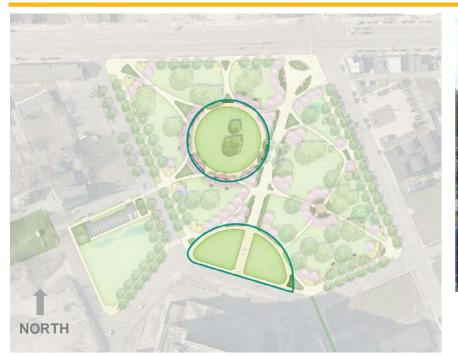


- Flexible Large Open Areas for Picnics, Play Elements, Games, and Shaded Tree Areas
- Comfortable Open Space Buffered from Noise and Street Traffic
- **View –** Instagram Moments Inside the Park
- Program Self Program Play "Choose Your Own Park Adventure" + Park Programming with Community Partners





#### **Event Lawns**







- Flexible Large Lawn Spaces for Community and City Events, or Other Large Gatherings
- Views Prominent Sight Lines of Michigan Central Station and the Detroit Skyline










#### **Buffers and Landscaping**



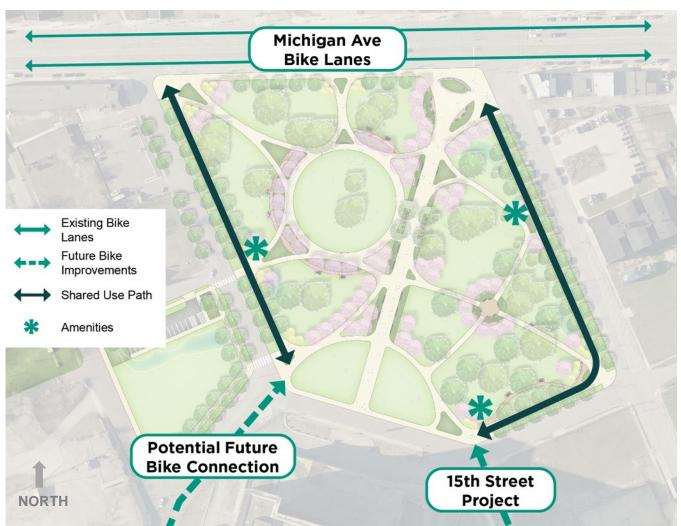
- Buffer from Michigan Ave and Freeway Noise
- Create Maintained and Beautiful Park Edge
- Focus Movement Toward Park Entries
- Provide Beautiful Views Inside and Outside the Park







#### **Bike Routes**

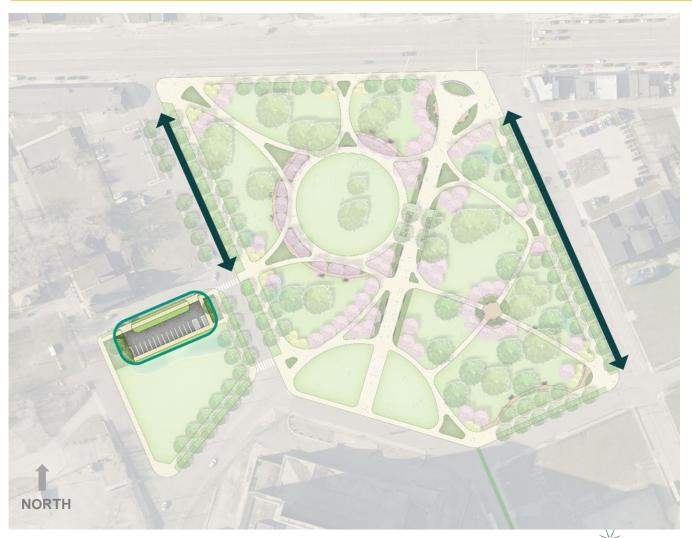




 Provide a connection between Southwest Greenway and Michigan Avenue Bike Lanes



#### **Parking**



### **On-Street Parking Maintained**

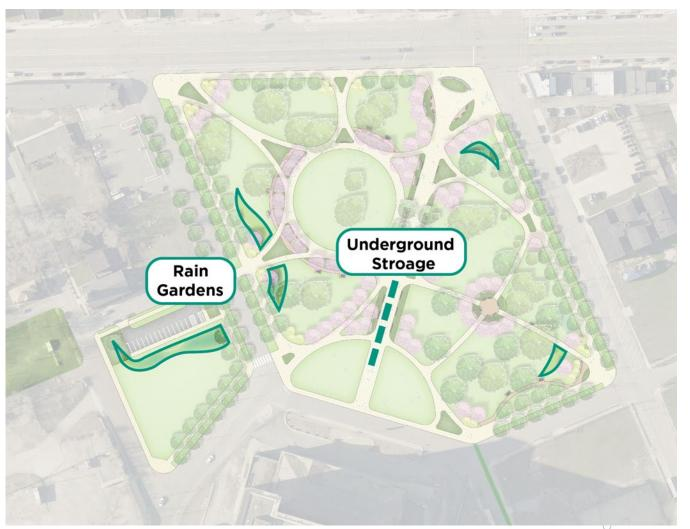
Designate Accessible On-Street Parking Spaces on 16<sup>th</sup> and 14<sup>th</sup>

Park Design can Accommodate Future Buffered Parking if Roadways Change

Potential Future Off-Street Parking on Rose Street

Additional Parking Structures in Area to Provide Parking for Larger Events

#### Stormwater Infrastructure



Beautifies the Site as a Unique Park Element

**Provides Water Quality Improvements** 

Eases the Burden on Sewer Systems and Reduces Flooding

Will Feature Native and Adapted Plantings



#### **Budgeted Investment**

- Phase 1 Investment will set the vision for the park
- \$4 Million investment will provide:
  - Road removal
  - Unify the Park
  - New walks
  - New plantings
  - Lighting







### **Does the First Phase Address Your Needs and Desires?**





Does the First Phase Address Your Needs and Desires?



**Does the Design Fit Roosevelt Park?** 





Does the First Phase Address Your Needs and Desires?



**Does the Design Fit Roosevelt Park?** 



Will you use the park more often with these improvements?





### **Breakout Discussion**































### 5 Minute Break

#### Report out from Breakout Rooms



#### Report out from Breakout Rooms



#### Report out from Breakout Rooms



#### **Final Comments**



# Would you like to share comments or reflections that have not been addressed?





### **Next Steps**

#### **Project Implementation**

Final Design: January 2022

Bidding and Contract Award: February to April 2022

Construction: Summer through Fall 2022

**Construction Kick-off Meeting** Spring 2022



#### Ways to Stay Engaged

Project Website: detroitmi.gov/RooseveltPark

Project Contact: rooseveltpark@detroitmi.gov

