EAST RIVERFRONT


ASSETS STUDY

DRAFT RECOMMENDATIONS: MARINAS

This presentation was delivered virtually via zoom. Please see meeting recording for additional details and community conversation

Part of the
PARKS & REC
STRATEGIC PLAN

DETROIT



Welcome! Quick Mentimeter Warm Up

www.menti.com

8 8 3 2 8 5 0 6

Grab Your Phone

2 Go to www.menti.com

Enter the code 8832 8506 and hit Submit



Im Or, click the link in the chat

How can I participate?

After each presentation, we will invite questions and comments in this order:

The Chat feature is enabled for you ask questions. The moderator will read these questions out loud for the panel.

- If you would like to ask questions by microphone, you may use the "raise hand" **button** at the bottom of your screen. The moderator will unmute you when ready.
- For voice call-ins, press *9 to raise your hand. The moderator will announce the last 4 digits of your phone number and unmute you when ready.
- Please use the Chat feature for technical assistance.

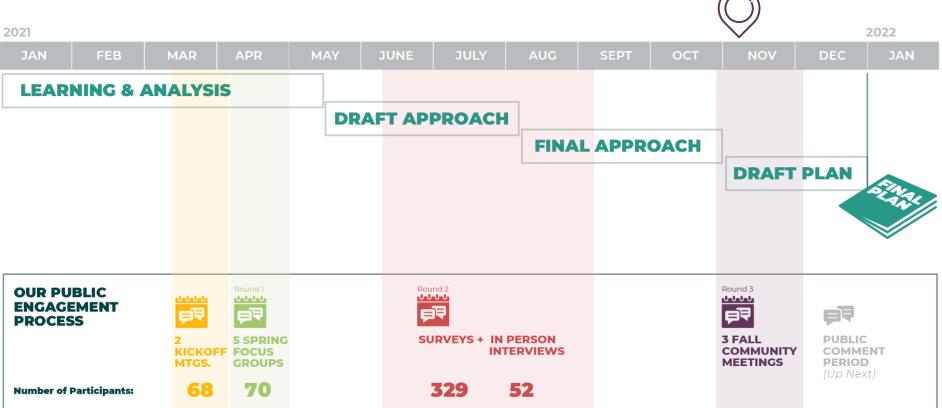


Note: We will be recording this meeting to share online with any interested stakeholders who were not able to attend.

What is the purpose of the study?

- To create **vibrant, sustainable destinations** by understanding and unlocking the potential of underused parklands/sites along the riverfront
- To build upon past riverfront studies
- To develop a holistic, connective vision and an actionable **strategic plan** for Detroit's riverfront.
- To learn how you use and enjoy your favorite spaces along the riverfront now and how you wish to do so in the future.
 - This is a study, it is not a detailed design for each asset.

Our Process



we are here



Riverfront Park Typology

Protect the Detroit River

- Work to protect the river shoreline
- o Identify areas suitable for habitat restoration
- Introduce resilient infrastructure

Ensure public access to be enjoyed by all

- o Balance of amenities between passive and active water oriented activities
- Increase opportunities for everyone to enjoy the river

Improve maintenance and operations

- o Increase trash pick-up during peak seasons
- Improve visitor experience through Park Ambassadors Program* (*new pilot program)







Draft Recommendations



ERMA HENDERSON MARINA OVERVIEW

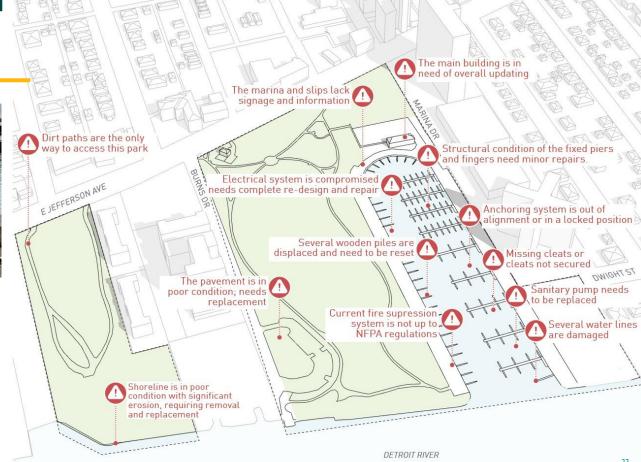
- 36-acre property and a small park to the east
- Approximately 247 boat slips
- Basketball courts
- Pavilions
- Recent improvements include:
 - Extensive horticultural gardens
 - Comfort station renovations
 - Playground and basketball courts
 - Seawall and docks



PROJECT TEAM FINDINGS

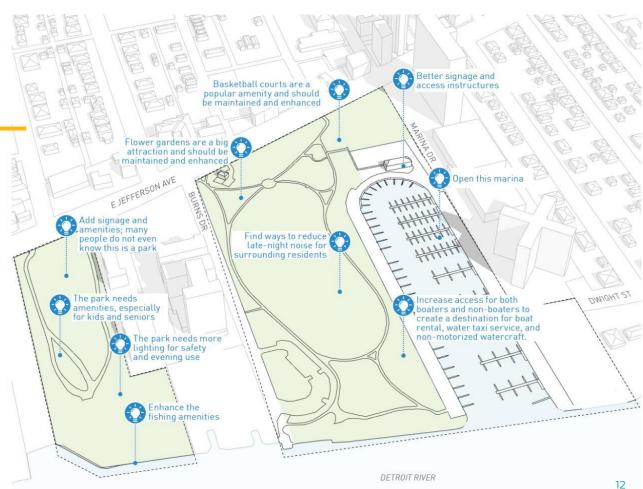


UNEVEN AND BROKEN PAVEMENT AT HENDERSON MARINA



PUBLIC INPUT: WHAT WE HEARD FROM YOU

- What do you love about this place?
 - · The location of the marina
- (v) What could be better?
 - There is **confusion as to why the marina is closed** and when/if it will reopen.
 - Generally, the facility is outdated and in need of an upgrade and additional landscaping treatments.
 - Respondents cited management challenges at the facility.
 - The marina can feel exclusive, not like a public asset.
 - For those who do not keep boats here, respondents would like to see a kayak launch, more exterior landscaping and buffering from the surrounding community, and a destination restaurant.



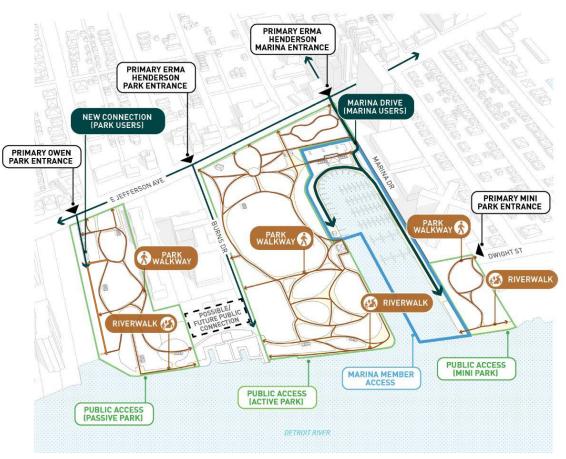
CIRCULATION + ACCESS



RIVERWALK



WALKING PATHS WITHIN PARK SPACES



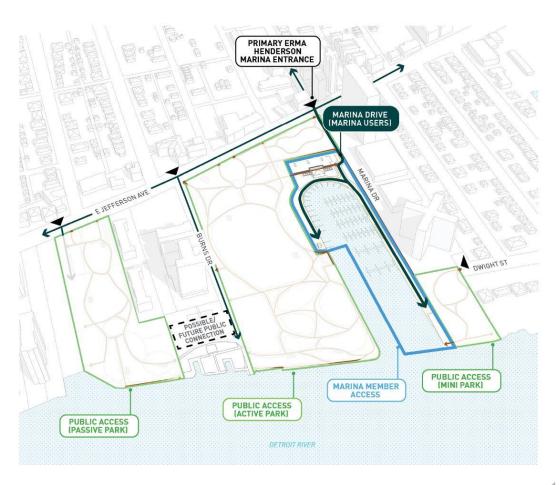
CIRCULATION + ACCESS



RIVERWALK



WALKING PATHS WITHIN PARK SPACES



PASSIVE LANDSCAPE



WALKING PATHS & SEATING IN PARK SPACES



FLEXIBLE LAWN SPACE



PASSIVE LANDSCAPE



WALKING PATHS & SEATING IN PARK SPACES



FLEXIBLE LAWN SPACE



ACTIVE LANDSCAPE



CHILDREN'S PLAYSCAPES



SPORTS COURTS



WATER ACTIVITY



KAYAK LAUNCH



INTERACTIVE FOUNTAIN / WATER FEATURE



BUILDINGS + STRUCTURES



WATERFRONT PAVILION



SHELTER PAVILIONS WITHIN PARK SPACES



BUILDINGS + STRUCTURES



WATERFRONT PAVILION



SHELTER PAVILIONS WITHIN PARK SPACES



ERMA HENDERSON MARINA PARKING



SHADE TREES WITHIN PARKING LOTS



RAIN GARDEN INTEGRATED WITHIN PARKING LOT



WATER ACTIVITY



SHADE TREES WITHIN PARKING LOTS



RAIN GARDEN INTEGRATED WITHIN PARKING LOT



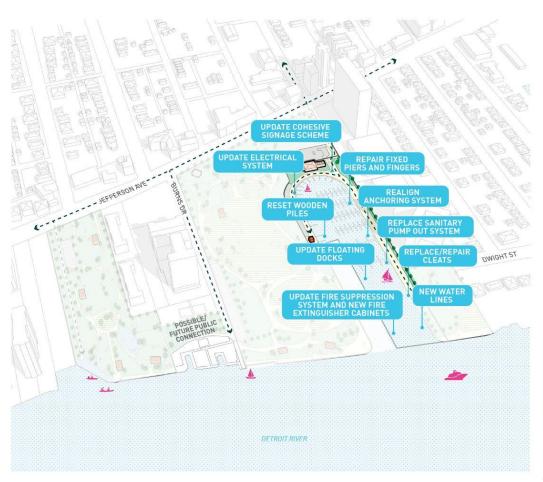
MARINA RECOMMENDATIONS



SEVERAL PILES WERE DISPLACED DUE TO ICE SHIFTING



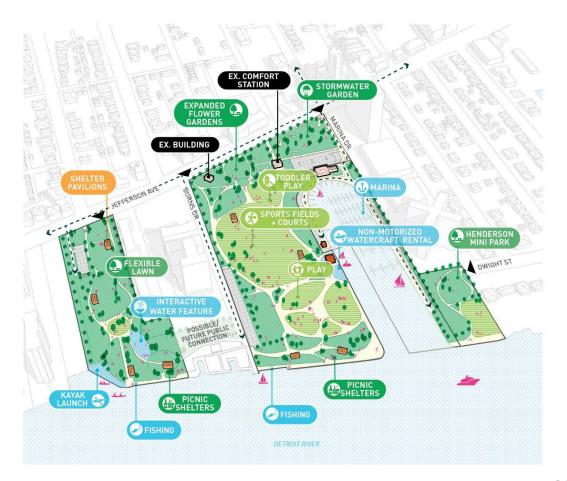
SEVERAL SPUDS AND ANCHOR POINTS WERE OUT OF ALIGNMENT OR IN A LOCKED POSITION



ERMA HENDERSON MARINA VISION

- Increase access to and around the marina
- Improve the perimeter of the marina by reorganizing parking and adding landscaped areas
- Add and improve signage and wayfinding

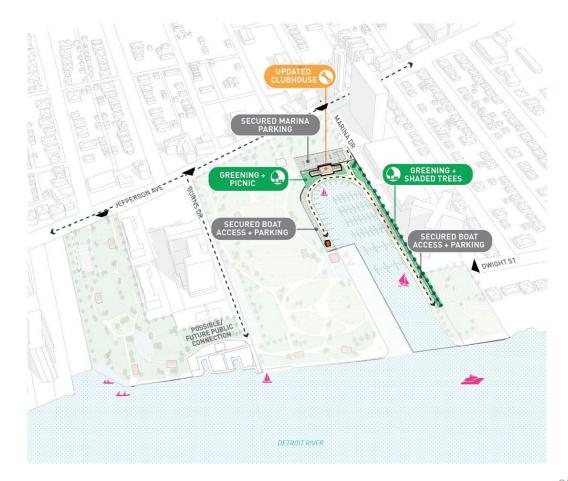




ERMA HENDERSON MARINA VISION

- Increase access to and around the marina
- Improve the perimeter of the marina by reorganizing parking and adding landscaped areas
- Add and improve signage and wayfinding





DRAFT RECOMMENDATIONS

PROGRAM ZONES

PASSIVE LANDSCAPE

ACTIVE LANDSCAPE

WATER-BASED ACTIVITIES

EXISTING BUILDINGS

NEW PAVILIONS/SHELTERS

NEW COMFORT STATIONS/AMENITY BUILDINGS

PARKING

CIRCULATION

- VEHICULAR/MULTI-MODAL STREET

PEDESTRIAN PATH

▲ MAIN ENTRANCES



ACCESS ZONES





Starting with critical improvements!

The City of Detroit was awarded a matching grant from the State of Michigan Waterways Program. The grant will allow the City to:

- Repair failing portion of marina seawall.
- Contract engineering services to design new electrical, plumbing systems and fire suppression systems.

Erma Henderson will remain closed until critical repairs are made. We are committed to updating you on the progress of these improvements.




Are we missing anything on Erma Henderson Marina?

Click the link in the chat, or go to Menti.com on your phone and use the code 6265 0546

You can also raise your hand to provide your feedback (or if you are on your phone, press *9 to provide comment)

RESULTS



Prioritize these ideas for the Erma Henderson Marina.

Click the link in the chat, or go to Menti.com on your phone and use the code 1484 5488

RESULTS

RIVERSIDE MARINA OVERVIEW

- Combined the area makes up approx. 60 acres.
- 389 Docks
- It's strategically located in the Detroit River close to Lake St. Clair.
- Potential to supply boating amenities that are in high demand



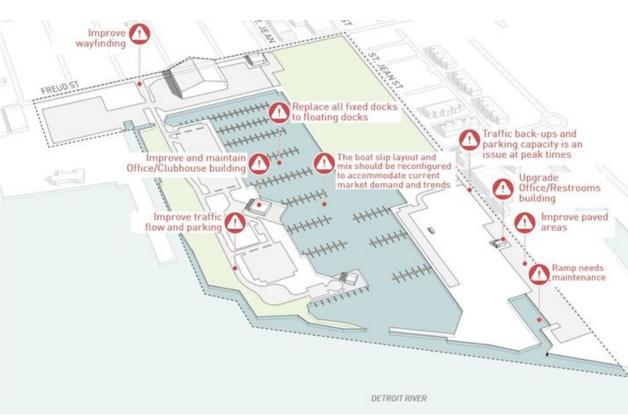
RIVERSIDE MARINA + ST. JEAN BOAT **LAUNCH**

PROJECT TEAM FINDINGS



FIBERGLASS FINGER PIER DETACHED AND BEYOND REPAIR



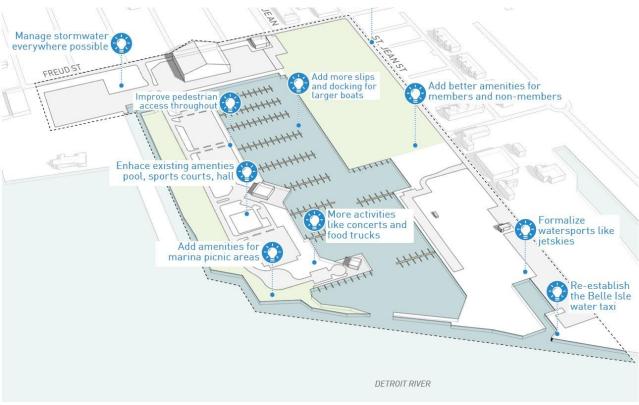


CONCRETE PAD WITH LARGE POTHOLES AT THE BOAT LAUNCH

RIVERSIDE MARINA + ST. JEAN BOAT LAUNCH

PUBLIC INPUT: WHAT WE HEARD FROM YOU

- What do you love about this place?
 - · The location of the marina
 - · It has a gas dock
- What could be better?
 - · The marina is in **poor condition.**
 - · The facility is **not ADA compliant.**
 - · There are **management** challenges at the facility.
 - · A desire for more destination amenities, including additional food offerings (food trucks and restaurants).



RIVERSIDE MARINA + ST. JEAN BOAT LAUNCH

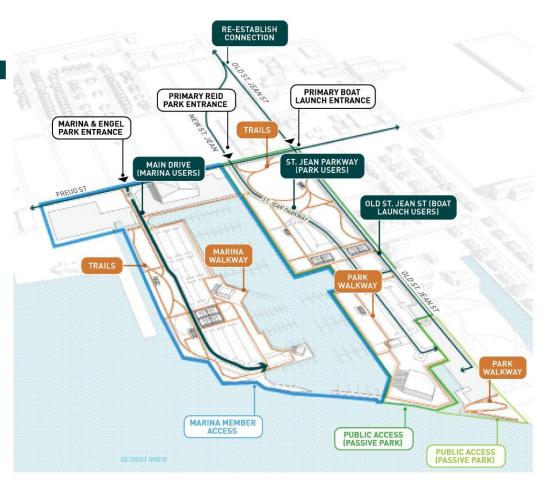
CIRCULATION + ACCESS



POTENTIAL FOR ST. JEAN PARKWAY



WALKING PATHS WITHIN PARK SPACES



RIVERSIDE MARINA + ST. JEAN BOAT LAUNCH

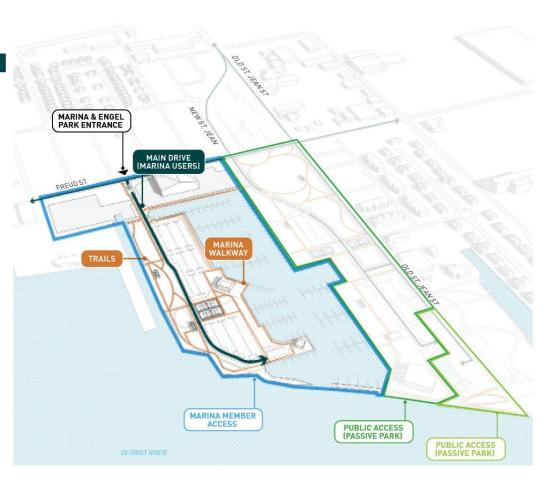
CIRCULATION + ACCESS



POTENTIAL FOR ST. JEAN PARKWAY



WALKING PATHS WITHIN PARK SPACES



RIVERSIDE MARINA + ST. JEAN BOAT LAUNCH

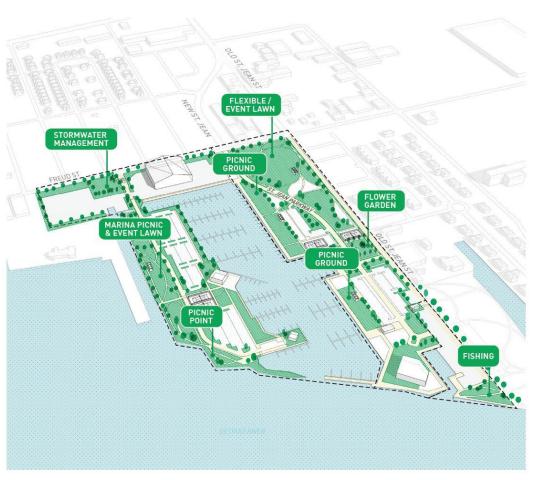
PASSIVE LANDSCAPE



FLEXIBLE LAWN SPACE, WALKING PATHS, & SEATING



FLOWER GARDEN



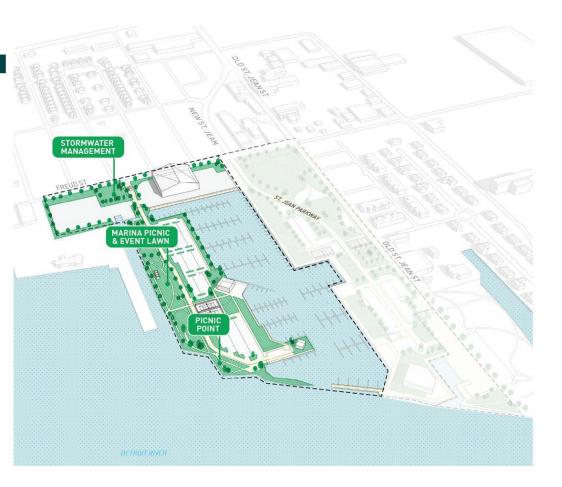
RIVERSIDE MARINA + ST. JEAN BOAT LAUNCH

PASSIVE LANDSCAPE





FLOWER GARDEN



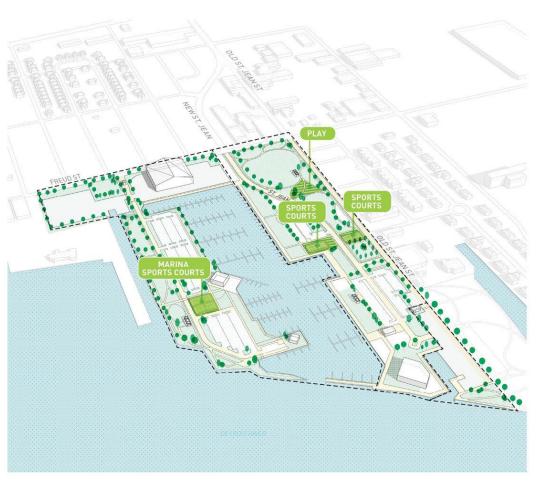
ACTIVE LANDSCAPE



CHILDREN'S PLAYSCAPES



FISHING PIER



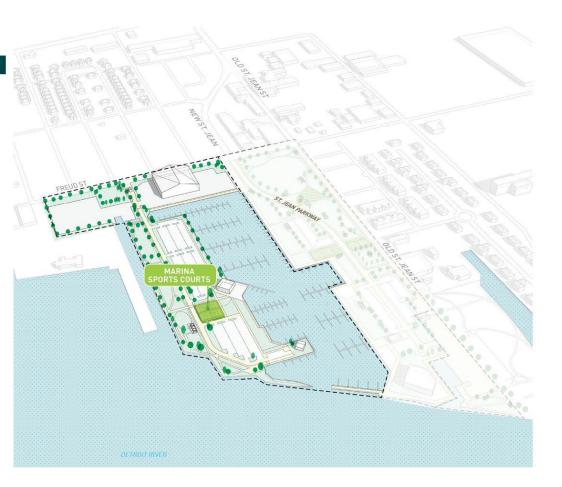
ACTIVE LANDSCAPE



CHILDREN'S PLAYSCAPES



FISHING PIER



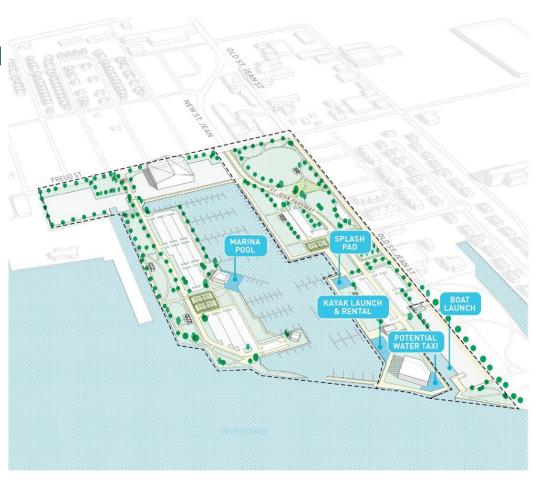
WATER ACTIVITY



NON-MOTORIZED WATERCRAFT RENTAL



MARINA POOL



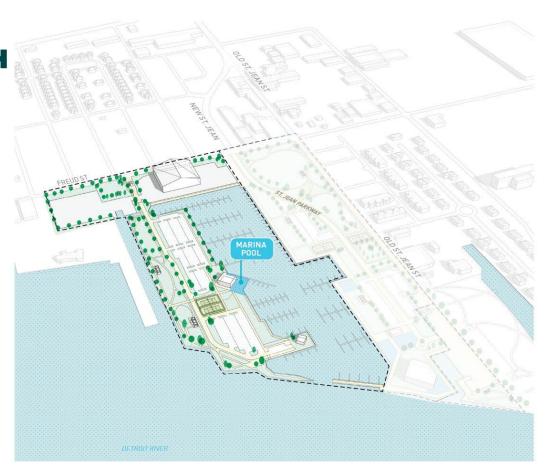
WATER ACTIVITY



NON-MOTORIZED WATERCRAFT RENTAL



MARINA POOL



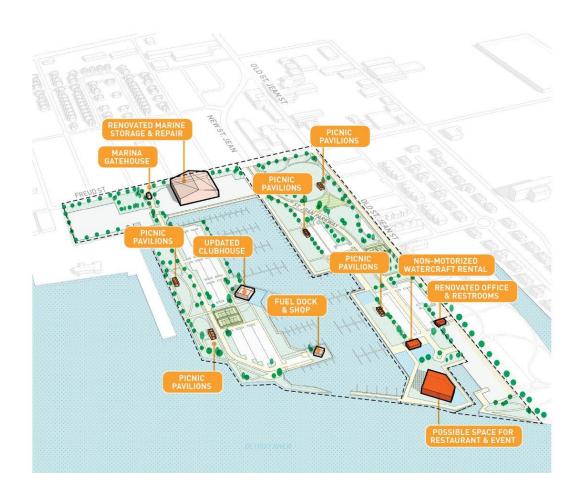
BUILDINGS & STRUCTURES



PICNIC SHELTERS NEAR THE MARINA & WATERFRONT



WATERFRONT RESTAURANT & EVENT SPACE



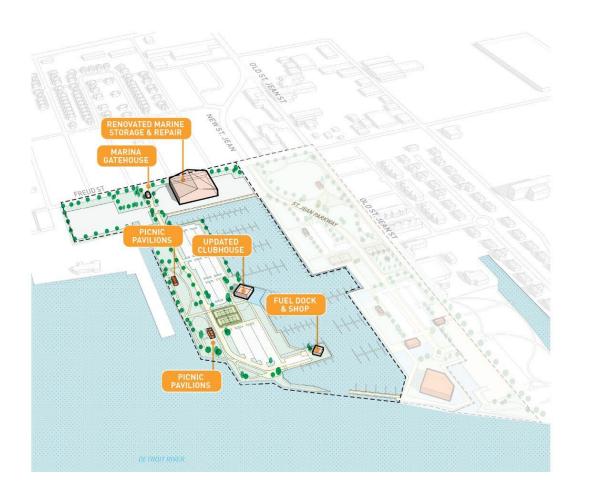
BUILDINGS & STRUCTURES



PICNIC SHELTERS NEAR THE MARINA & WATERFRONT



WATERFRONT RESTAURANT & EVENT SPACE



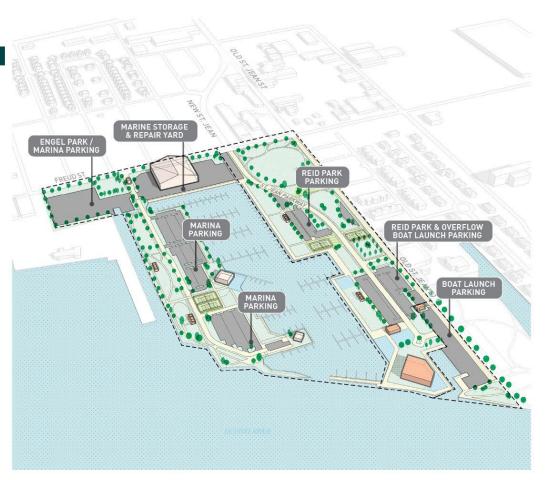
PARKING



SHADE TREES WITHIN PARKING LOTS



RAIN GARDEN INTEGRATED WITHIN PARKING LOT



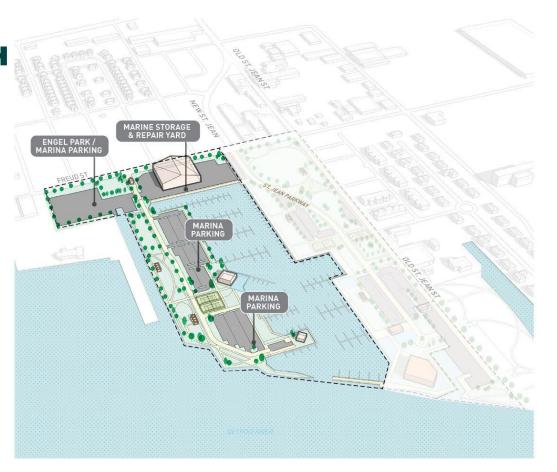
PARKING



SHADE TREES WITHIN PARKING LOTS



RAIN GARDEN INTEGRATED WITHIN PARKING LOT

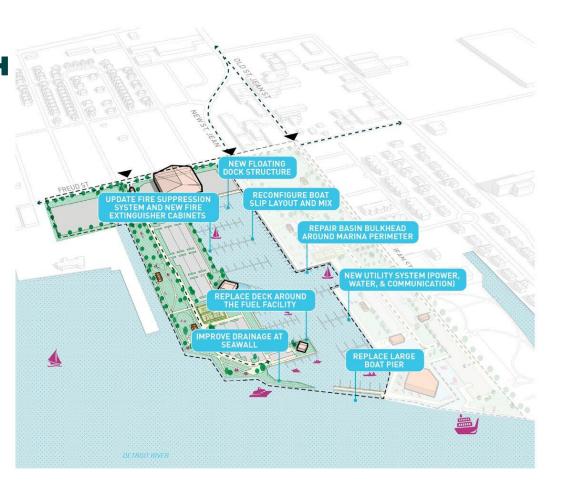


MARINA RECOMMENDATIONS





BROKEN DUCT FOR POWER LINE FEEDS TO POWER



VISION

ALL AREAS

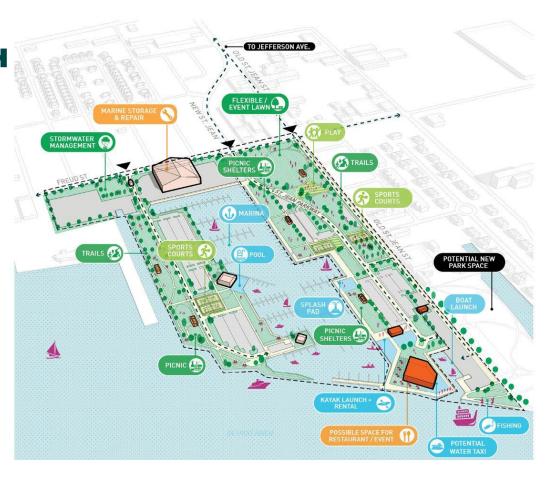
- Improve wayfinding
- Improve pedestrian, including sidewalks, crosswalks, and access to the waterfront
- Create more public amenities for non-marina members
- Incorporate stormwater storage areas
- · Re-establish the Belle Isle water taxi
- Expand and improve flexible green spaces
- Make marina and boat launch an extension of the parks; integrate all assets within the site

RIVERSIDE MARINA

- Maintain and enhance existing amenities at the marina
- Reconfigure the boat slip layout and mix within the marina basin to accommodate current market demand and trends
- · Create more amenities for marina members

ST. JEAN BOAT LAUNCH

· Improve parking area



VISION

ALL AREAS

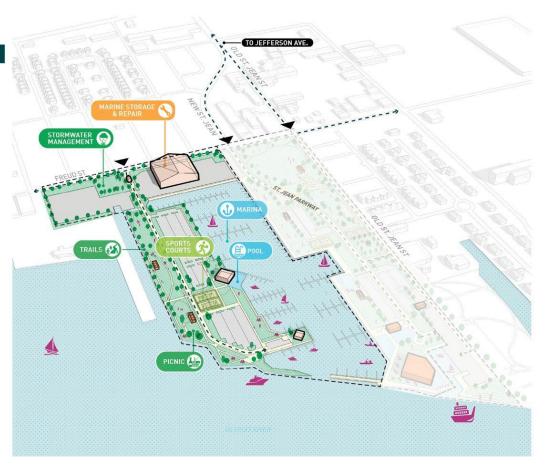
- · Improve wayfinding
- · Improve pedestrian, including sidewalks, crosswalks, and access to the waterfront
- · Create more public amenities for non-marina members
- Incorporate stormwater storage areas
- · Re-establish the Belle Isle water taxi
- Expand and improve flexible green spaces
- · Make marina and boat launch an extension of the parks; integrate all assets within the site

RIVERSIDE MARINA

- · Maintain and enhance existing amenities at the marina
- · Reconfigure the boat slip layout and mix within the marina basin to accommodate current market demand and trends
- · Create more amenities for marina members

ST. JEAN BOAT LAUNCH

Improve parking area



DRAFT RECOMMENDATIONS

PROGRAM ZONES

PASSIVE LANDSCAPE

ACTIVE LANDSCAPE

WATER-BASED ACTIVITIES

EXISTING BUILDINGS

NEW PAVILIONS/SHELTERS

NEW COMFORT STATIONS/AMENITY BUILDINGS

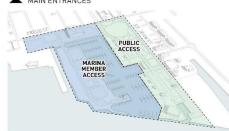
PARKING

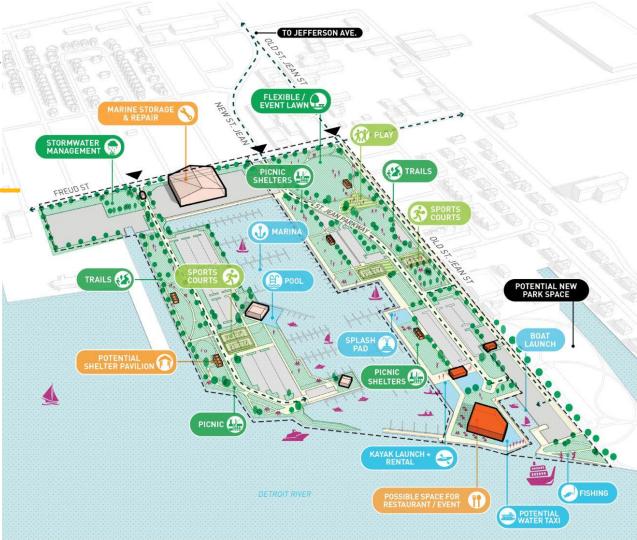
CIRCULATION

- VEHICULAR/MULTI-MODAL STREET

PEDESTRIAN PATH

▲ MAIN ENTRANCES







Are we missing anything on Riverside Marina?

Click the link in the chat, or go to Menti.com on your phone and use the code 8012 9753

You can also raise your hand to provide your feedback (or if you are on your phone, press *9 to provide comment)

RESULTS



Prioritize these ideas for the Riverside Marina

MEMBERS ONLY:

Click the link in the chat, or go to Menti.com on your phone and use the code **2991 0282**

RESULTS

PUBLIC AMENITIES:

Click the link in the chat, or go to Menti.com on your phone and use the code **7656 4307**

RESULTS



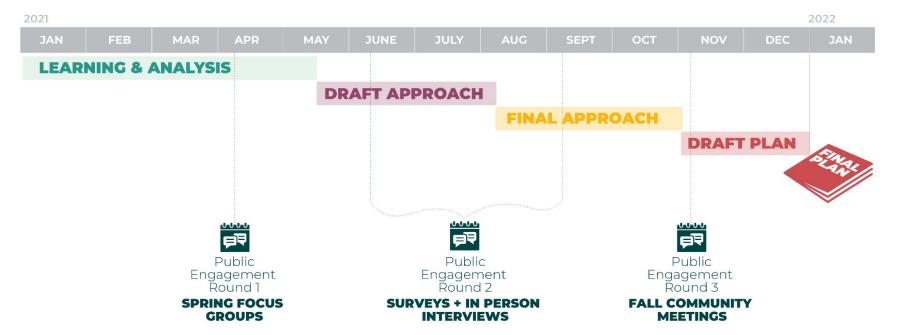
Additional meetings:

Civic Center: Spirit Plaza, The Fist, and Hart Plaza November 16, 6:00 - 7:30 p.m

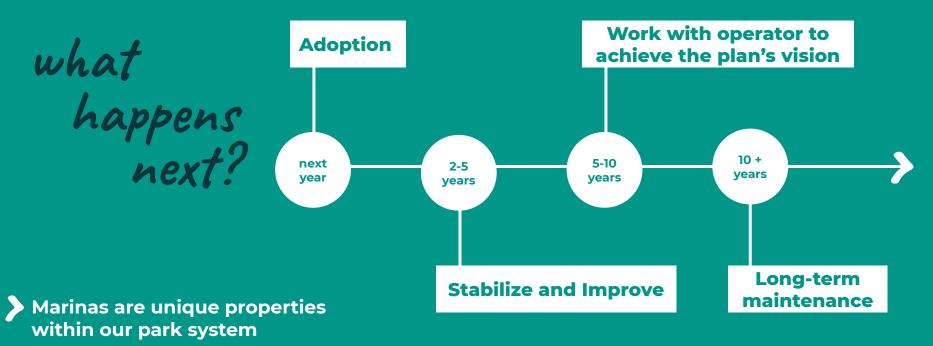
Gold Coast Parks: Erma Henderson + Owen Parks November 17, 6:00 - 7:30 p.m







Once the plan is done,





Want to get involved in early action projects?

Contact Maria to volunteer!

M How to Contact Us

By phone: 313-241-4080 By email: Maria Galarza- galarzam@detroitmi.gov

Where to find more information

www.detroitmi.gov/eras

Thank you!