





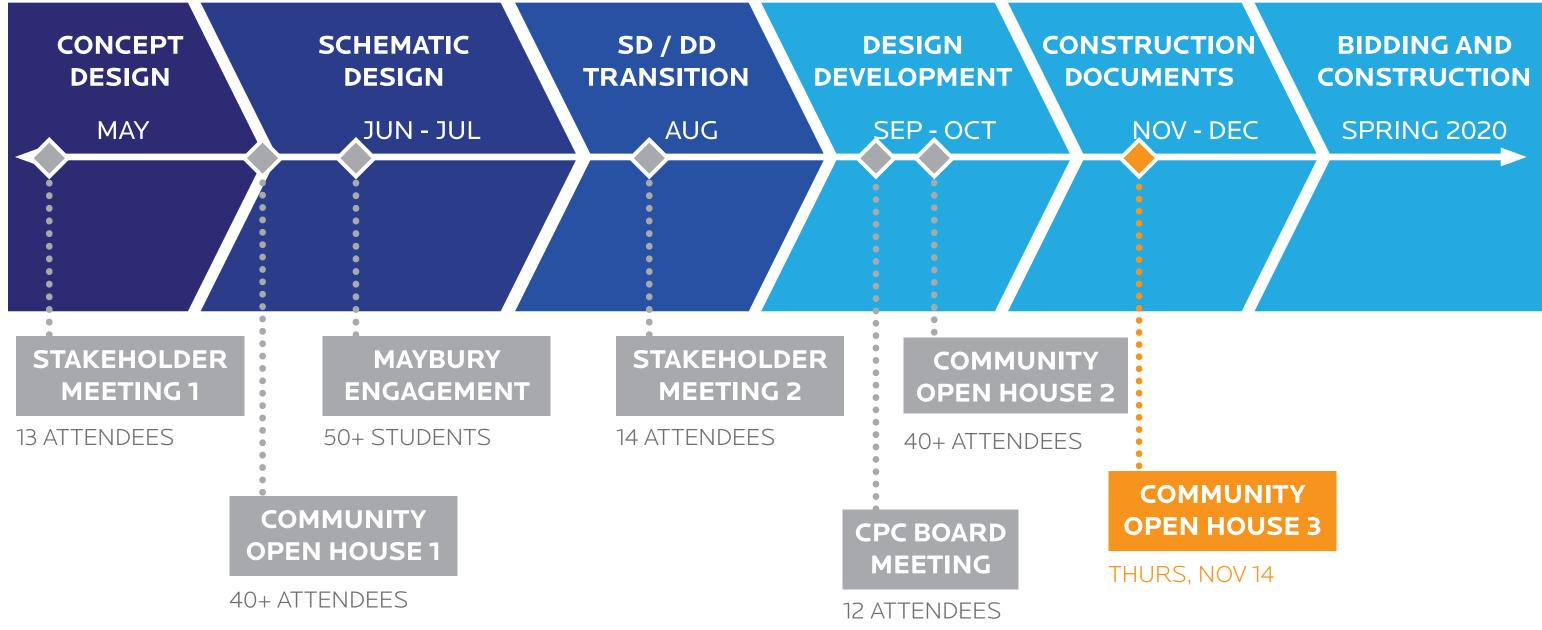


# CITY OF DETROIT **CLARK PARK COMMUNITY OPEN HOUSE 3** 14 NOV 2019



### **DESIGN SCHEDULE**

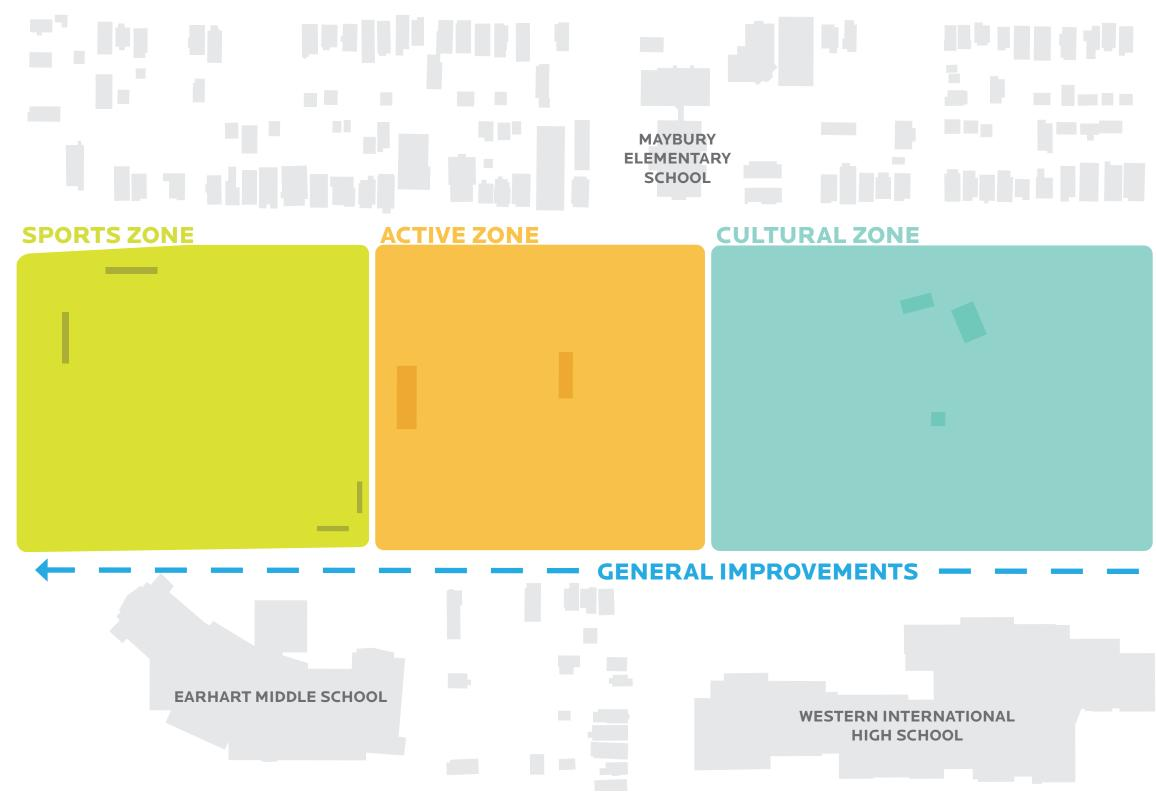
#### **ENGAGEMENT MEETINGS**





NOV 2019

## **DESIGN ZONES**



#### **PASSIVE ZONE**



OHM




#### **CLARK PARK MASTER PLAN**





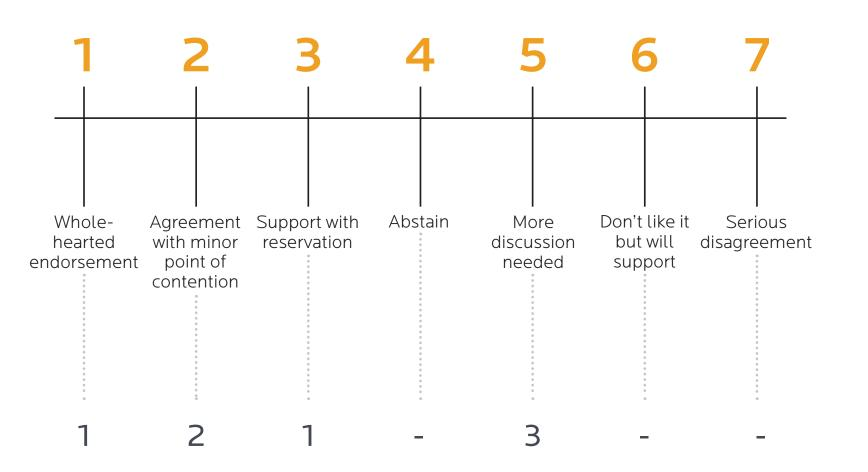
#### **SPORTS ZONE** MASTER PLAN

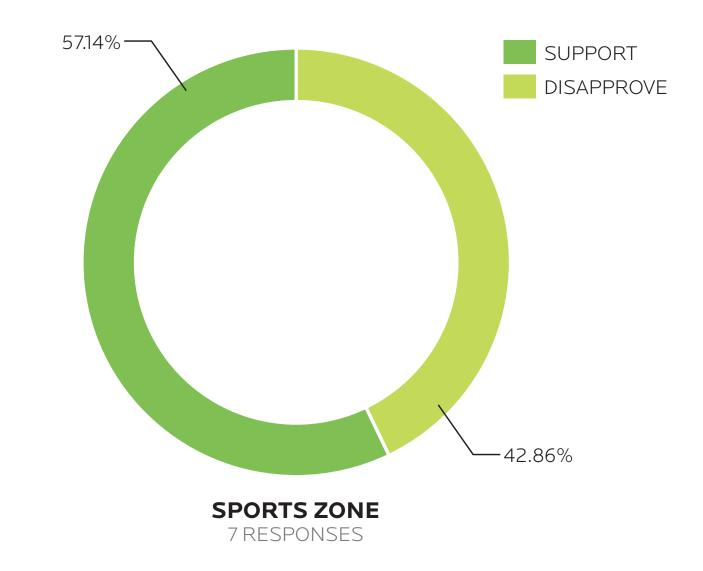






### **SPORTS ZONE** BUY-IN VOTING



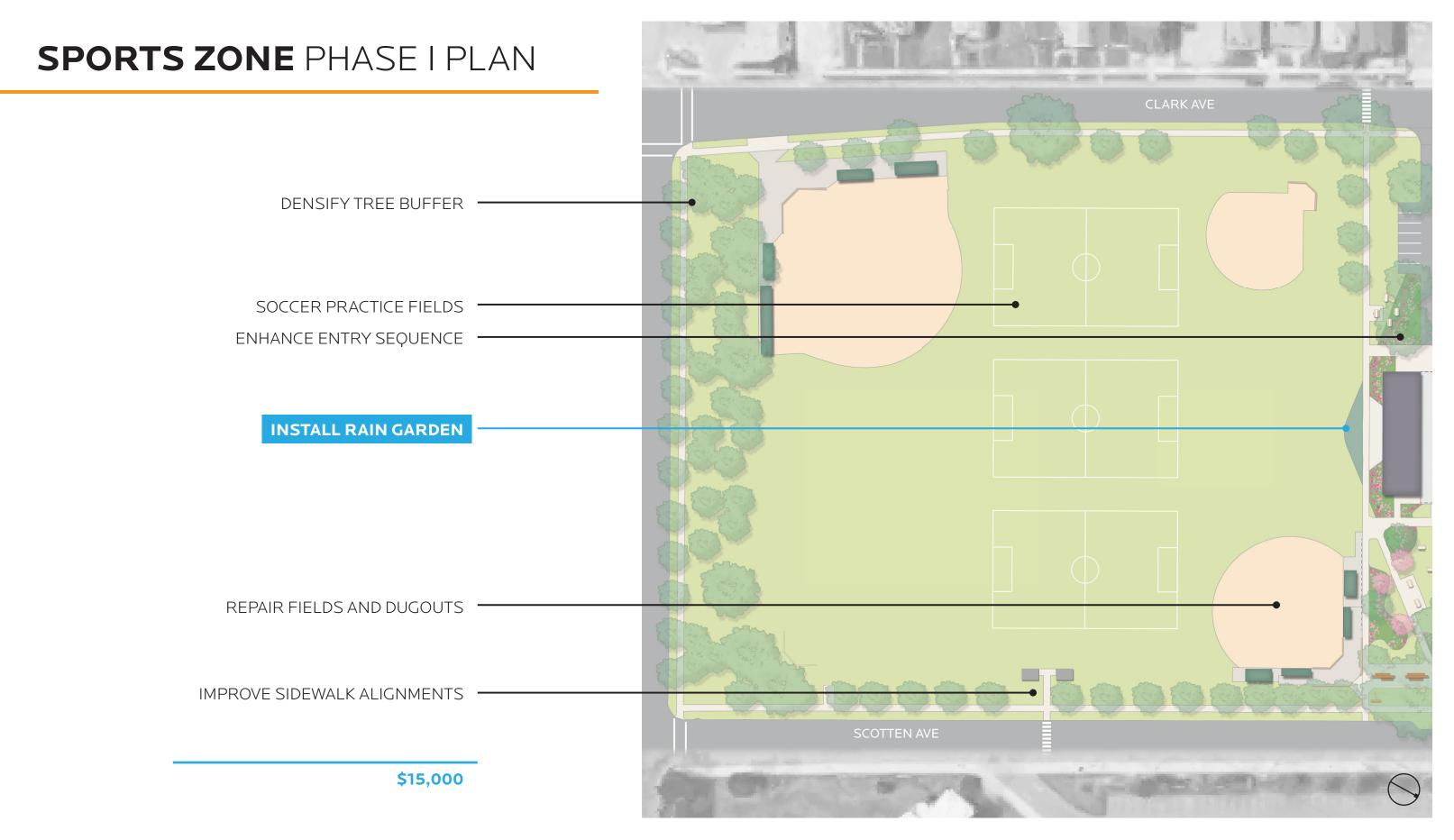


(2) Field lighting would be great for fall / early spring sports

(5) Don't want aggregate in softball fields (want red dirt); field drainage (losing the dirt to the traveling [team] dugout); want moat for fields; better secure Scotten fence; concern about the tree canopy along Fischer; paved area SE of tennis courts

(5) Not sure about "rain garden" in front of Center at drain; sidewalk in front of center needs repitching to stop water collection

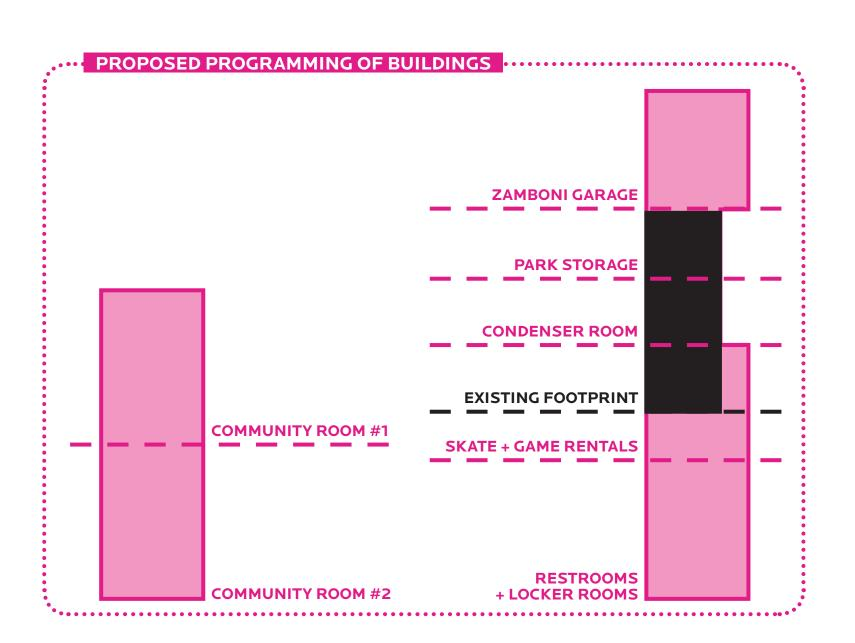


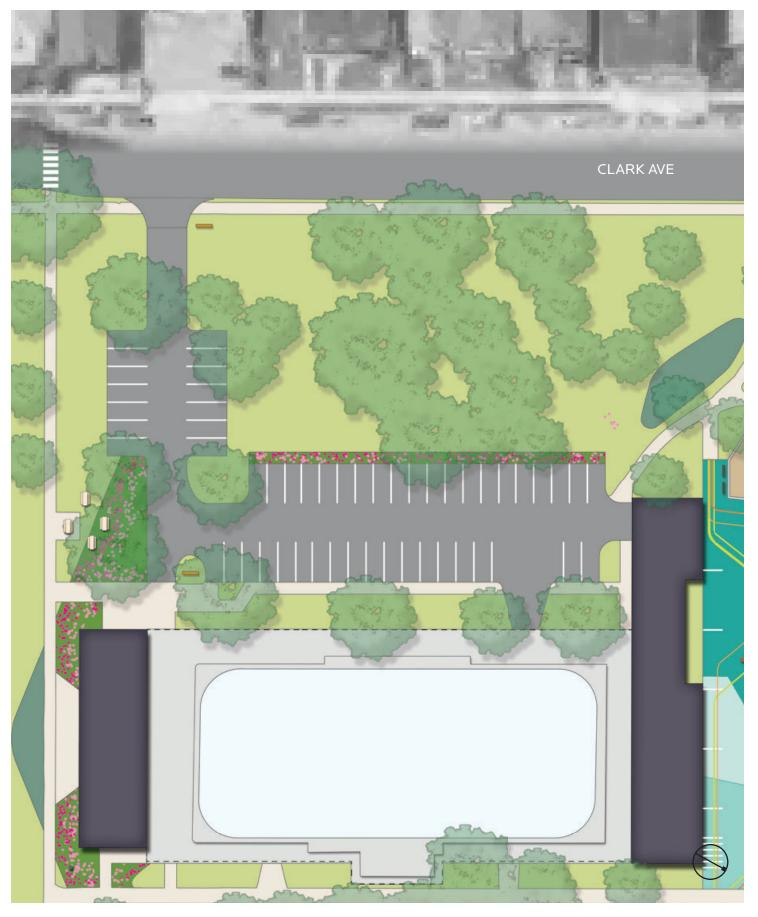




NOV 2019

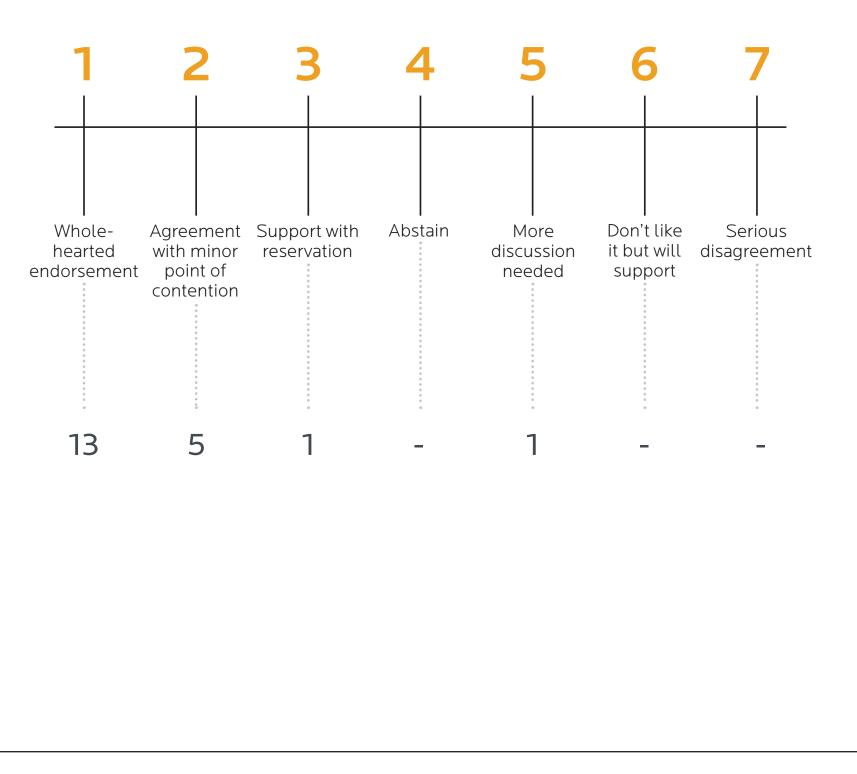
### MAIN ENTRANCE MASTER PLAN

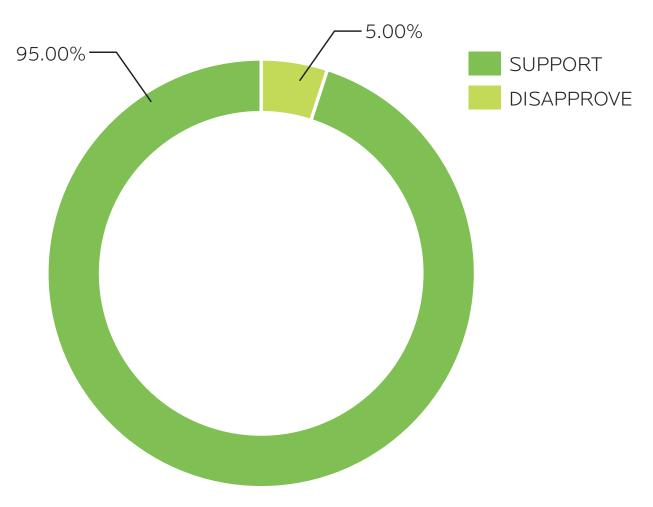






### MAIN ENTRANCE BUY-IN VOTING





- (1) I like the new auxiliary building
- (1) Need a lot more room for meetings, etc.
- (1) Definitely need more room love it!
- this building all year round.
- (2) One way into parking lot, one way out!
- center.
- (2) Would like even bigger
- encroaching into green spaces off of driveway
- (-) Downspouts; snake from drain GSI

#### MAIN ENTRANCE

20 RESPONSES

(1) I highly suggest we move forward with this project due to the fact we utilize

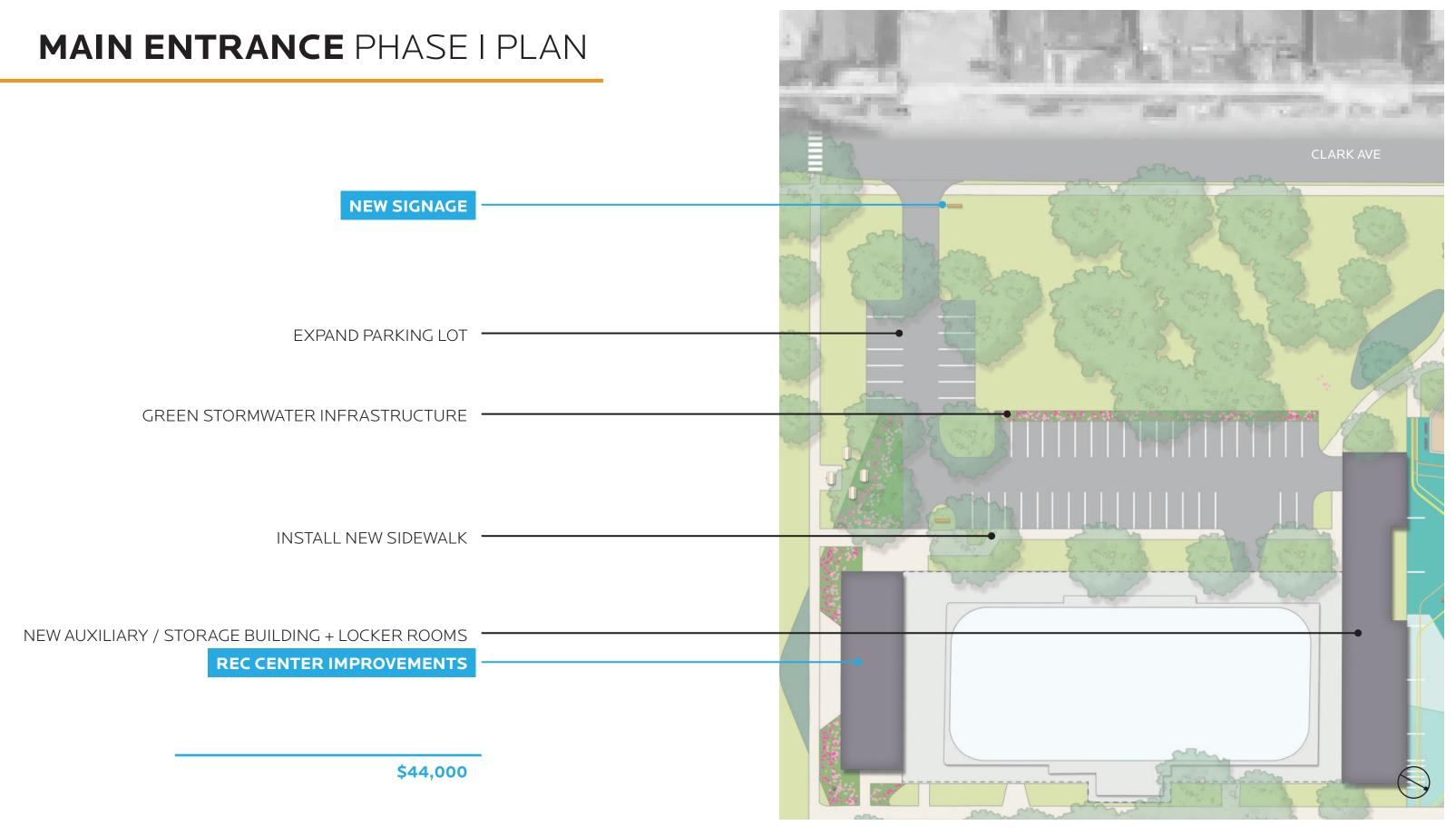
(2) Appreciate widening of the parking lot to allow better ingress / egress. Also, locker room concept should go on north end of rink, not in current CPC

(5) Physical space references needed for CPC Team; no new parking lot





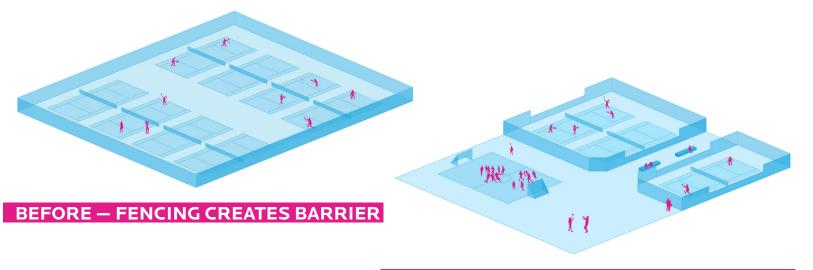




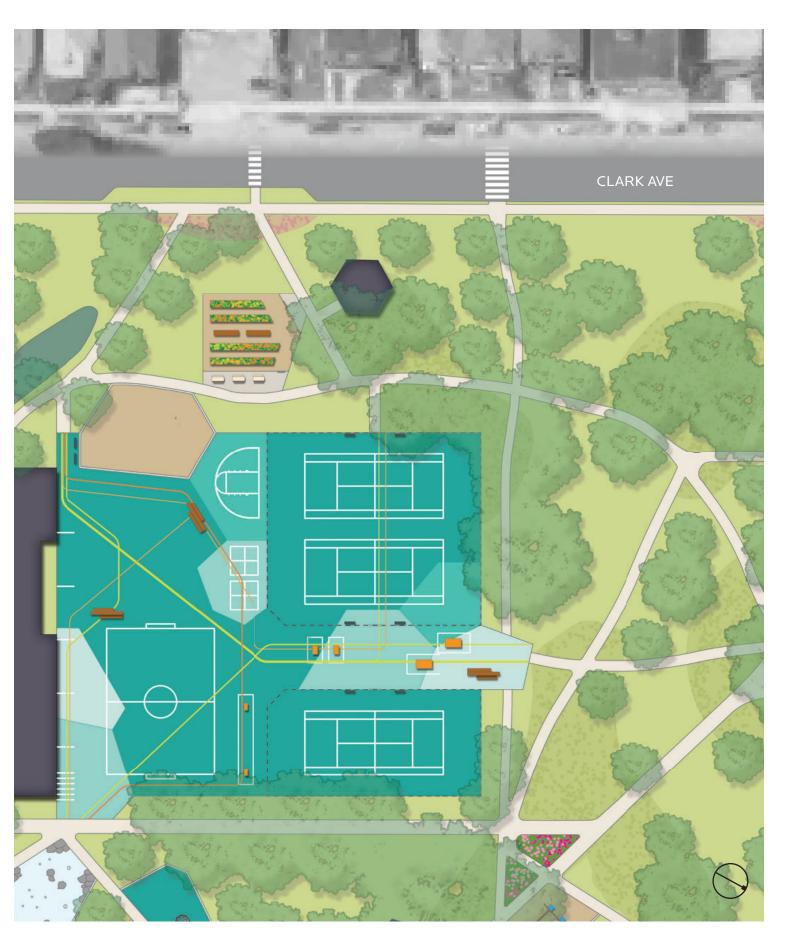


## MULTI-USE COURTS MASTER PLAN



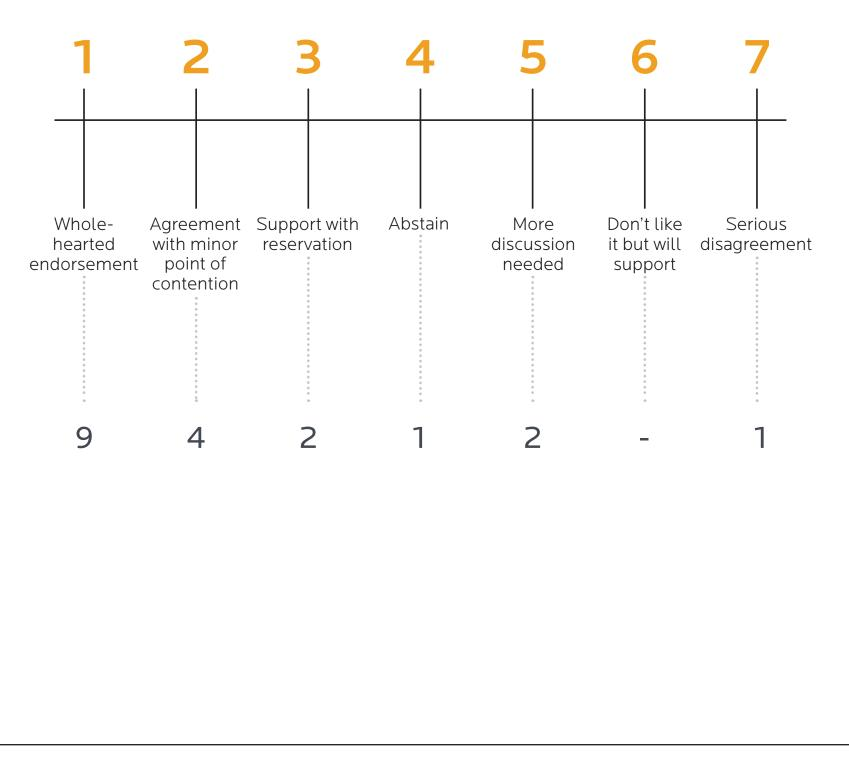


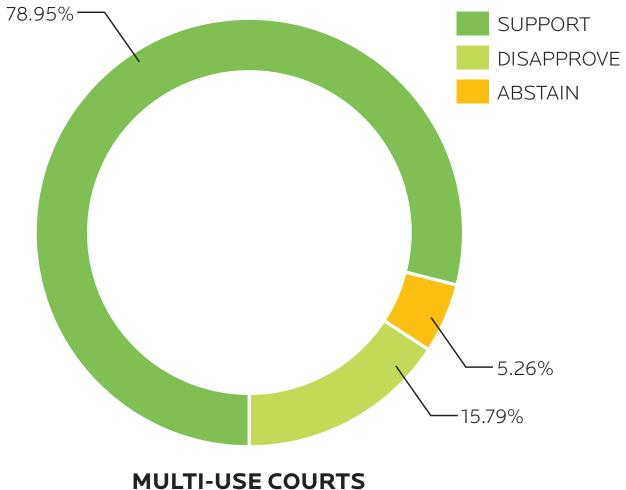
AFTER – LAYOUT ALLOWS FOR FLEXIBILITY





## **MULTI-USE COURTS** BUY-IN VOTING





(1) Wading pool area to be used for lawn games i.e. lawn bowling, horseshoes, lend out booth - its somewhat marked off

(2) Tennis courts should be locked at night / what is plan to replace concrete? NYC replaces every few years. Where will the \$ come from?

(2) Low fence around court (prevent 4-wheelers)

(2) Reclaim for green space area - nice to add a skate park?

(2) Would be cool to see more intentionality around area where wading pool is, something in addition to grass. Addition of volleyball nets is an easily installable accessory [on] one tennis courts would be great.

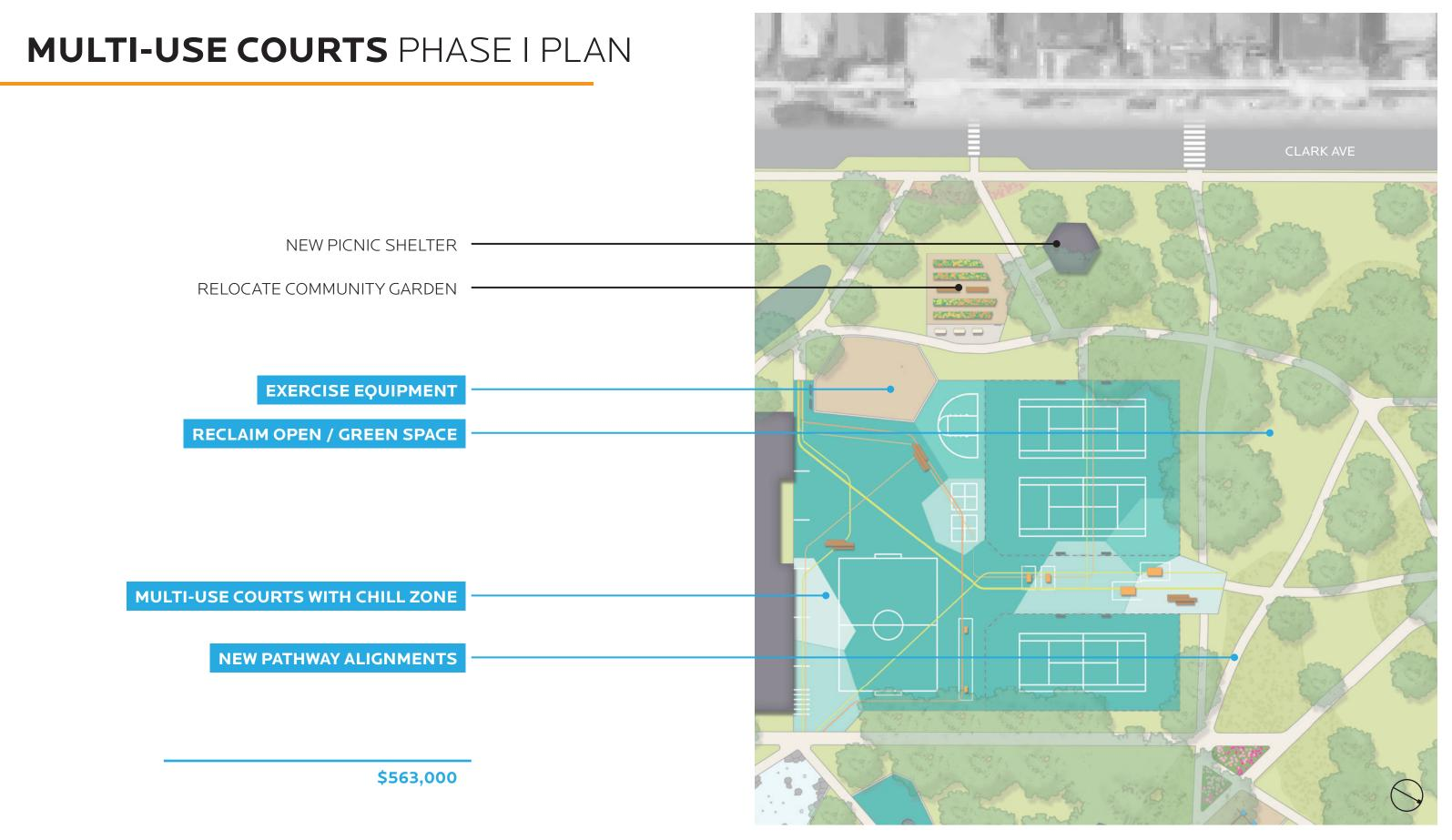
(3) Need to ensure fencing for tennis

(5) [more discussion needed] about bldg. improvements; courts + wading pool details; auxiliary bldg.

**19 RESPONSES** 









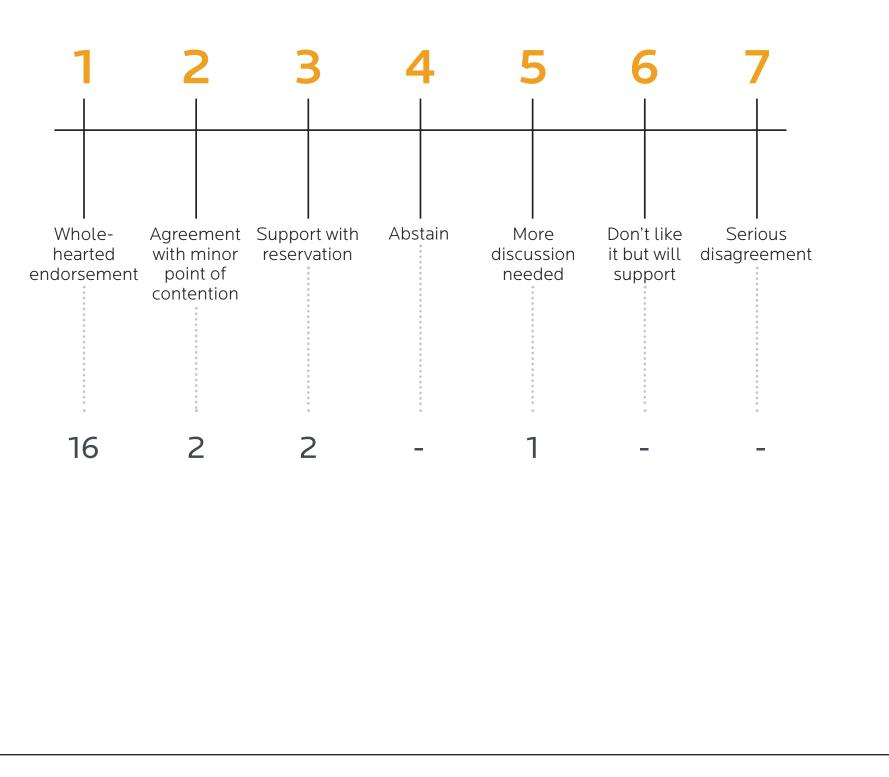
NOV 2019

### SCOTTEN EDGE MASTER PLAN





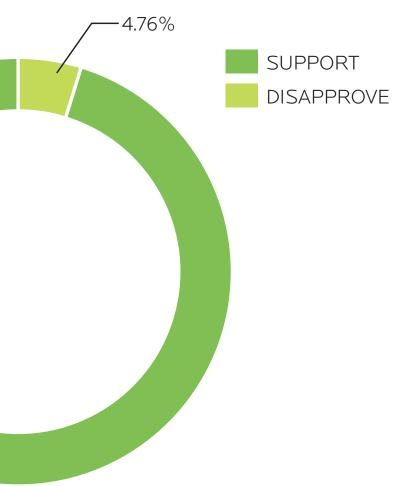
### **PLAYGROUND** BUY-IN VOTING



(1) [add] rock climbing

95.24%

- (1) Very nice! Need more water fountains
- (1) Please have playscape for young kids + creative play!
- boulders)
- (1) Splash pad + tree fort!!!
- (1) Seesaw (x2)
- (2) CPC Board Member
- underutilized
- (-) Seesaw



#### **PLAYGROUND + SPLASH PAD** 21 RESPONSES

(1) [heart] wooden climbing structures & natural play equipment (logs,

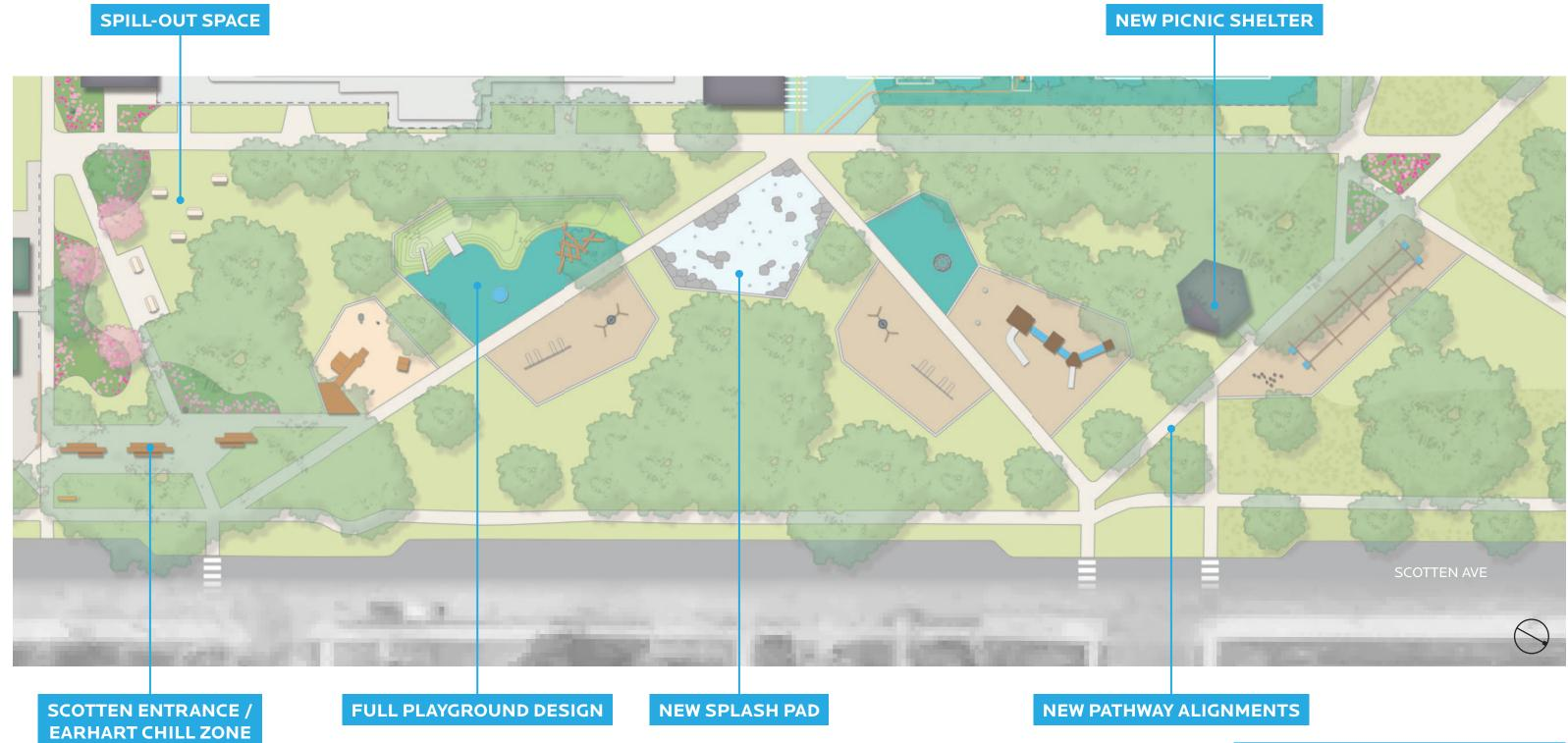
(2) Need swings and classic kid toys; Ella Fitzgerald Park new stuff

(3) What is the flooring? What will be done to prevent the homeless from bathing in the water feature? There are a lot of homeless in the area!



NOV 2019

#### SCOTTEN EDGE PHASE I PLAN







## **CULTURAL ZONE** MASTER PLAN

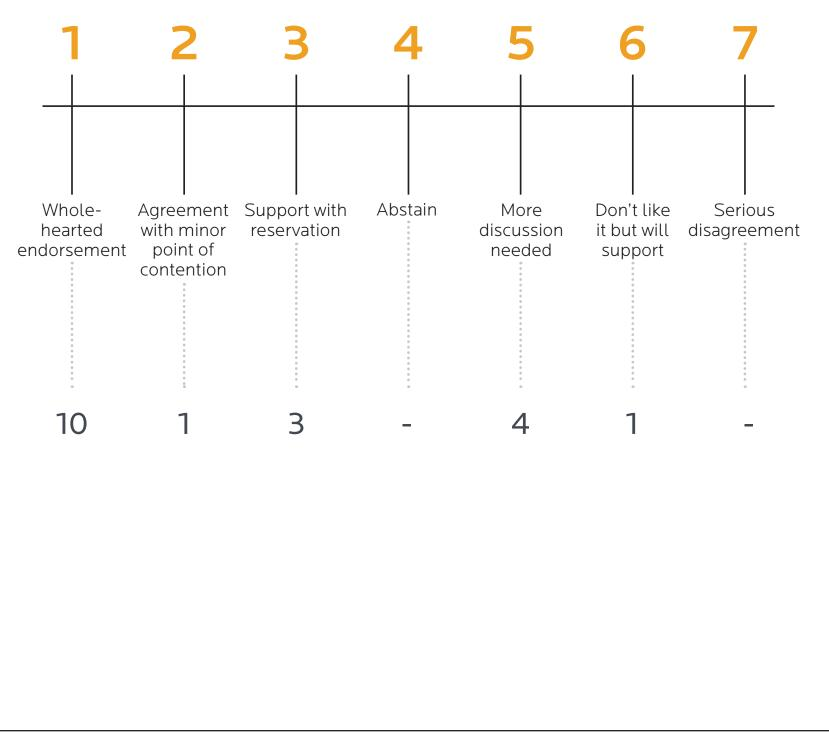








## **CULTURAL CENTER** BUY-IN VOTING



73.68%

(1) Endorsement of restoration of pavilion, but not doing it in stages. I worry that is won't be secure. It should be done first.

(1) Current amphitheater needs cover / shade. We have to cancel events for rain :( lighting would be great too!

(1) NEED BATHROOMS!

(1) Yay for bathrooms & preserving old buildings

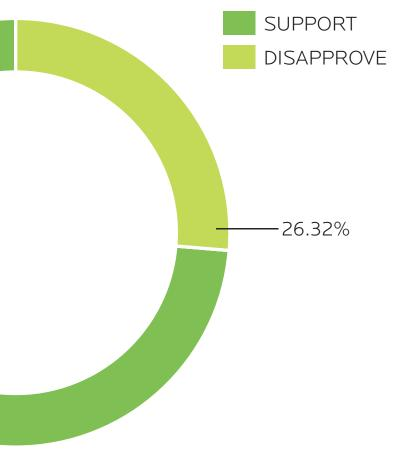
(3) Good to expand stage - making it more versatile for entertainment, maybe live plays for students (3) Big ice rink too intimidating for families w/ small children. Would like to use area by pavilion in winter for skating for families with small children.

(3) Long-term for me, not short-term

(5) I think all of these things look beautiful but I'm not sure that the park and its staff have the capacity to manage and maintain the additional infrastructure for the long term future.

(5) [previous circled 3, then crossed out] The hill is an issue.

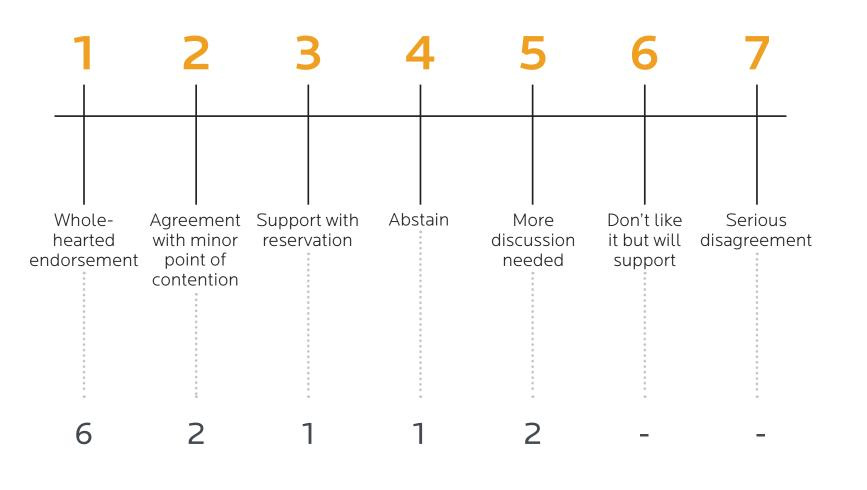
(5) Improve existing parking in front of existing small brick building; yes = mothball + prevent water and open when funds can fully renovate + use year-round with A/C + heating; not open temporarily for homeless + negative behavior access.

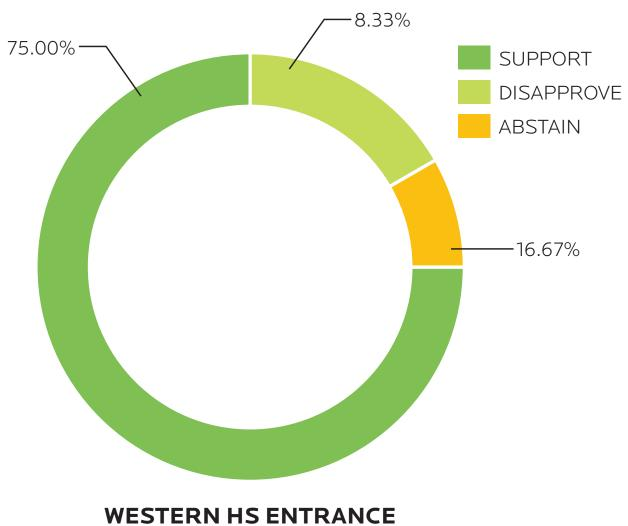


**CULTURAL CENTER 19 RESPONSES** 



### WHS ENTRANCE BUY-IN VOTING





- (1) CPC Board Member
- (5) [Would] like to see more ideas.

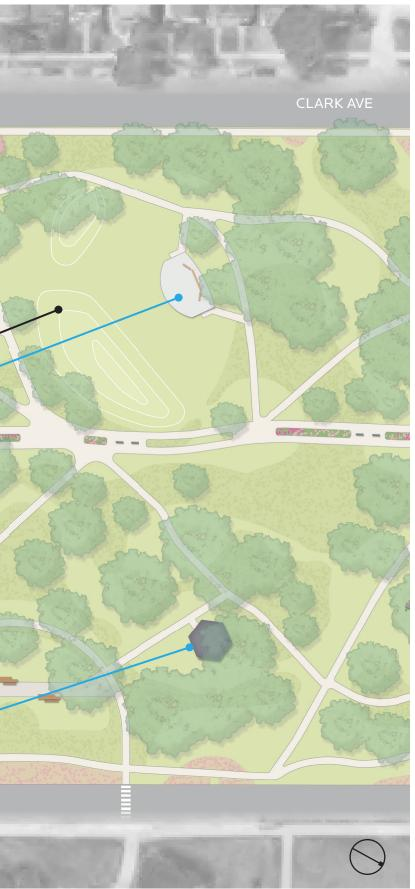
(5) Be more creative; no more concrete! Delineate the space in a natural way w/ perennial plantings, low lying shrubs w/ black iron benches & black iron picnic tables under woodchips.

12 RESPONSES

(2) Since playground is here, this and Scotten / Earhart REALLY matter




CULTURAL ZONE PHASE I PLAN	
LANDSCAPE IMPROVEMENTS	
RESTROOMS, STORAGE AND CONCESSIONS EXTERIOR UPGRADES + MOTHBALL	
RESTORE PAVILION PARTIAL RESTORATION	
AMPHITHEATER IMPROVEMENTS  STAGE IMPROVEMENTS	
RENTAL SPACE / VENUE EXTERIOR UPGRADES + MOTHBALL	
WESTERN HIGH SCHOOL ENTRANCE	
\$758,000	SCOTTEN AVE





#### **PASSIVE ZONE** MASTER PLAN

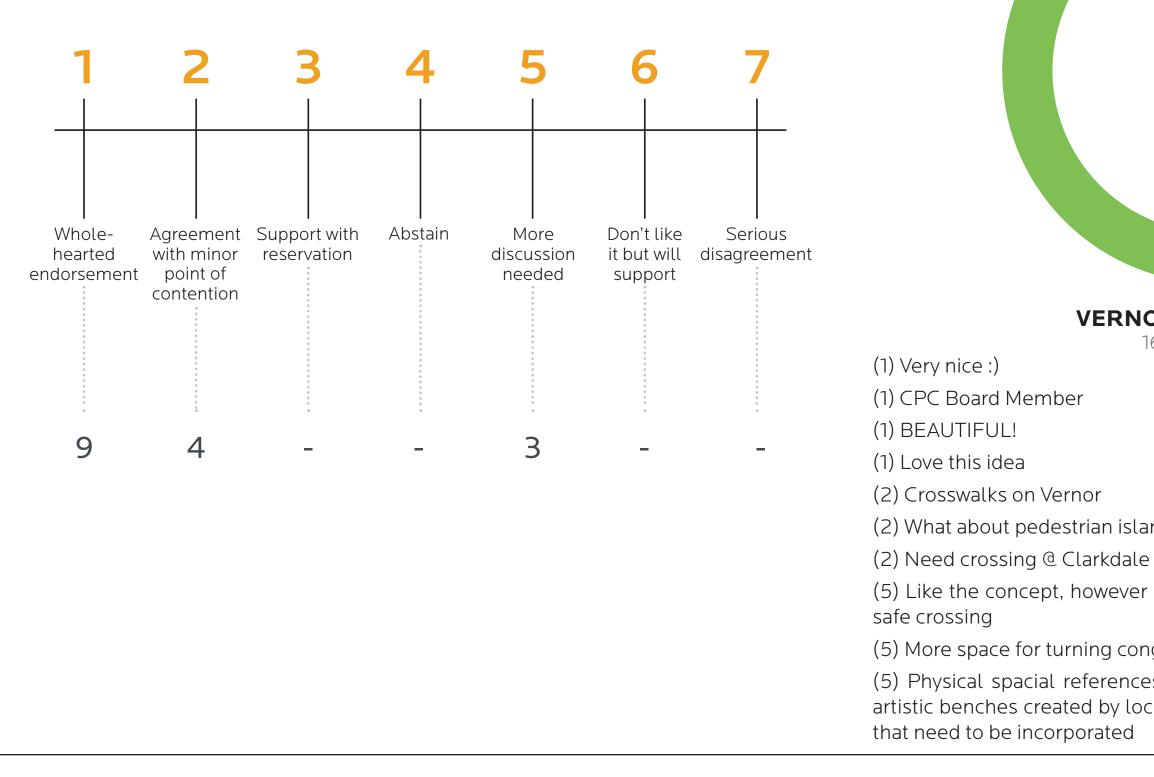






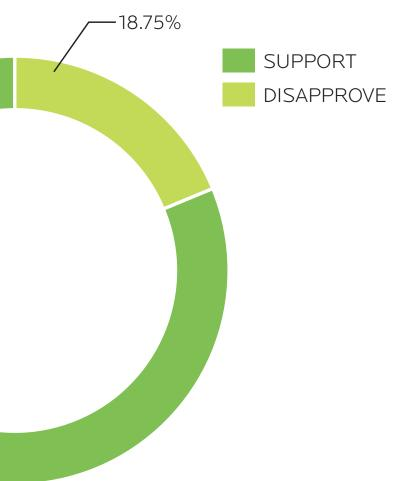


### **VERNOR EDGE** BUY-IN VOTING



81.25%

that need to be incorporated



**VERNOR STREETSCAPE 16 RESPONSES** 

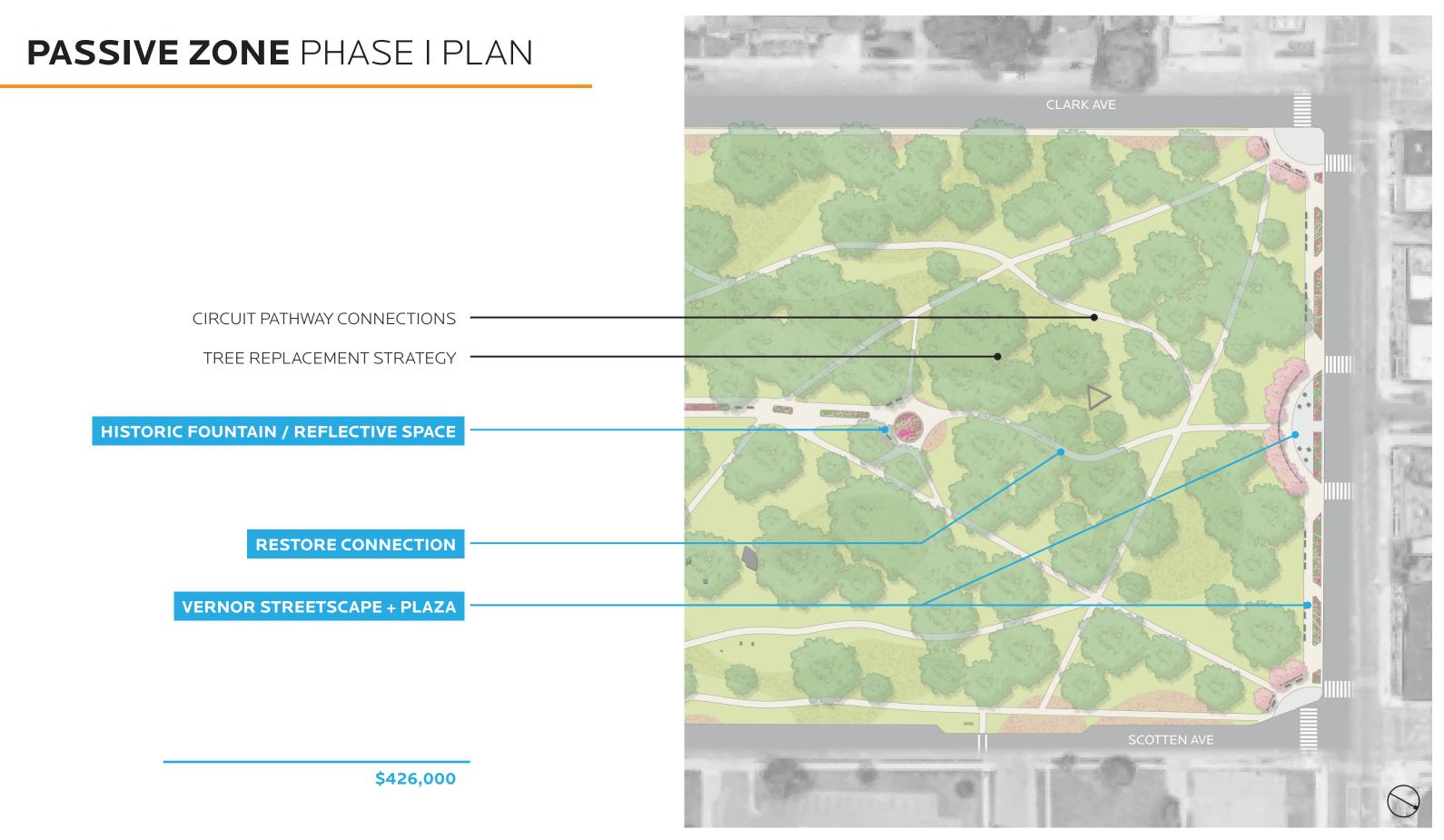
(2) What about pedestrian island? Speed bumps?

(5) Like the concept, however (Clarkdale) the street leading to the park needs

(5) More space for turning congested area

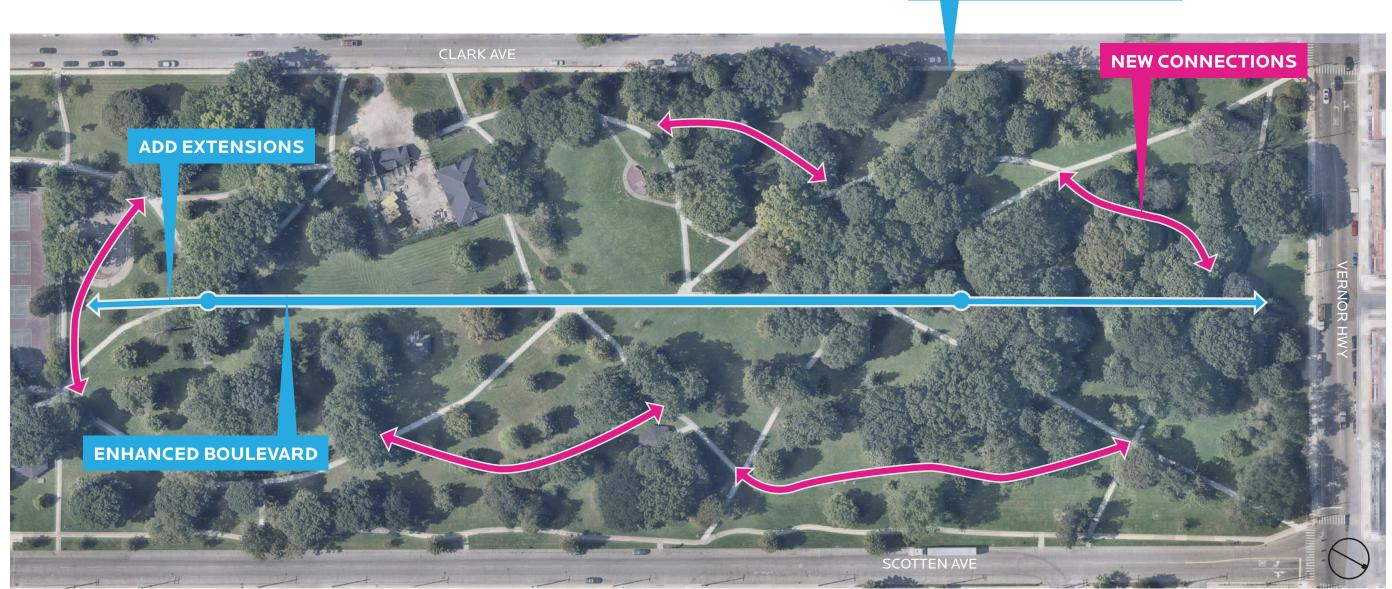
(5) Physical spacial references needed for CPC team; there are 2 mosaic til artistic benches created by local artists & WHS students & Cranbrook students

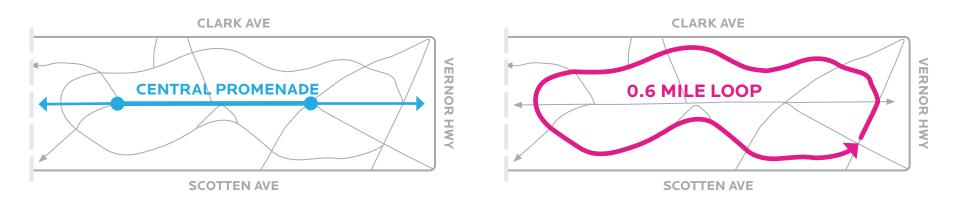






#### **PATHWAYS** MASTER PLAN

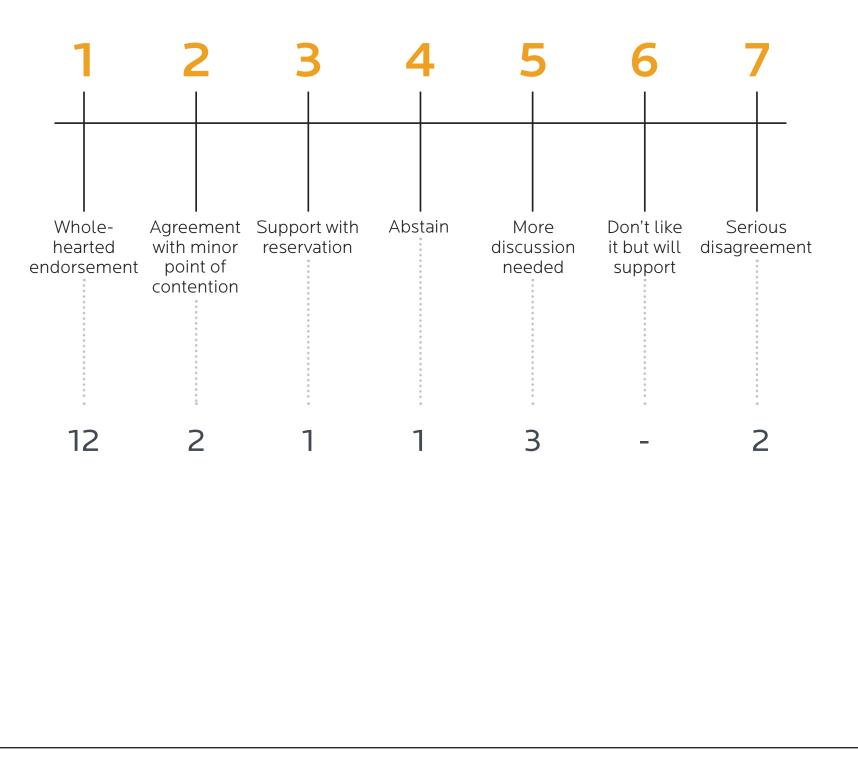








### **PATHWAYS** BUY-IN VOTING



71.43%

(1) | agree!

(2) Some non-paved paths for running ... nicer on the knees :) (they can be adjacent to paved)

(3) Concern about more concrete paths in passive zone (4) Like the loop but not the pathway [boulevard?]

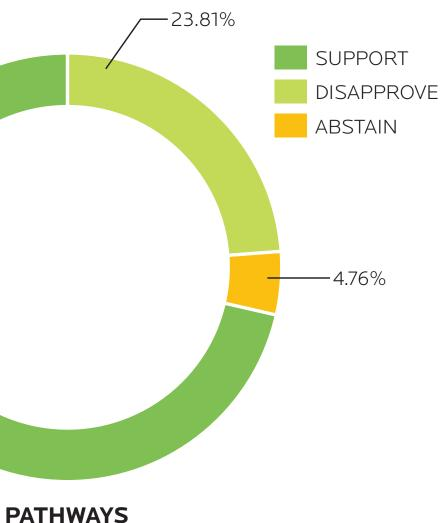
(5) CPC Board Member

(5) Needs more sidewalks outside not inside

(5) Yes to widening outside

(7) No widening inside

(7) No additional concrete, no additional hardscaping; no widening "inside" pathways; only widen 5.5' sidewalk around perimeter of CP to 7 ft. wide towards city berm



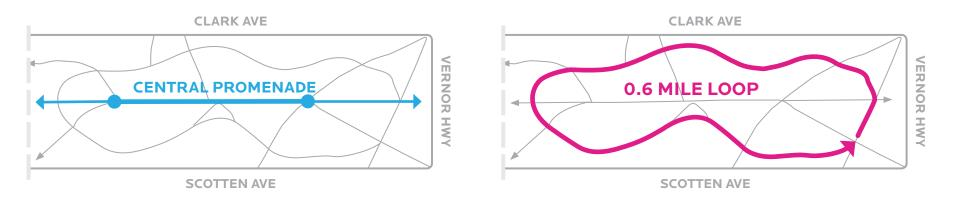




NOV 2019

#### **PATHWAYS** PHASE I PLAN





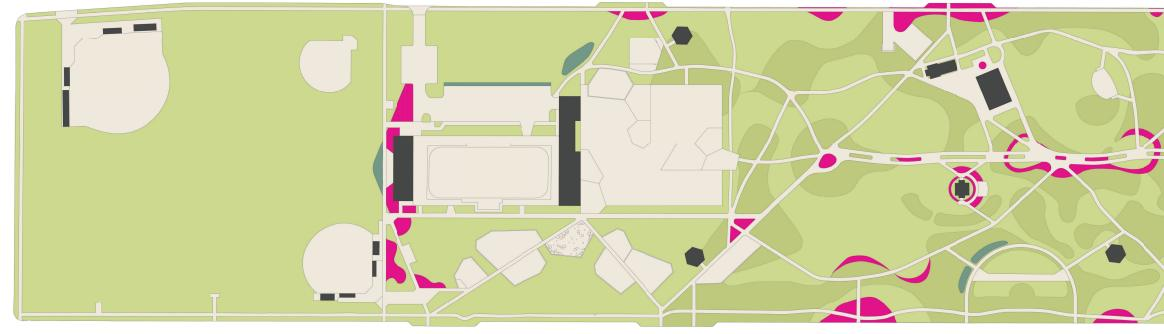



**COST IN PREVIOUS TOTALS** 



NOV 2019

#### LANDSCAPE MASTER PLAN



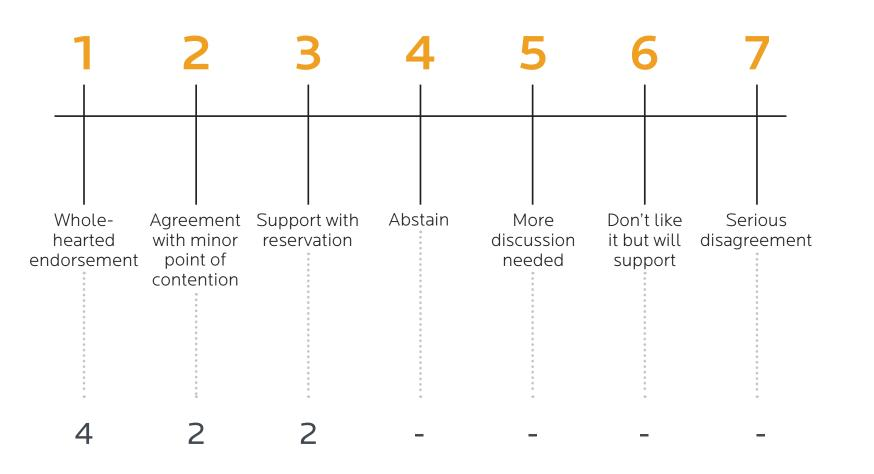






NOV 2019

### LANDSCAPE BUY-IN VOTING





(2) Unclear poster; current planters intended (3) They're fine but not a priority for me (-) Harvest any removed trees - save resources for community

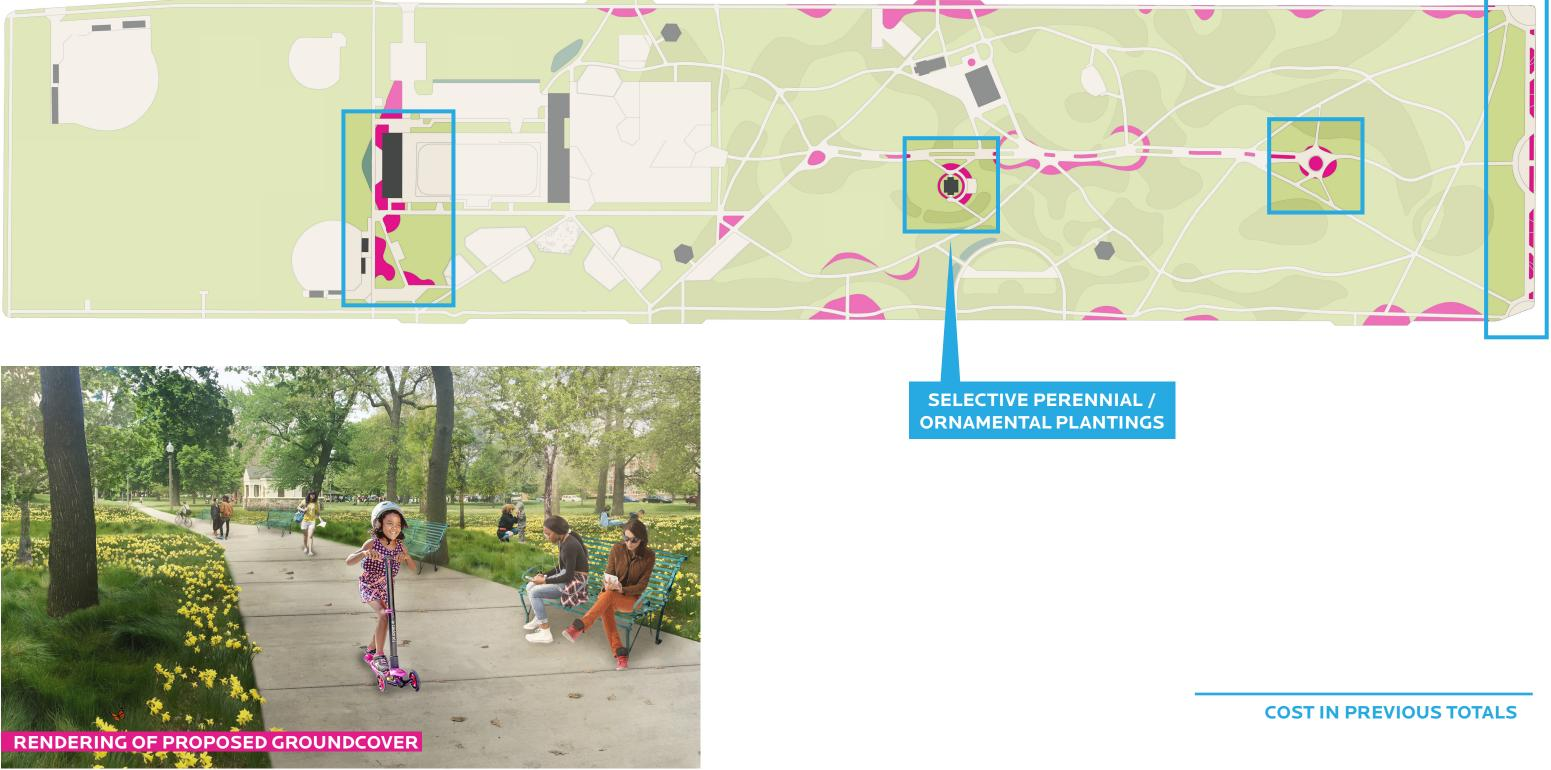
SUPPORT DISAPPROVE

#### LANDSCAPE ENHANCEMENTS 8 RESPONSES



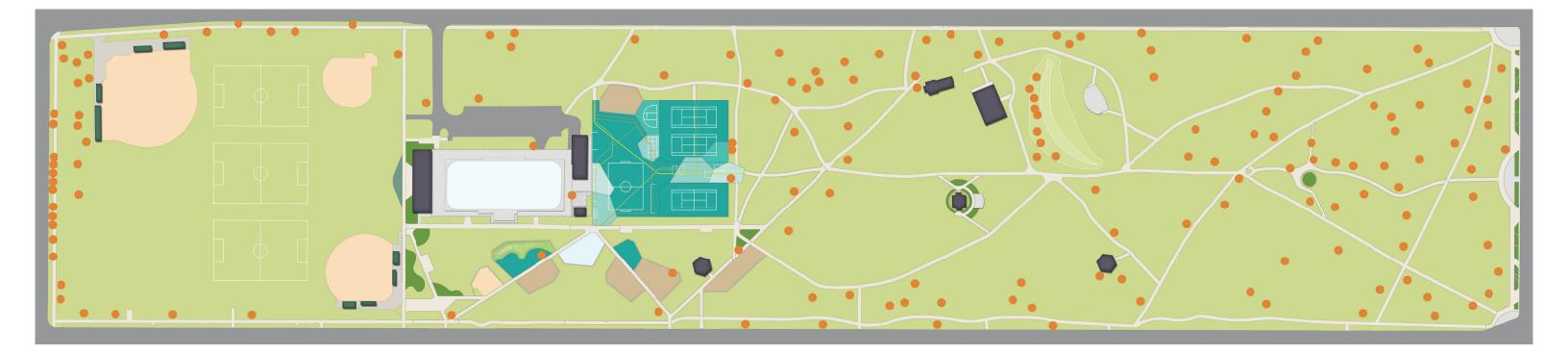
NOV 2019

#### LANDSCAPE MASTER PLAN





#### **TREE HEALTH** MASTER PLAN

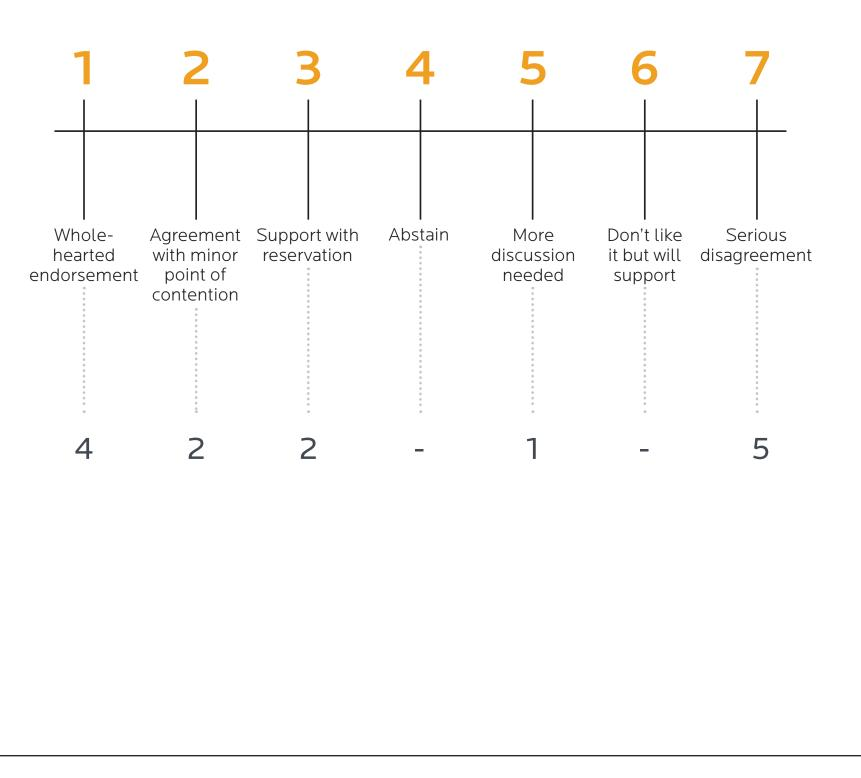






NOV 2019

## **TREE HEALTH** BUY-IN VOTING



57.14%

(1) Healthy forest is a high priority!

(1) But do not remove trees unless confirmed they are diseased

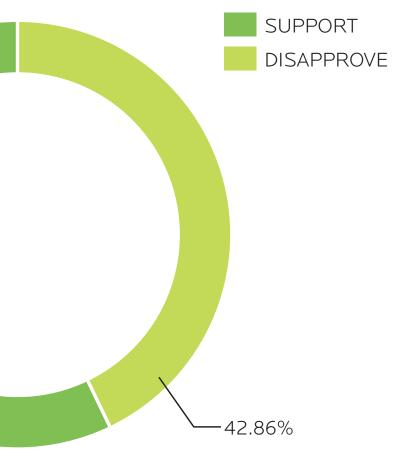
(5) Need examples of parks where the naturalized areas work in such a small (1 block wide) park area. Not opposed but am concerned it will look like overgrown grass (i.e. ugly)

(7) We should not be taking all of these trees down. Of course, if tree is a hazard and is about to fall that is different but we don't want the open area w/o shade and tree cover

(7) Build up the current canopy

(7) No wiping out of Norway Maples

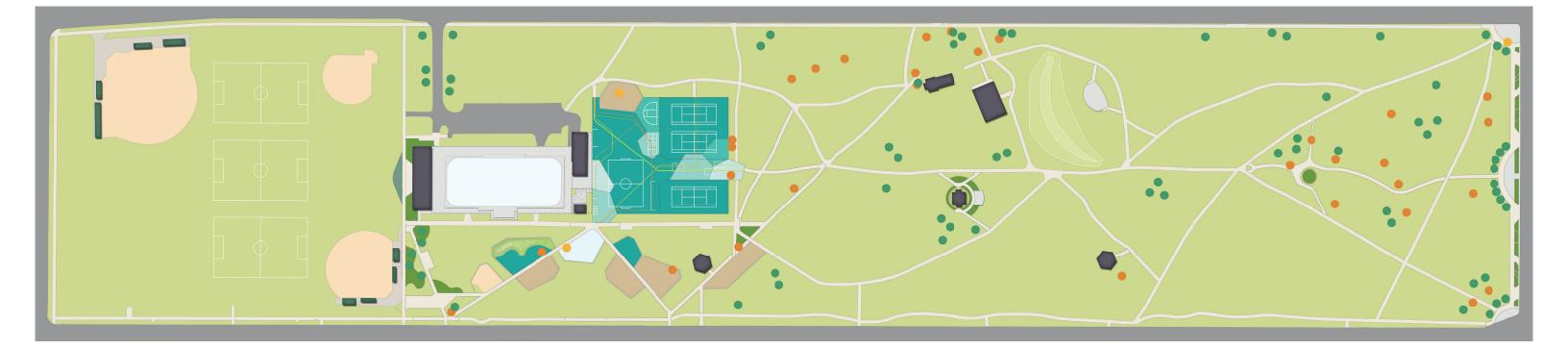
- (7) No taking out of Norway Maples. CPC Board Member
- (7) Please keep Norway Maples



**TREE HEALTH 14 RESPONSES** 



### **TREE HEALTH** PHASE I PLAN



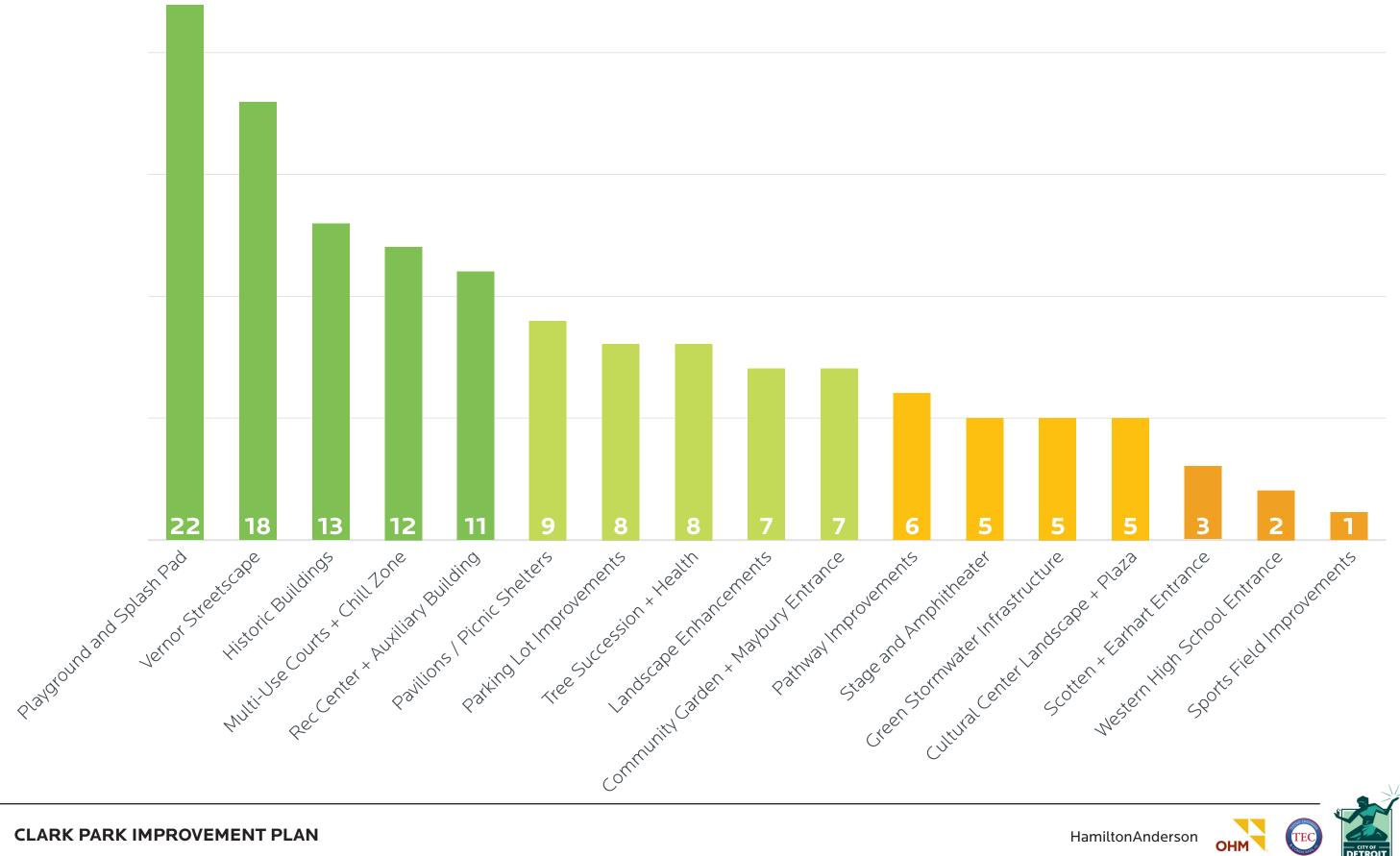
- (32) INVASIVE / FAILING TREES DESIGNATED BY ARBORIST
- (2) NON-INVASIVE TREES IMPACTED BY PH I DESIGN
- (60) TREES ADDED THROUGH PH I DESIGN

#### **COST IN PREVIOUS TOTALS**



NOV 2019

#### **COMMUNITY PRIORITIZATION**



## PHASE I PRIORITIZATION

#### SPORTS ZONE

• RAIN GARDEN

#### **ACTIVE ZONE**

- REC CENTER IMPROVEMENTS
- SCOTTEN ENTRANCE / EARHART CHILL ZONE
- PLAYGROUND + SPLASH PAD
- NEW PICNIC SHELTER
- MULTI-USE COURTS + CHILL ZONE
- RECLAIMED GREEN / OPEN SPACE

#### CULTURAL ZONE

- STAGE IMPROVEMENTS
- MOTHBALL HISTORIC RESTROOMS (PART I)
- RENOVATING HISTORIC PAVILION (PART I)
- LANDSCAPE IMPROVEMENTS
- NEW PICNIC SHELTER

#### **PASSIVE ZONE**

- TREE REPLACEMENT STRATEGY (PART I)
- HISTORIC FOUNTAIN REFLECTIVE SPACE
- VERNOR STREETSCAPE + PLAZA

#### PATHWAYS

- EXTENSIONS TO CENTRAL SPINE
- CONSOLIDATING + REPLACING

#### \$3,153,500

#### STRATEGY (PART I) REFLECTIVE SPACE PE + PLAZA

ITRAL SPINE EPLACING



#### **PHASE I IMPROVEMENT PLAN**



