


# How To Participate On ZOOM



EVERYONE IS MUTED TO BEGIN



CLICK ON 'RAISE HAND' SYMBOL in PARTICIPANTS BOX **OR** Type in the ZOOM WEBINAR CHAT BOX



PRESS \*9 TO RAISE YOUR HAND



Recording of the meeting and slides will be available on the project website in a few days. detroitmi.gov/rogell





Jeff Klein, PLA, ASLA, CPSI

Deputy Chief of

Landscape Architecture

General Services
Department



Juliana Fulton

Park Planner

General Services
Department

Coordination between
Planning & Development
Department and the General
Services Department



Michele Flournoy

Urban Designer

Planning Department



Farhat Chaudhry

Landscape Designer

General Services
Department





#### MCINTOSH PORIS ASSOCIATES







A design team was hired in June 2020 to build upon the work completed in the past few years, further engage the community, and develop construction documents



Courtney Piotrowski, ASLA, PLA

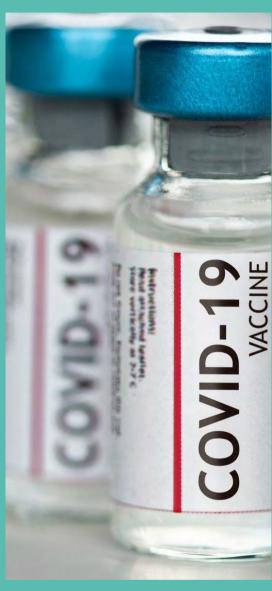
Landscape Architect

livingLAB

Detroit Headquartered
Women-Owned
Design Firm

## COVID INFORMATION







Covid-19 Hotline (313) 876-4000



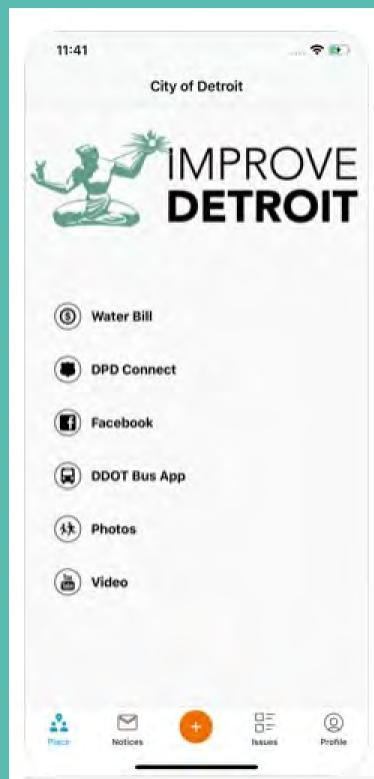
Detroit Health Department COVID-19

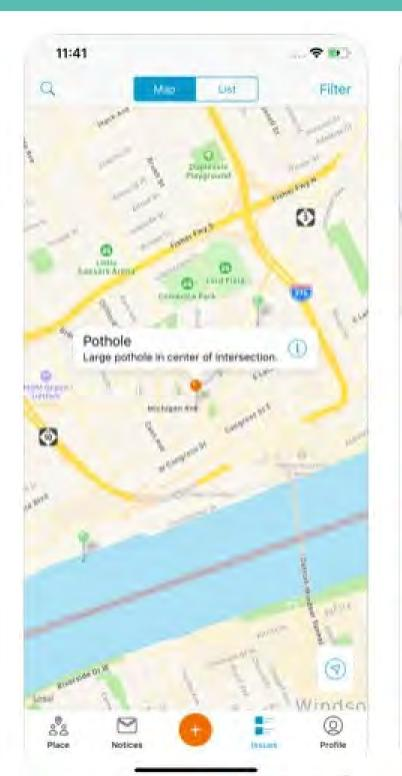
dhdoutbreak@detroitmi.gov

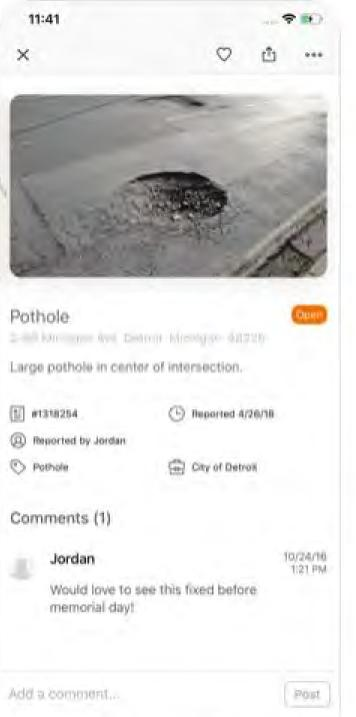
For info and resources visit detroitmi.gov
Or contact your District 1 Manager, Karla Williamson williamsonk@detroitmi.gov
or Kya Robertson robertsonkya@detroitmi.gov

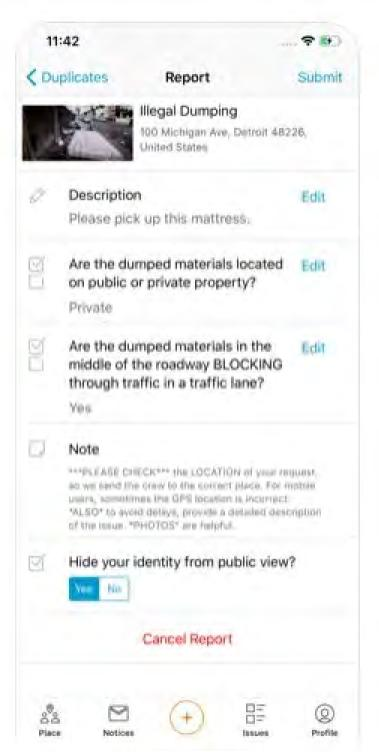


#### IMPROVE DETROIT ONLINE -- OR USE APP







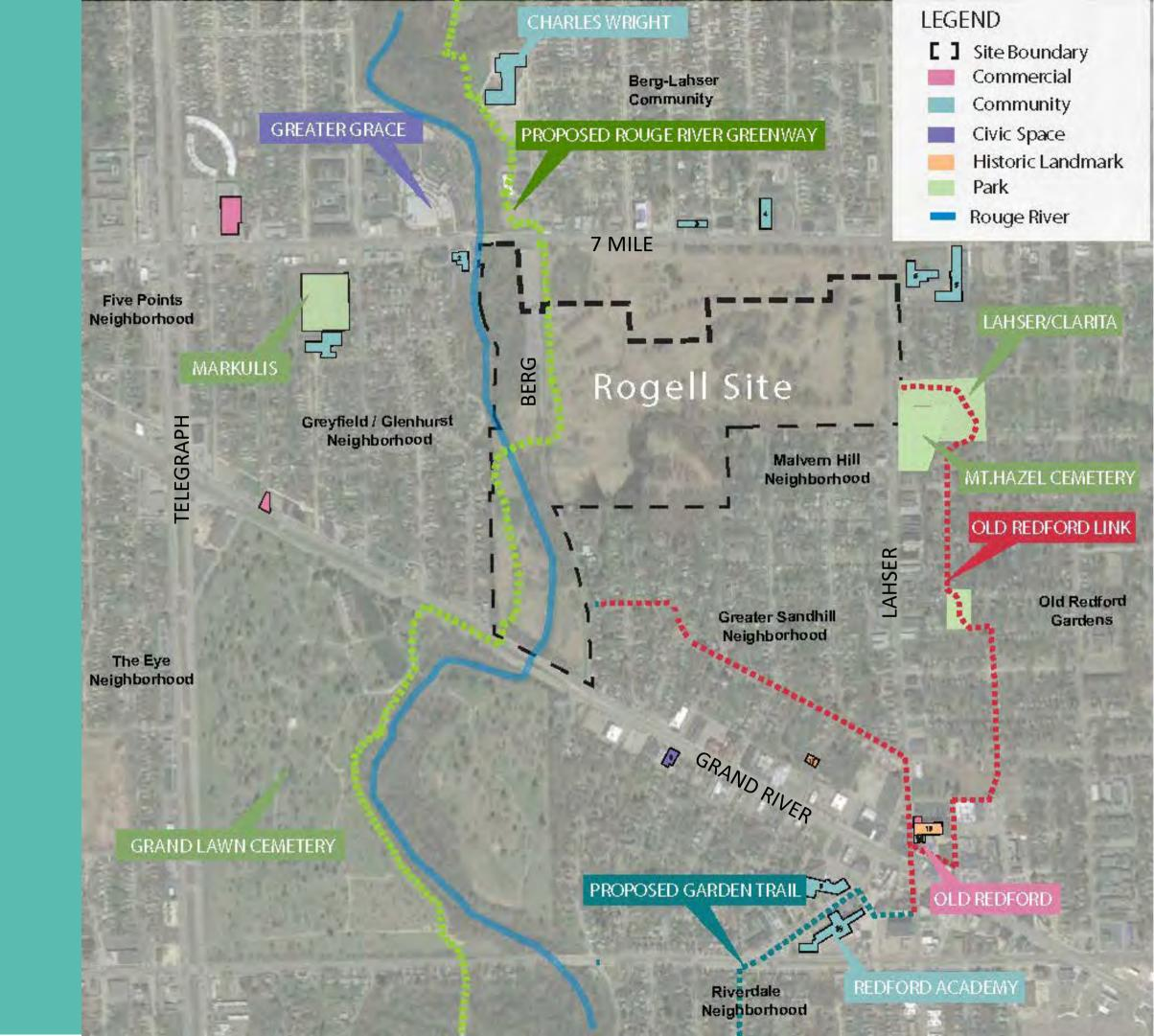


# Agenda

- 1 BRIEF UPDATE ON NEARBY CITY PROJECTS
- 2 PROJECT OVERVIEW + FALL 2020 ROGELL SURVEY RESULTS
- 3 PLANS FOR 2021
- 4 HOW TO STAY INVOLVED
- 5 FEEDBACK AND QUESTIONS



## Location Map







# Strategic Neighborhood Fund









#### **Grand River's new** design includes:

- + Traffic calming for a safer retail street
- + More pedestrian crossing opportunities
- + Better transit stops
- + Clear parking
- + Drive safe!
- + Drive the speed limit.
- + Do not pass in the center/parking lane.

STREETS FOR PEOPLE

detroitmi.gov/streetsforpeople

PARKING , **DRIVING LANES**  **TURNING** LANE

DRIVING LANES

PARKING

BIKE LANE

# Here are some tips to ensure everyones' safety:

#### As a driver,



Remember to look in all directions before exiting driveways.



Be cautious and always look for bicyclists when opening your car door.



Slow down and look for pedestrians and cyclists when turning

#### As a cyclist,



Use both front and rear lights for extra visibility at night.




Abide by traffic laws



Yield to people getting on or off the bus

#### As a pedestrian,



Wait for the bus on the new bus platforms.




Be sure to cross at crosswalks to ensure drivers can see you.



Look out for cyclists traveling in both directions when crossing.

#### DO NOT PARK OR DRIVE IN THE BIKE LANE

Be aware of your surroundings even while in bike lanes




Follow the arrows & keep to your side of the two-way bike lane so oncoming cyclists can pass.













#### Burt Road – Permanent Supportive Housing

- **Selected Proposal Full Circle Communities**
- HRD / DLBA Marketed Site February 2020










#### CELEBRATE

CELEBRATE LOCAL ARTS
AND CULTURE
















WHAT'S YOUR VISION FOR PUBLIC ART & CULTURE PROGRAMMING IN OLD REDFORD?

Next Meeting in Early March – Stay Tuned!

<a href="https://www.designcenterinabox.org/arts-culture-plan-www.facebook/oldredfordlink">https://www.designcenterinabox.org/arts-culture-plan-www.facebook/oldredfordlink</a>







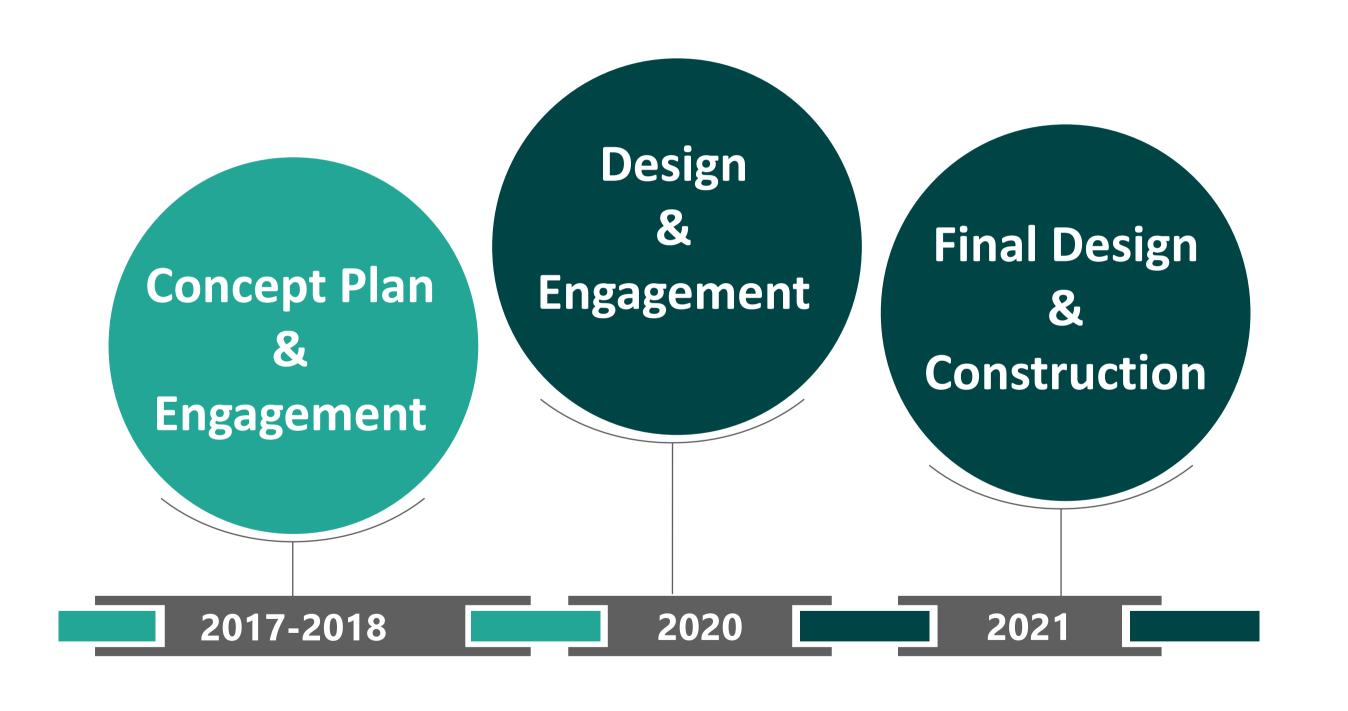
313 409 8128 kesiena@sidewalkdetroit.com







### Budget & Timeline

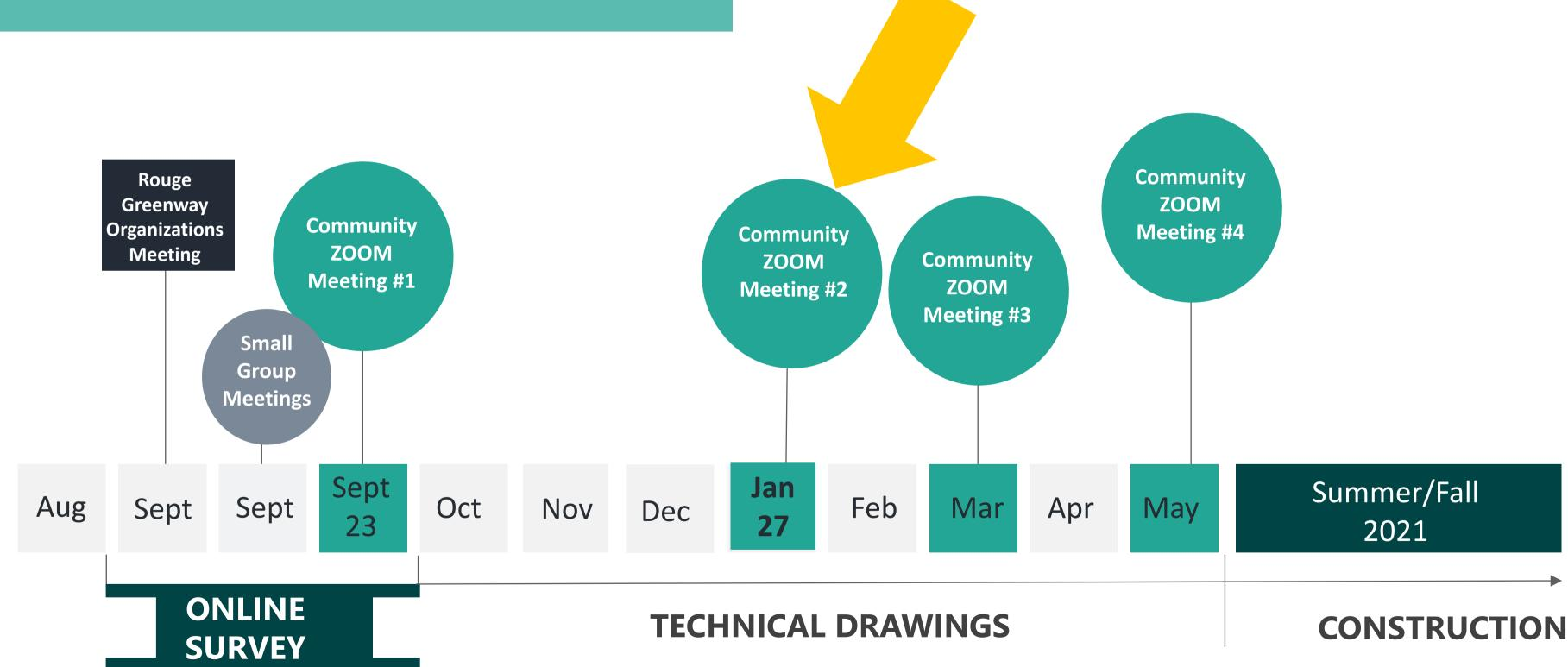


\$3.6 Million

Strategic
Neighborhood
Fund


Park Implementation Project

# Engagement Plan



# What We've Been Working On

- Public survey and meetings in Fall 2020
- Further assessments of clubhouse
- Additional topographic survey and soil analysis
- Construction design documents





portion of the fieldstone chimney and vertically oriented crack

dations pertain to the stone chimney

commended to be repointed where cracked. Mortar used for r have similar physical and mechanical properties as the exist nance and appearance.

ndation and cap could not be assessed. If rehabilitated, SME sessed.

lition of the chimney is recommended to be cleaned/serviced

# LIVE Polling Question #1

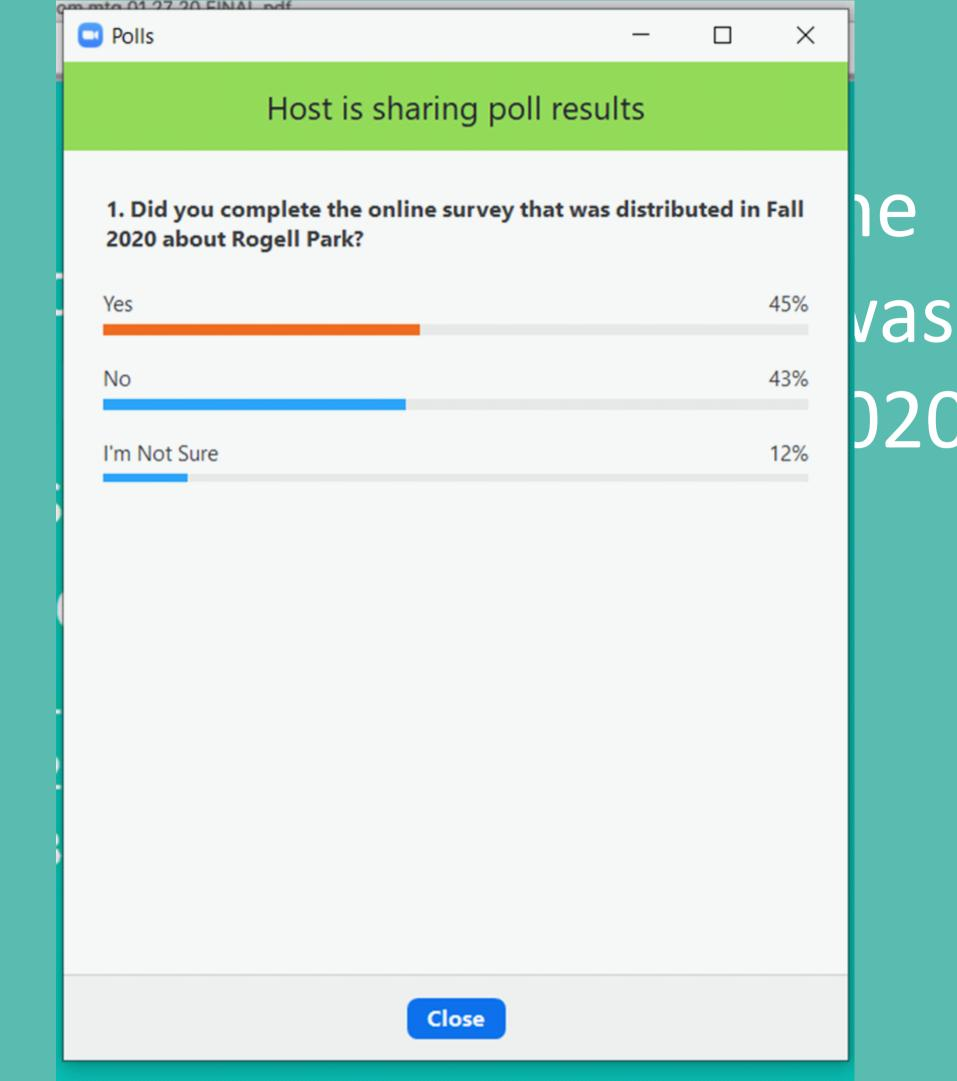


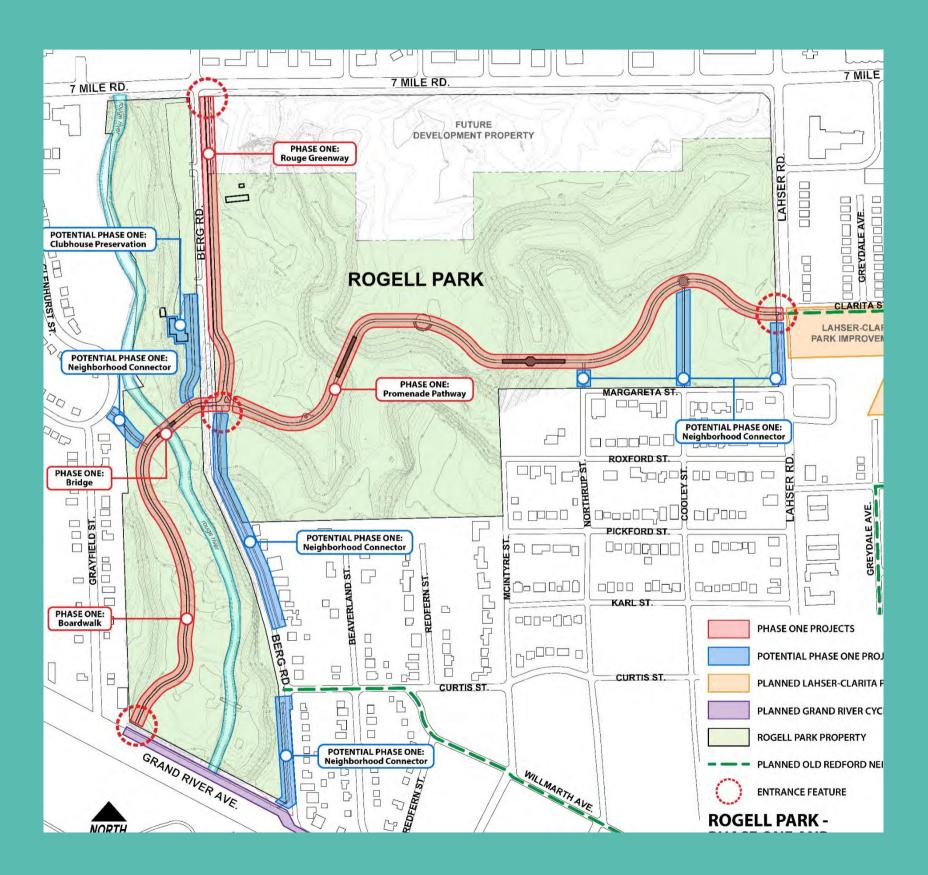
Did you complete the online survey that was distributed in Fall 2020 about Rogell Park?

- 1. Yes
- 2. No
- 3. I'm Not Sure

# LIVE Polling Question #1







84% of respondents were in agreement with the proposed Park Plan presented at the September Zoom Community Meeting and in the online survey







Top activities that respondents want to do at Rogell are:

- Walking/Biking (95%)
- Relaxing in Nature (76%)
- Exercising (66%)
- Habitat Viewing (61%)





57% of respondents said they were most likely to access the park by walking or biking



Top priorities for amenities at Rogell Park:

- Nature/Multi-Use Trails (70%)
- Bathrooms (36%)
- Educational/Wayfinding Signs (33%)

#### A Few of the Questions You Asked

- Will there be restrooms?
- Can you improve vegetation growing at edges of roads?
- Can dumping be taken care of?
- Will there be trash cans and will they be picked up?
- What about speeding traffic through the neighborhoods?
- Will it be safe?
- Will cars be parking in my neighborhood?

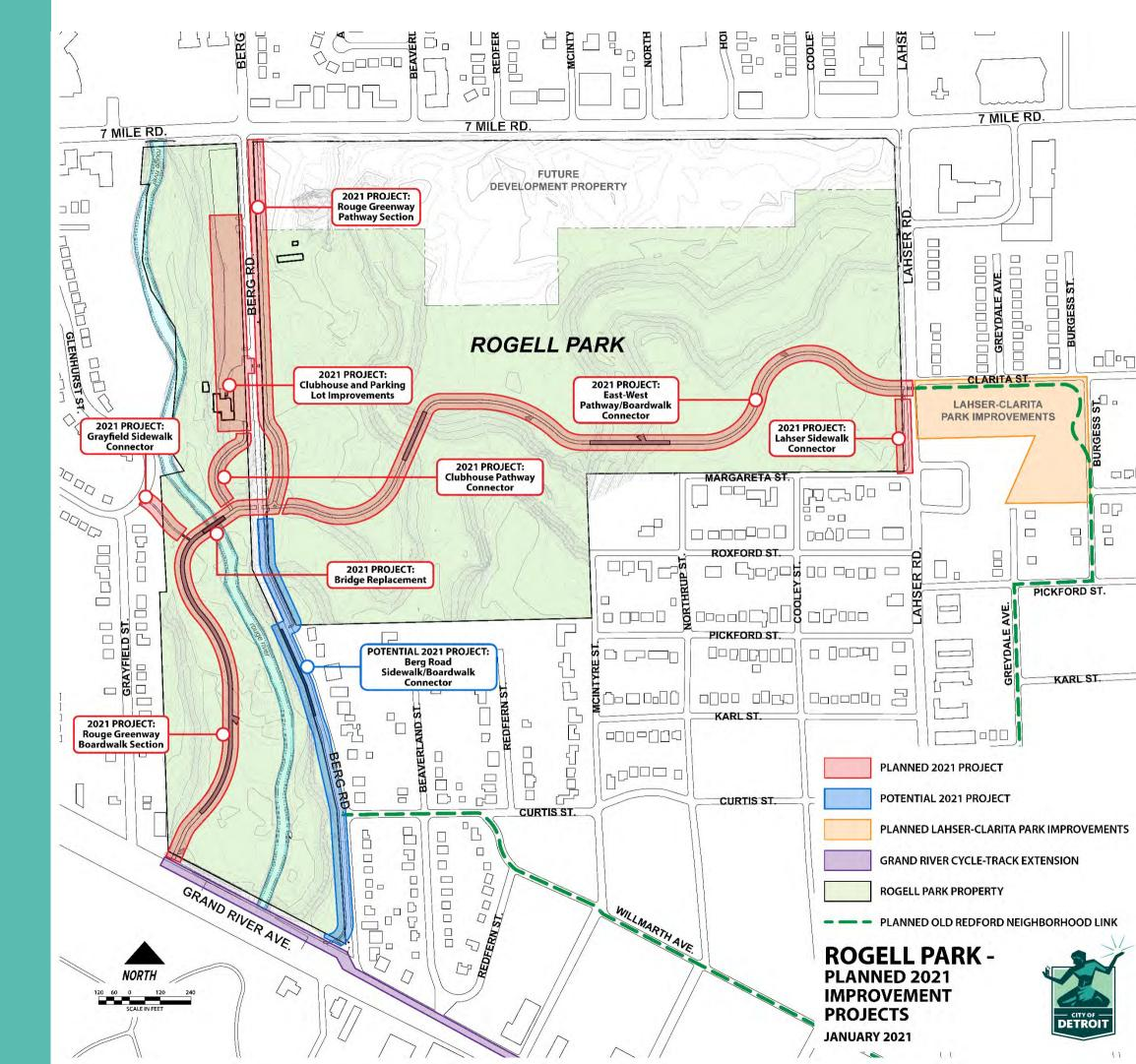
#### A Few of the Questions You Asked

- Will there be any unpaved trails?
- Will there be lighting?
- Will the clubhouse be renovated?




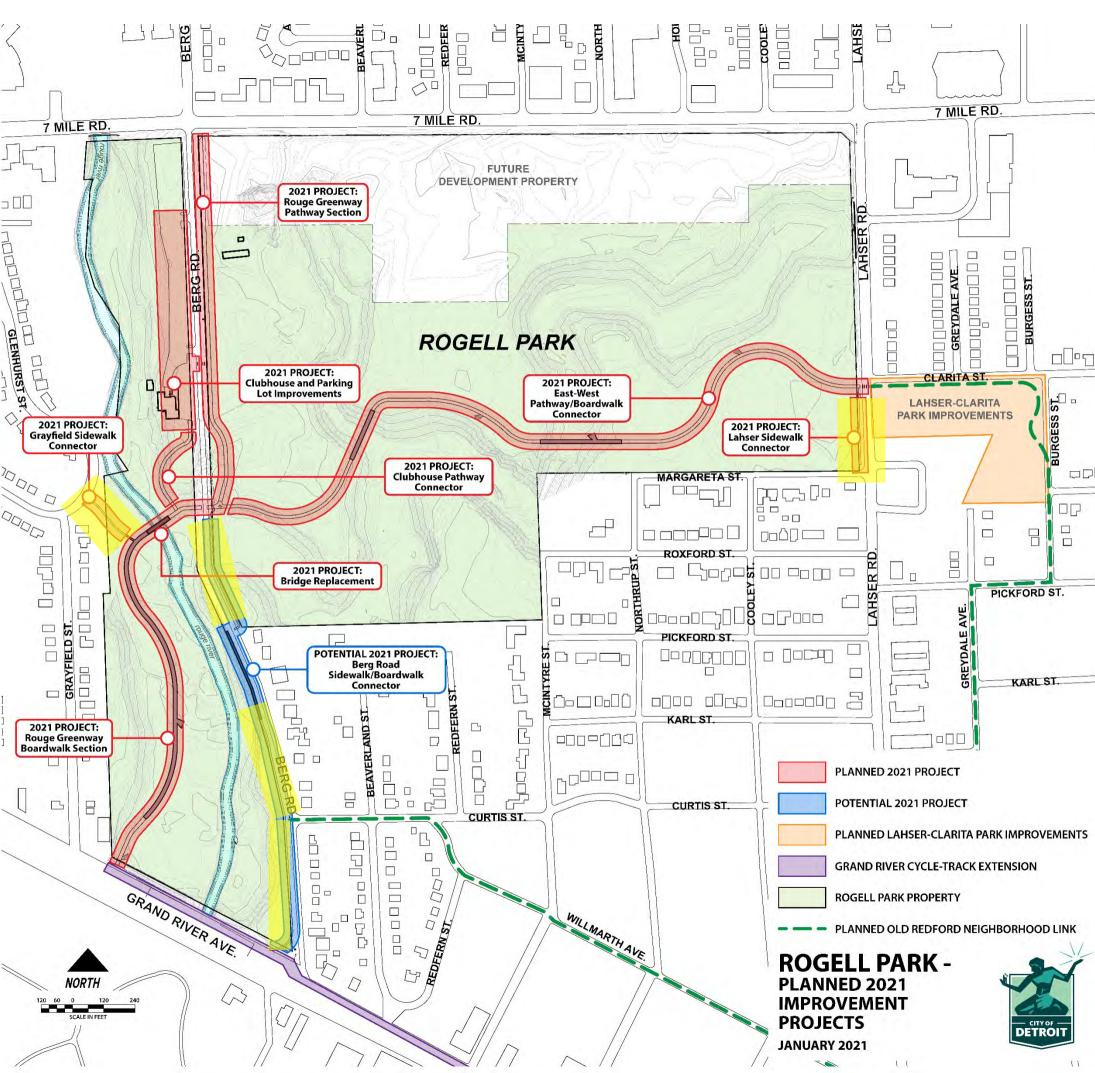
# 2021 Improvements

- Connecting neighborhoods into and through the park with a series of trails, bridges, and sidewalks
- Building a section of the Rouge
   Greenway through Rogell Park
- Vistas, overlooks, benches and signage
- Clubhouse and parking



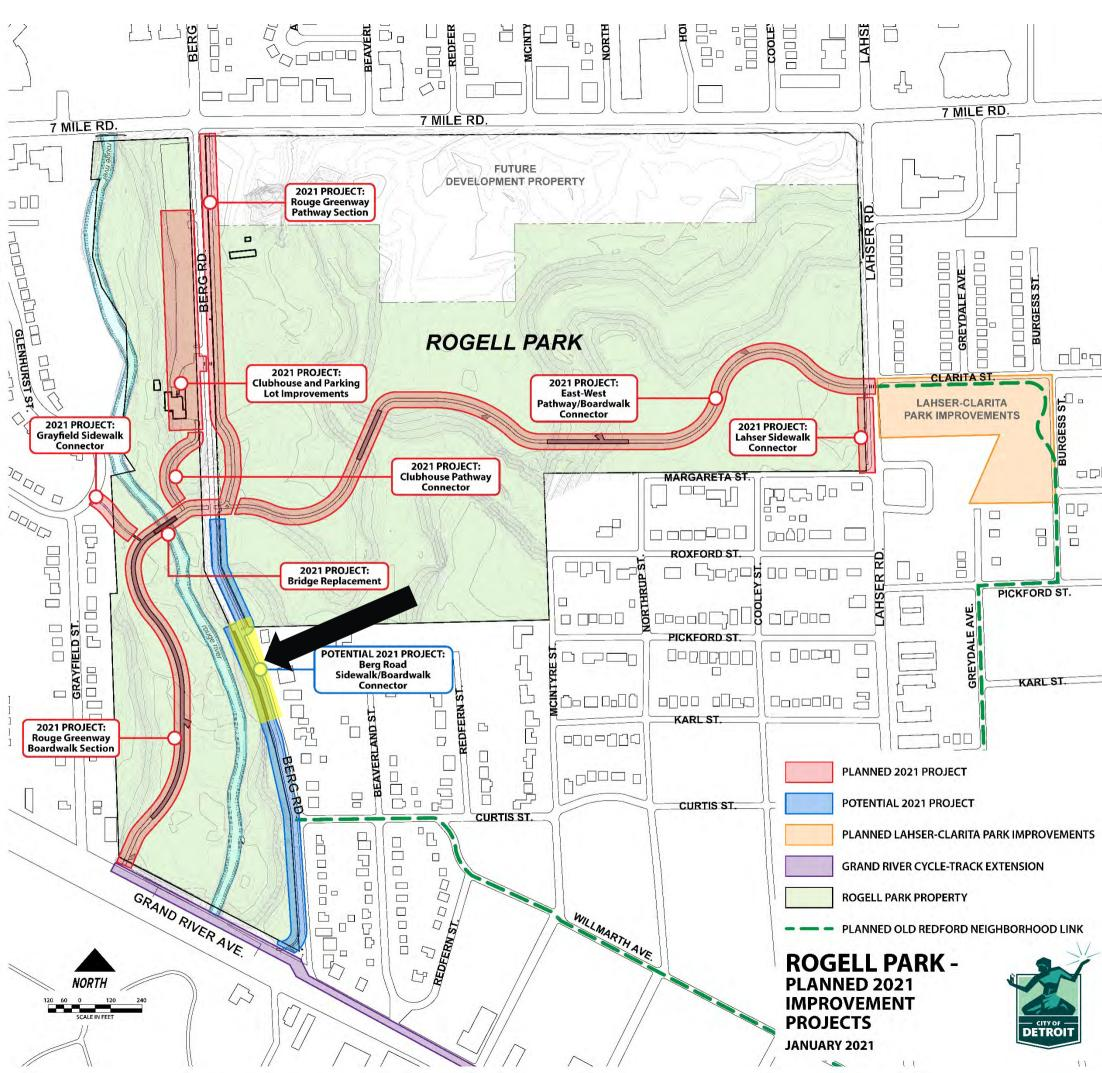
6' wide concrete





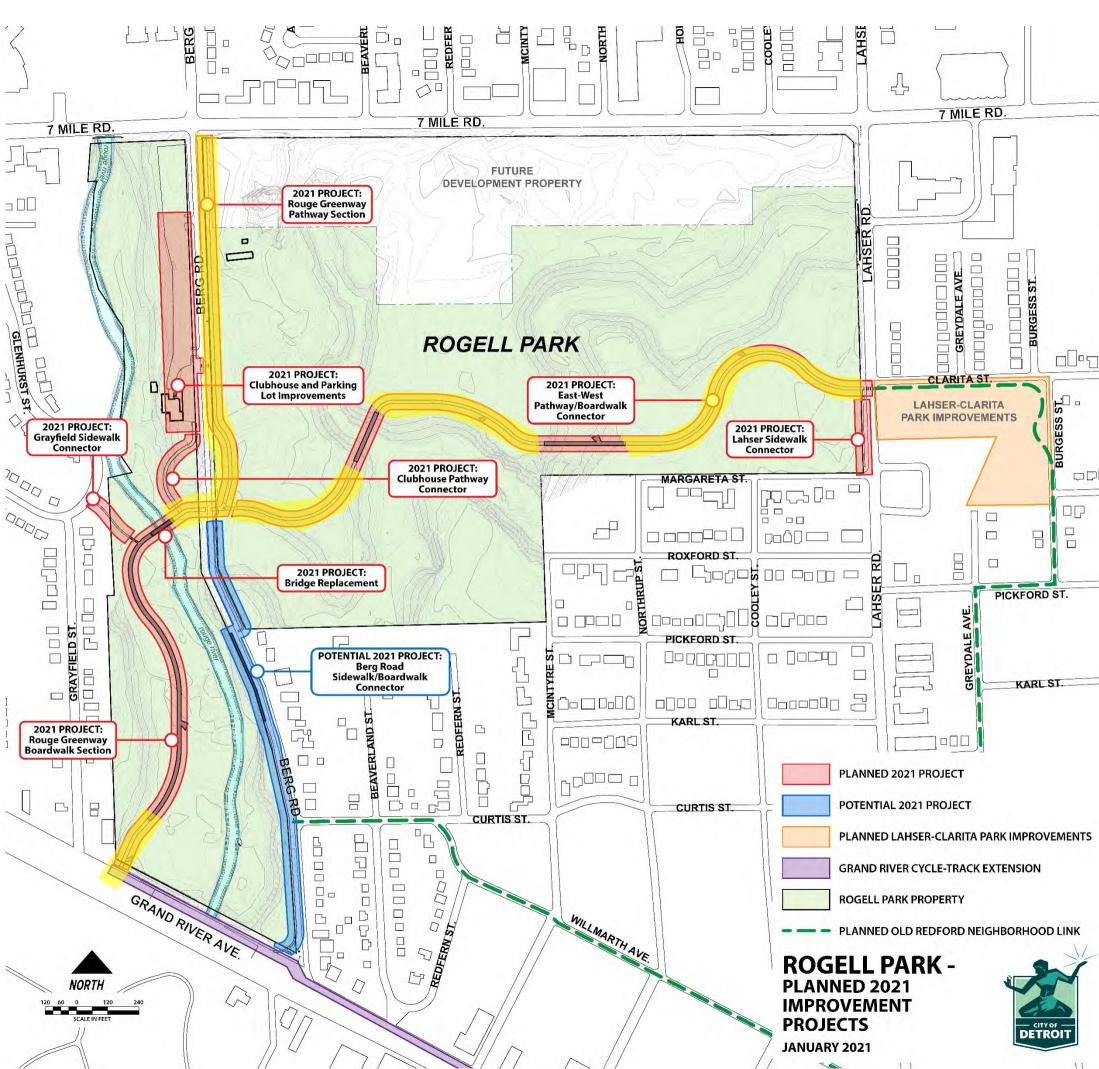
Section of 8' wide boardwalk on west side of Berg overlooking the Rouge River





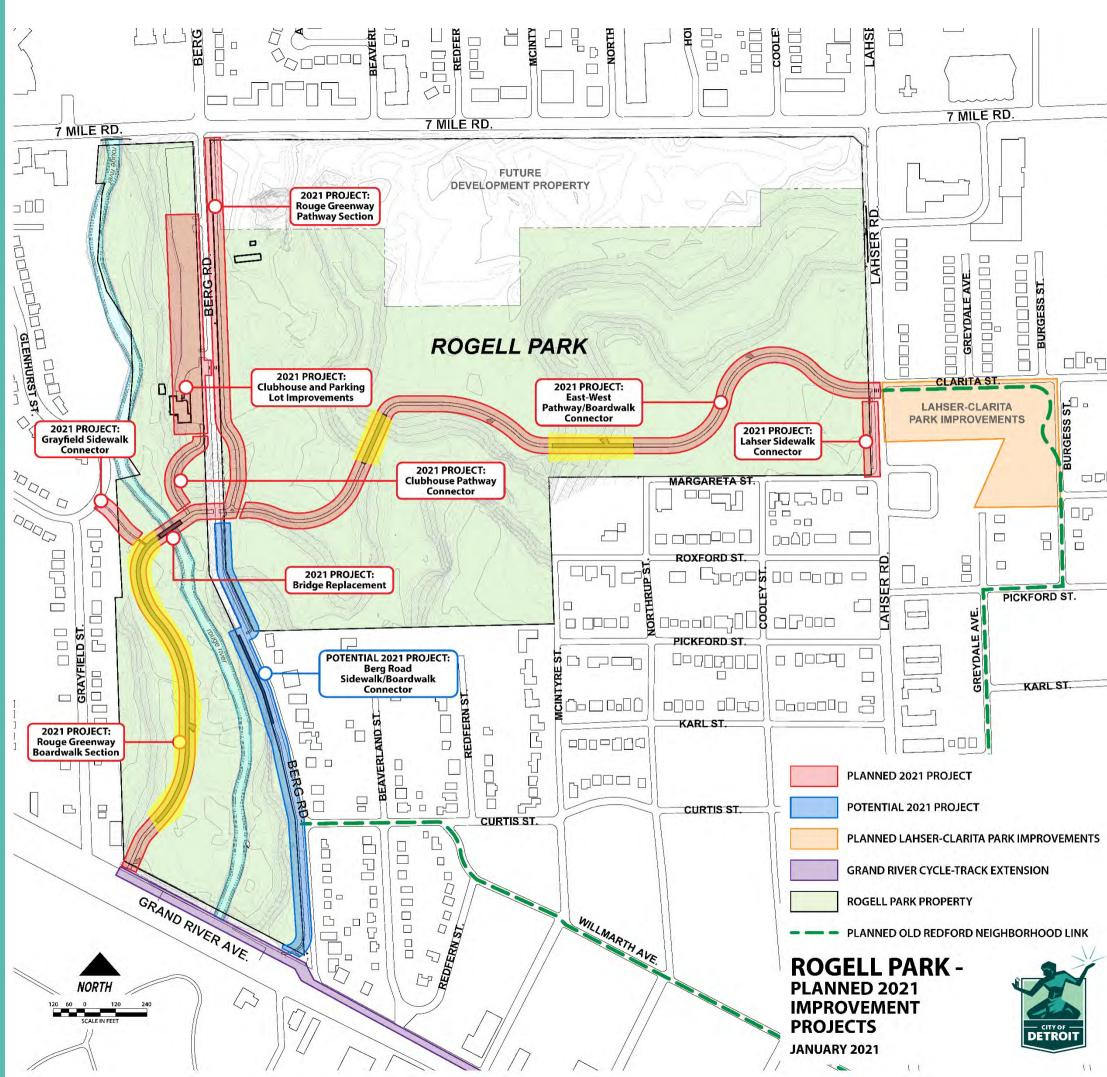
12' wide asphalt trail





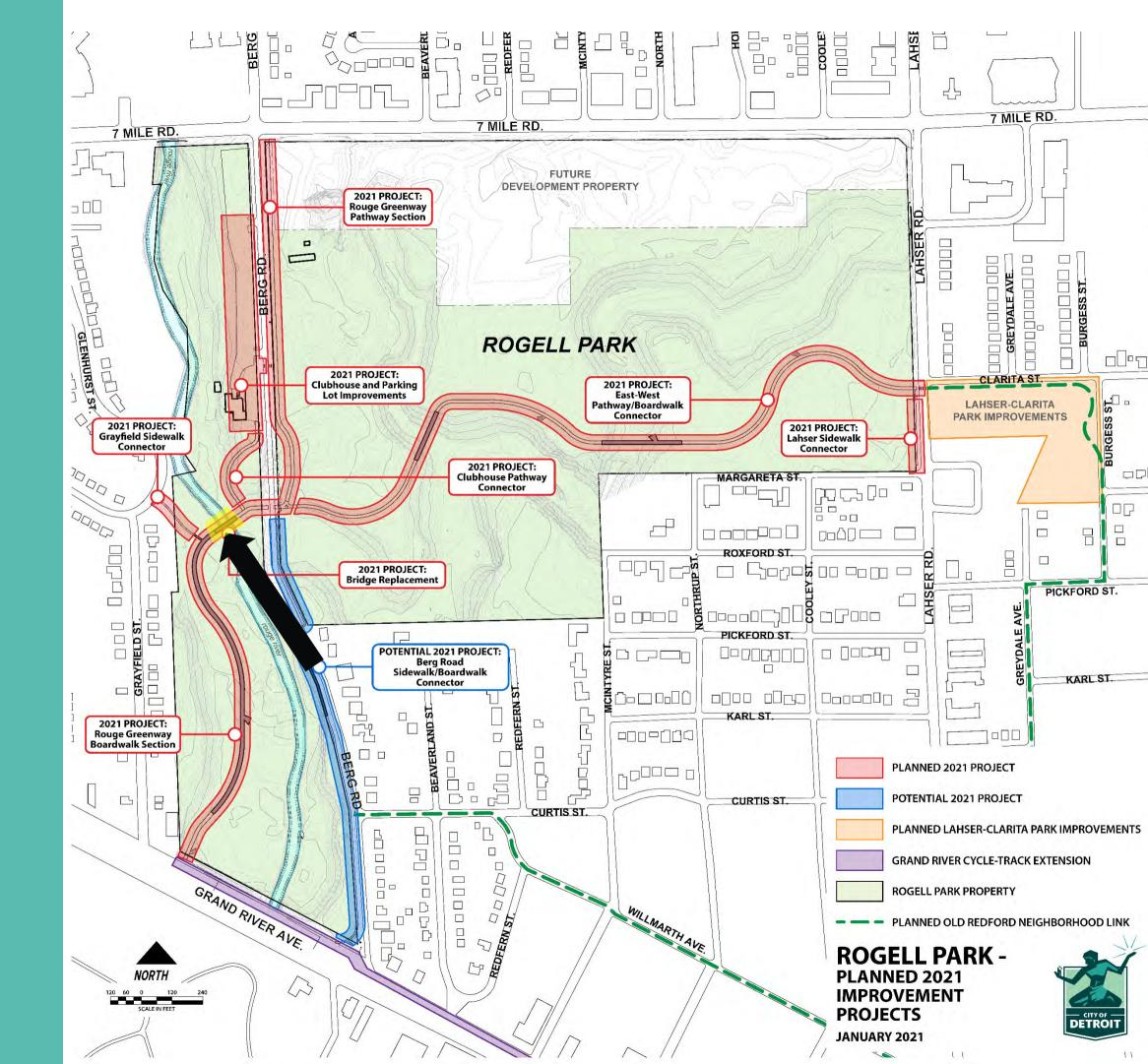
Three sections of 14' wide elevated boardwalk over/through ravines and wetlands






Bridge over Rouge River

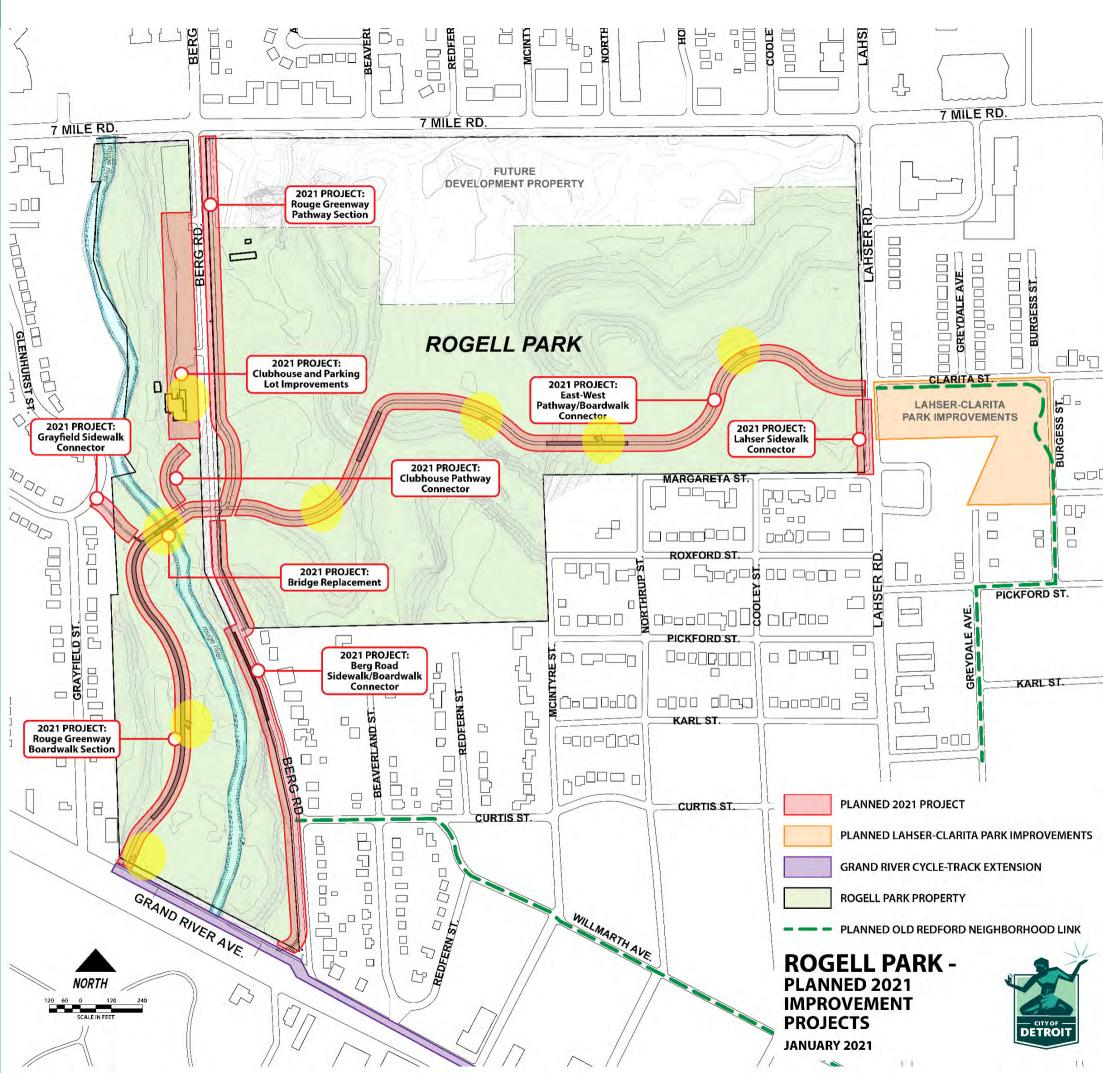




- Benches
- Boulders
- Trash Cans
- Tables

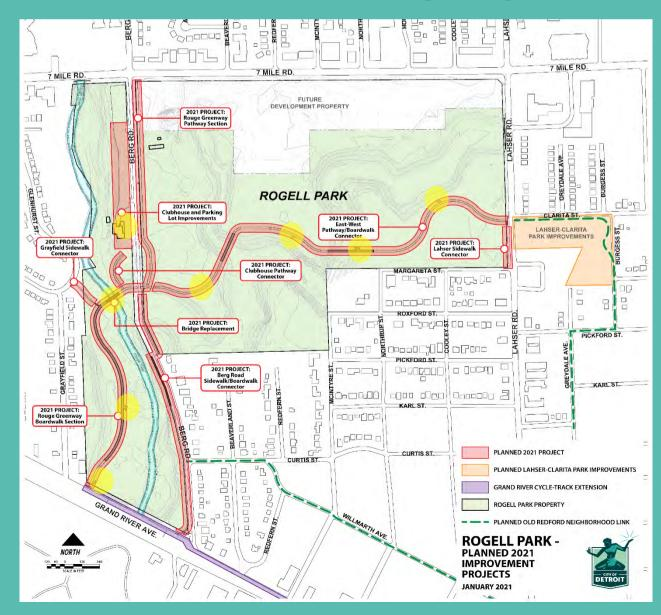
- Pavilions
- Art
- InterpretiveSignage






- Benches
- Boulders
- Tables

- Pavilions
- Art
- Trash Cans Educational
  - Signage

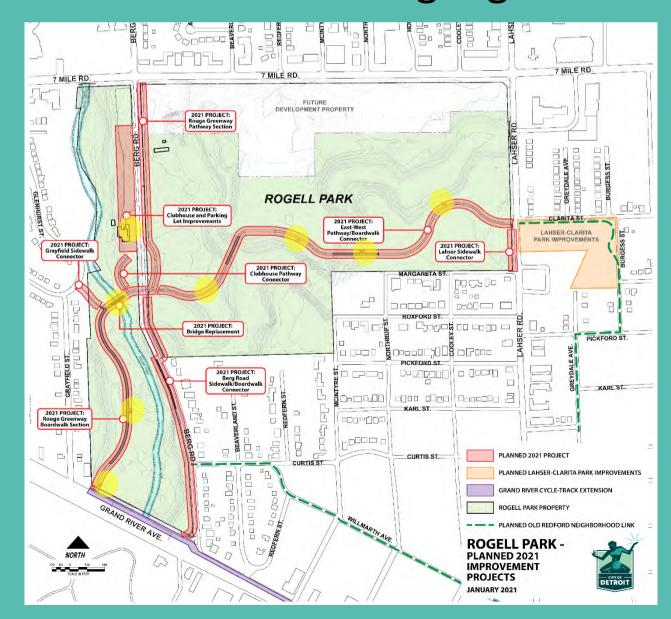






- Benches
- Boulders
- Trash Cans
- Tables

- Pavilions
- Art
- InterpretiveSignage





**Example Images** 



- Benches
- Boulders
- Tables

- Pavilions
- Art
- Trash CansInterpretive
  - Signage









## LIVE Polling Question #2



What are your priorities for these spaces? (Pick 2)

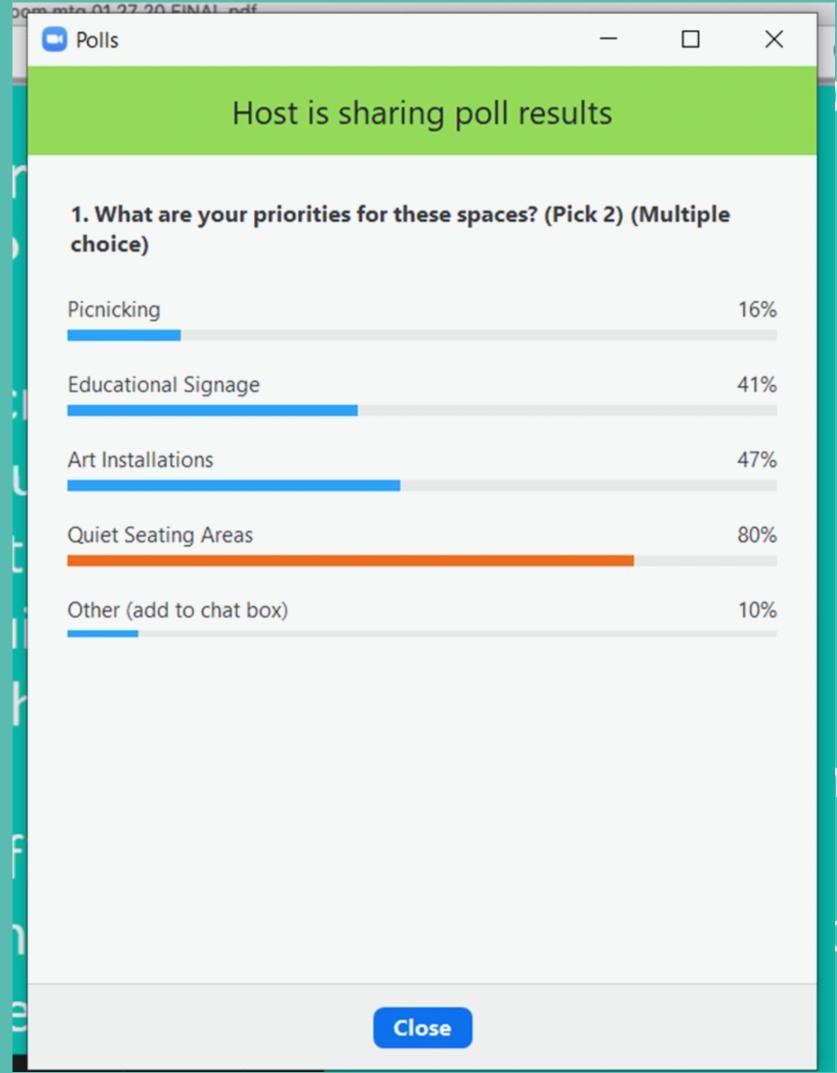
- 1. Picnicking
- 2. Educational Signage
- 3. Art Installations
- 4. Quiet Seating Areas
- 5. Other (add to chat box)

Specific concerns, questions or comments?

Please type in the chat box

# LIVE Polling Question #2





or these

is or

- Trail, Boardwalks and Bridges
- Clubhouse Area
- Fencing, Boulders and Bollards
- Vegetation Management
- Trees and Plantings
- Park Entrances





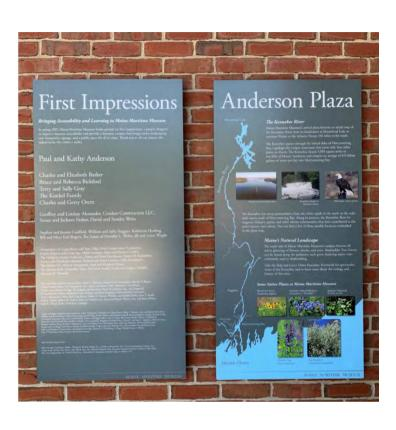


**Example Images** 





- Trail, Boardwalks and Bridges
- Clubhouse Area
- Fencing, Boulders and Bollards
- Vegetation Management
- Trees and Plantings
- Park Entrances
- Lighting



#### Focused work in 2021:

- Clean up in and around
- Secure the building
- Improve porch
- Add porch lighting
- Portable Restrooms



- Trail, Boardwalks and Bridges
- Clubhouse Area
- Fencing, Boulders and Bollards
- Vegetation Management
- Trees and Plantings
- Park Entrances
- Lighting








Example Images

- Trail, Boardwalks and Bridges
- Clubhouse Area
- Fencing, Boulders and Bollards
- Vegetation Management
- Trees and Plantings
- Park Entrances
- Lighting







- Trail, Boardwalks and Bridges
- Clubhouse Area
- Fencing, Boulders and Bollards
- Vegetation Management
- Trees and Plantings
- Park Entrances
- Lighting





#### 2021

- Trail, Boardwalks and Bridges
- Clubhouse Area
- Fencing, Boulders and Bollards
- Vegetation Management
- Trees and Plantings
- Park Entrances
- Lighting











**Example Images** 

- Trail, Boardwalks and Bridges
- Clubhouse Area
- Fencing, Boulders and Bollards
- Vegetation Management
- Trees and Plantings
- Park Entrances
- Lighting








#### Focused work in 2021:

- Clubhouse porch lighting
- Relamp parking lot light poles
- Study along Berg Rd

#### **Outdoor Opportunities**







#### Additional Outdoor Opportunities













## LIVE Polling Question #3



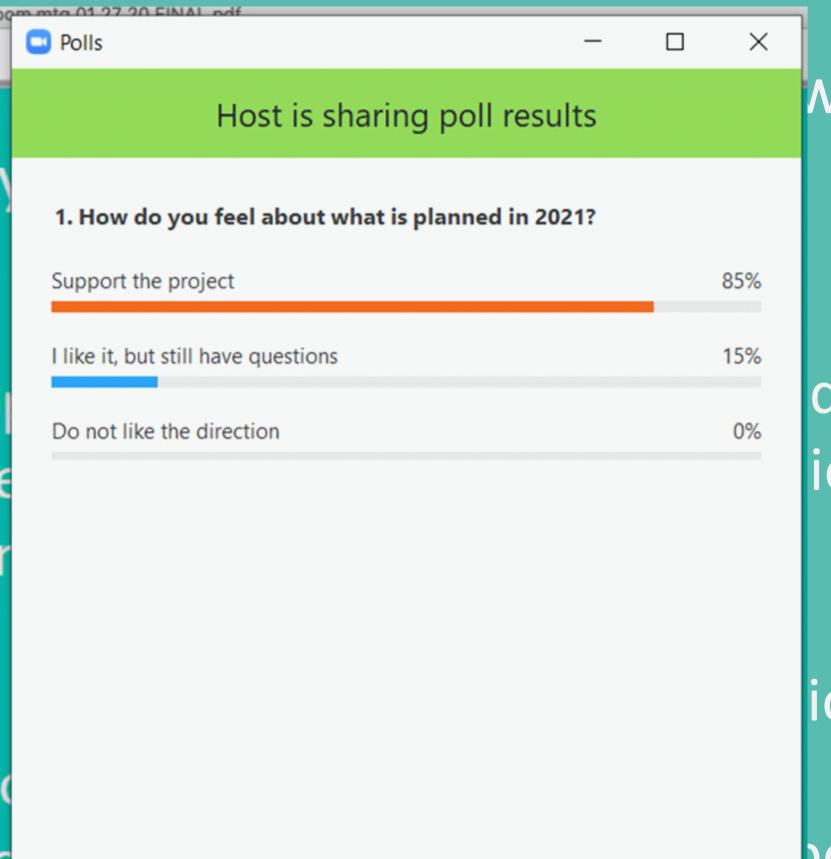
How do you feel about what is planned in 2021?

- 1. Support the project
- 2. I like it, but still have questions
- 3. Do not like the direction

Specific concerns, questions or comments?
Please type in the chat box

# LIVE Polling Question #3





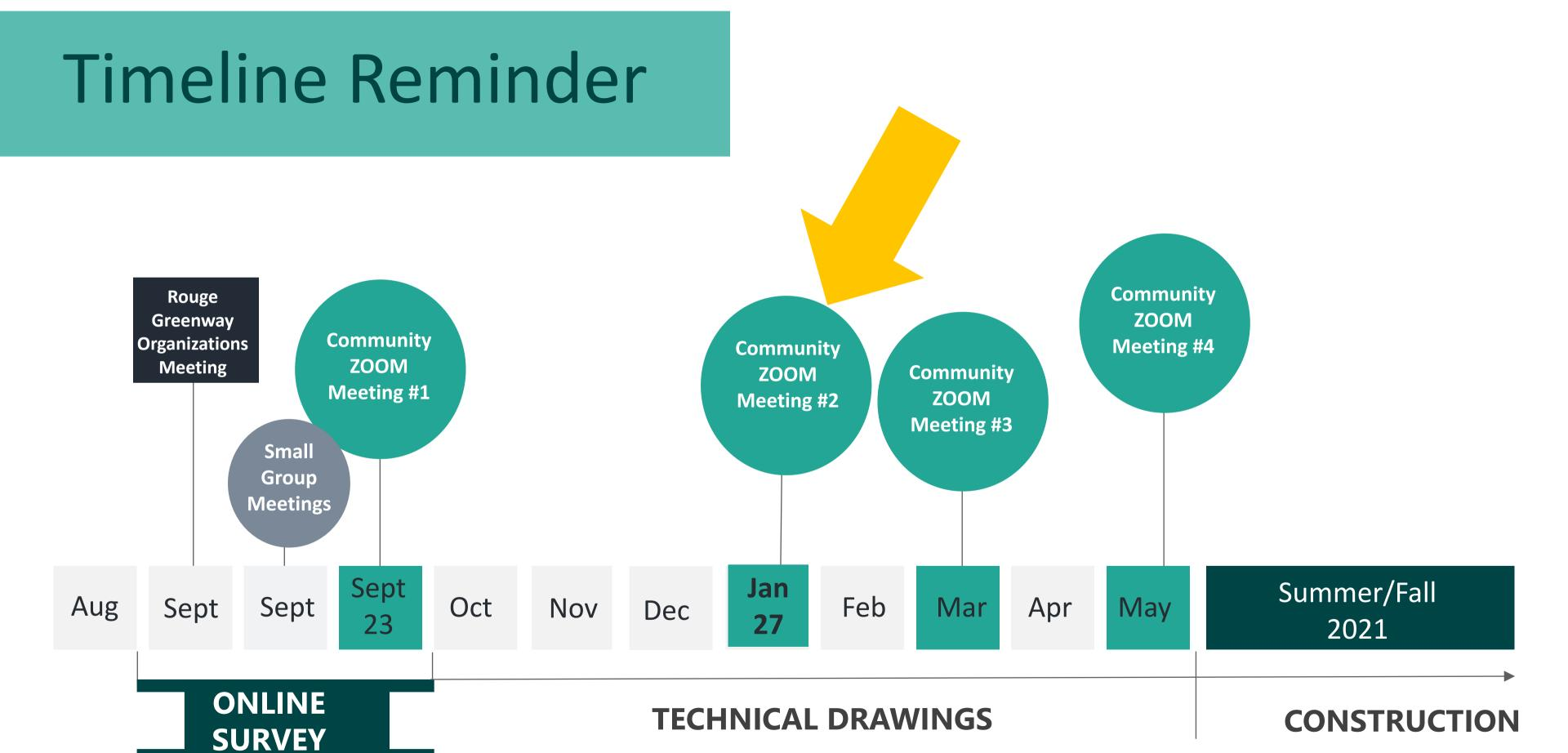
Close

what is

questions ion

ions or

DOX





### Stay Updated



Project Hotline: 313.687.4078



Email:

chaudhryf@detroitmi.gov



Website:

detroitmi.gov/rogell



