

How To Participate On ZOOM



CLICK ON 'RAISE HAND' SYMBOL in PARTICIPANTS BOX'
OR Type in the ZOOM WEBINAR CHAT BOX



PRESS *9 TO RAISE YOUR HAND



Recording of the meeting and slides will be available on the project website in a few days. detroitmi.gov/rogell





Jeff Klein, PLA, ASLA, CPSI

Deputy Chief of

Landscape Architecture

General Services
Department



Juliana Fulton

Park Planner

General Services
Department

Coordination between
Planning & Development
Department and the General
Services Department



Michele Flournoy

Urban Designer

Planning Department



Farhat Chaudhry

Landscape Designer

General Services
Department





MCINTOSH PORIS ASSOCIATES







A design team was hired in June 2020 to build upon the work completed in the past few years, further engage the community, and develop construction documents



Courtney Piotrowski, ASLA, PLA


Landscape Architect

livingLAB

Detroit Headquartered
Women-Owned
Design Firm

City Led Community Support







FOOD DISTRIBUTION

COVID RESOURCES

EMPLOYMENT

For info and resources visit detroitmi.gov
Or contact your District 1 Manager, Karla Williamson williamsonk@detroitmi.gov
or Kya Robertson robertsonkya@detroitmi.gov



District 1

60.7%

District 7

52.2%

© 2020 Mapbox © OpenStreetMap

All Neighborhoods Cumulative - Monday, September 14

Council

CIL	
ct	1

Belmont

District 2 59.2% District 3 50.4% District 4 47.5% District 5 42.8% District 6 43.3% District 5 42.8% District 6 A3.3%	Berg-Lahser	60.5%
	Brightmoor	39.0%
	Castle Rouge	63.1%
	Crary-St Marys	65.9%
	Eliza Howell	63.1%
	Evergreen Lahser 7-8	69.5%
	Evergreen-Outer Drive	70.9%
	Five Points	62.8%
	Grand River-St Marys	57.1%
	Grandmont	55.4%
	Grandmont #1	68.5%
	Greenfield-Grand River	73.7%
	Holcomb Community	48.4%
	Hubbell-Lyndon	47.5%
	Hubbell-Puritan	65.7%
	Miller Grove/McNichols-Evergreen	68.5%
	Minock Park	66.4%
	Mortenson	63.4%
	North Rosedale Park	80.6%
	O'Hair Park	69.2%
	Riverdale	44.9%
	Rosedale Park	80.8%
	Schoolcraft Southfield	52.5%
	Seven Mile-Rouge	57.6%
	The state of the second st	

58.4%



ONLINE: my2020census.gov

CALLING: (844) 330-2020 (English) (844) 468-2020 (Spanish)

OR

COMPLETE THE FORM THAT WAS MAILED TO YOUR HOME

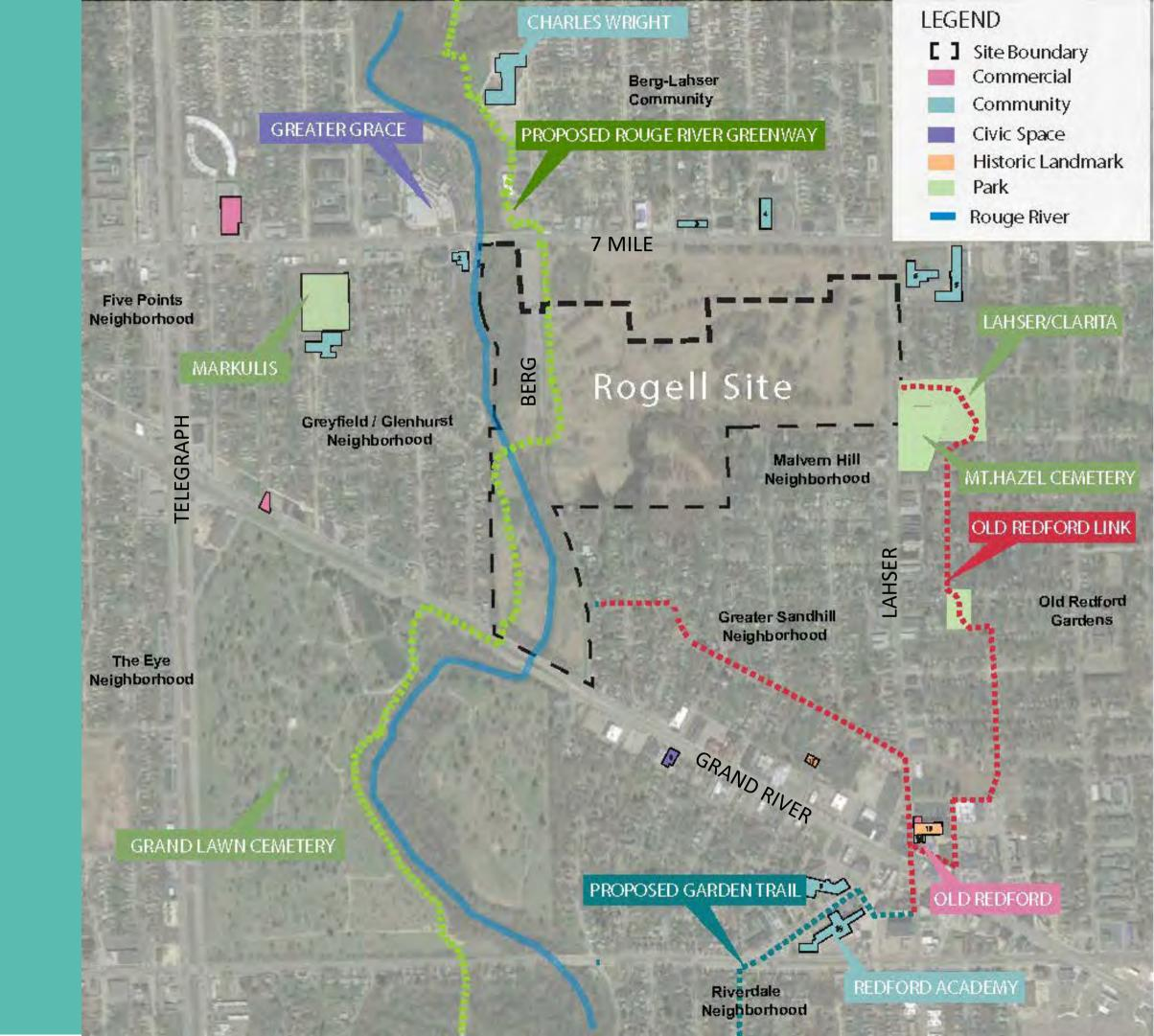
Census Kiosks nearby where you can complete your census form:

- Apollo Market (20250 W Seven Mile)
- Digimax (18461 W McNichols)

Agenda

- 1 BRIEF UPDATES ON NEARBY CITY PROJECTS
- 2 ROGELL HISTORY + BACKGROUND
- 3 PROJECT OVERVIEW
- VIRTUAL TOUR OF PROPERTY +
 PRELIMINARY PLANS FOR 2021
- 5 HOW TO STAY INVOLVED
- 6 GATHER FEEDBACK AND QUESTIONS

Location Map









Strategic Neighborhood Fund









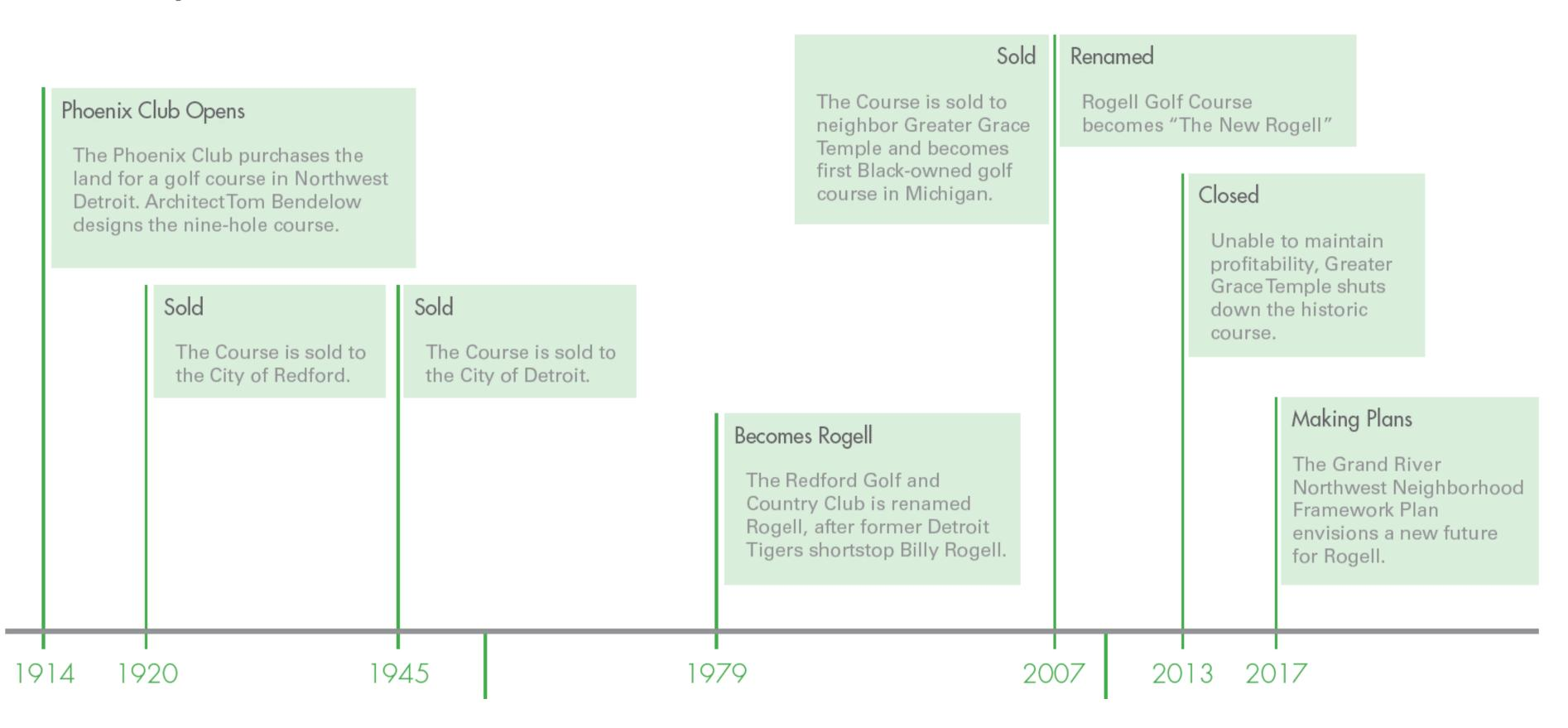


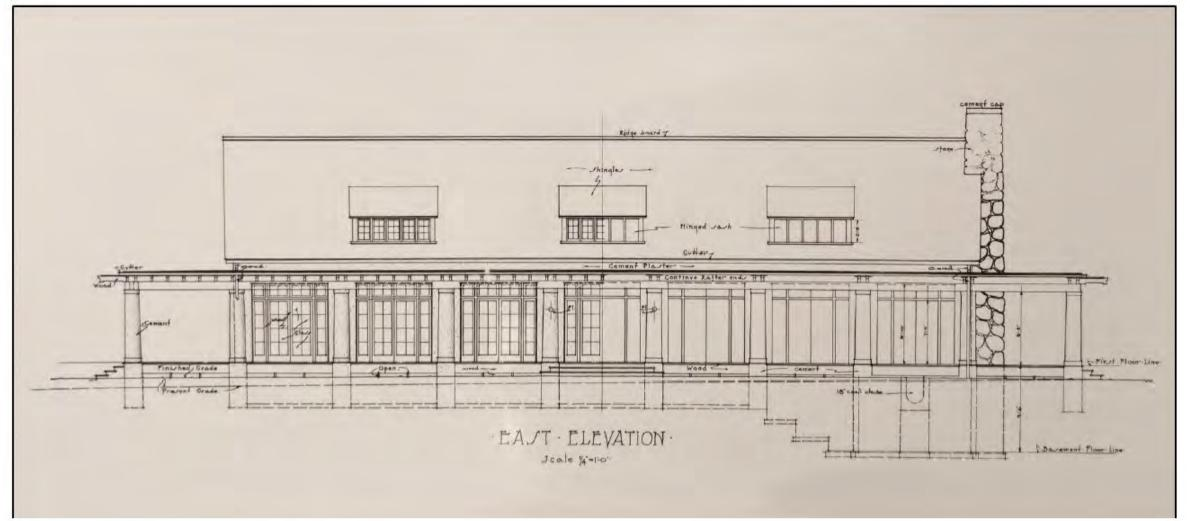


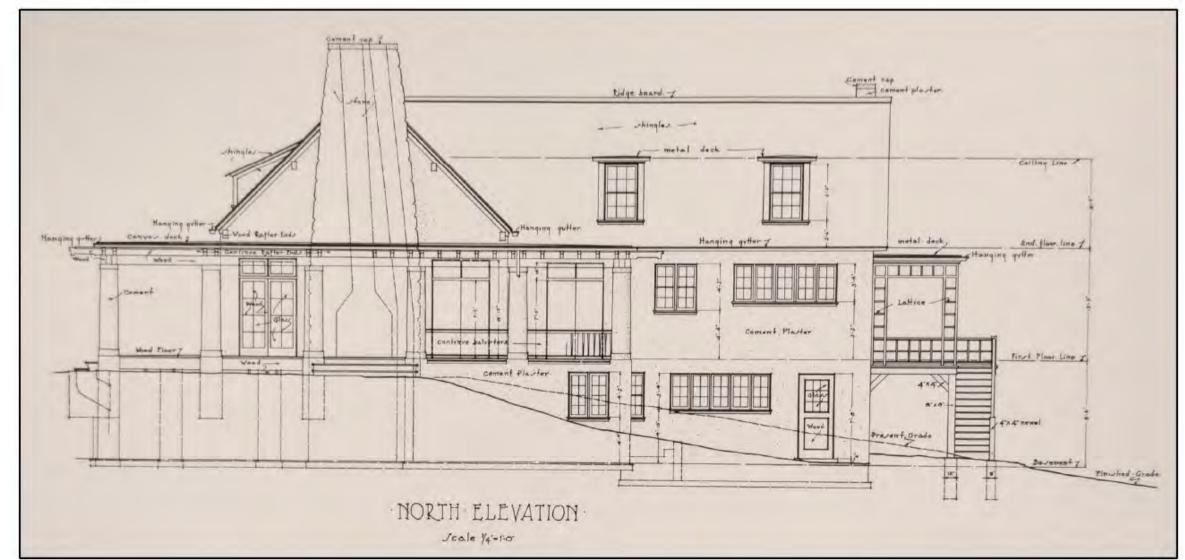


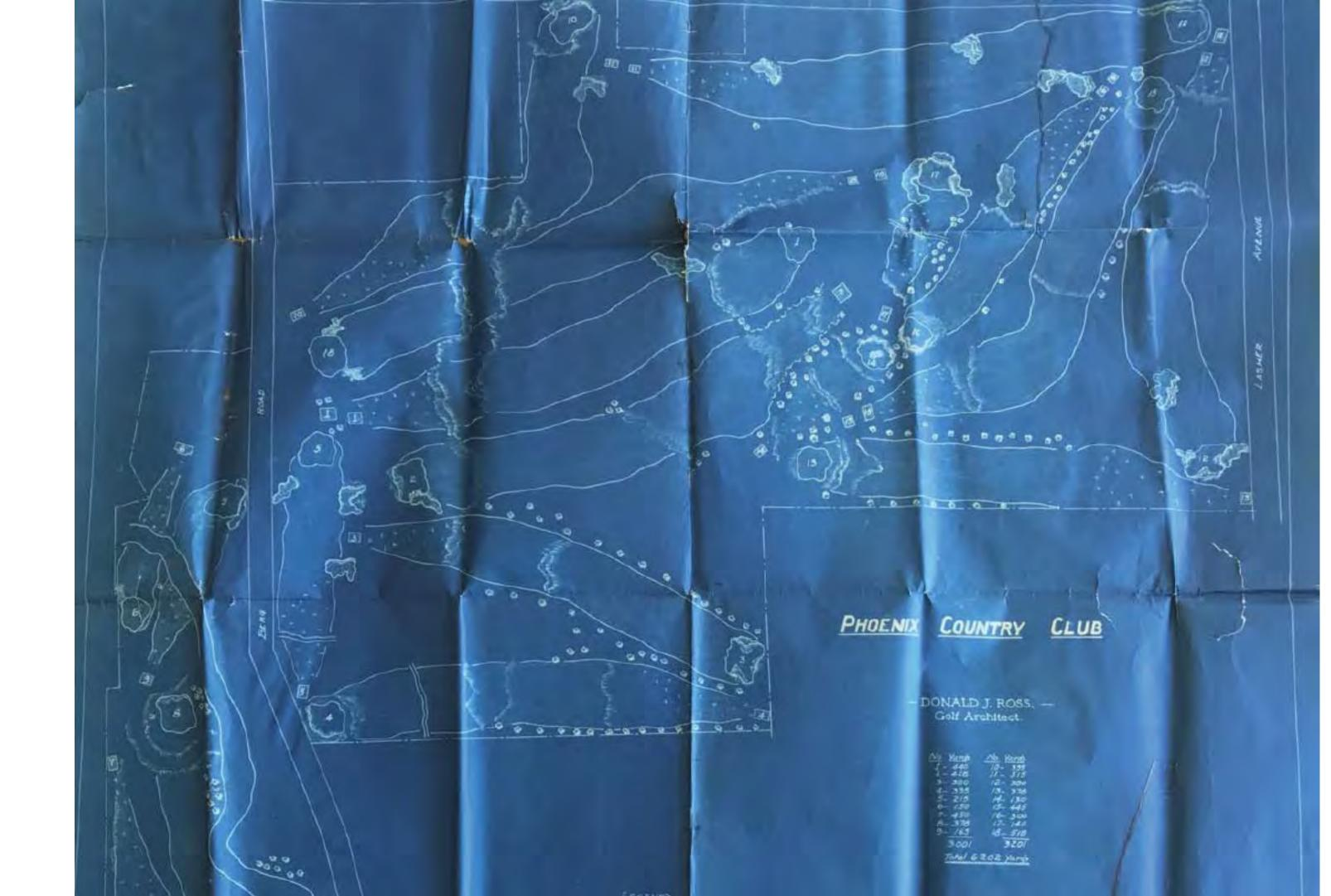


Site History











1927-1981

Edgewater Park 1950's



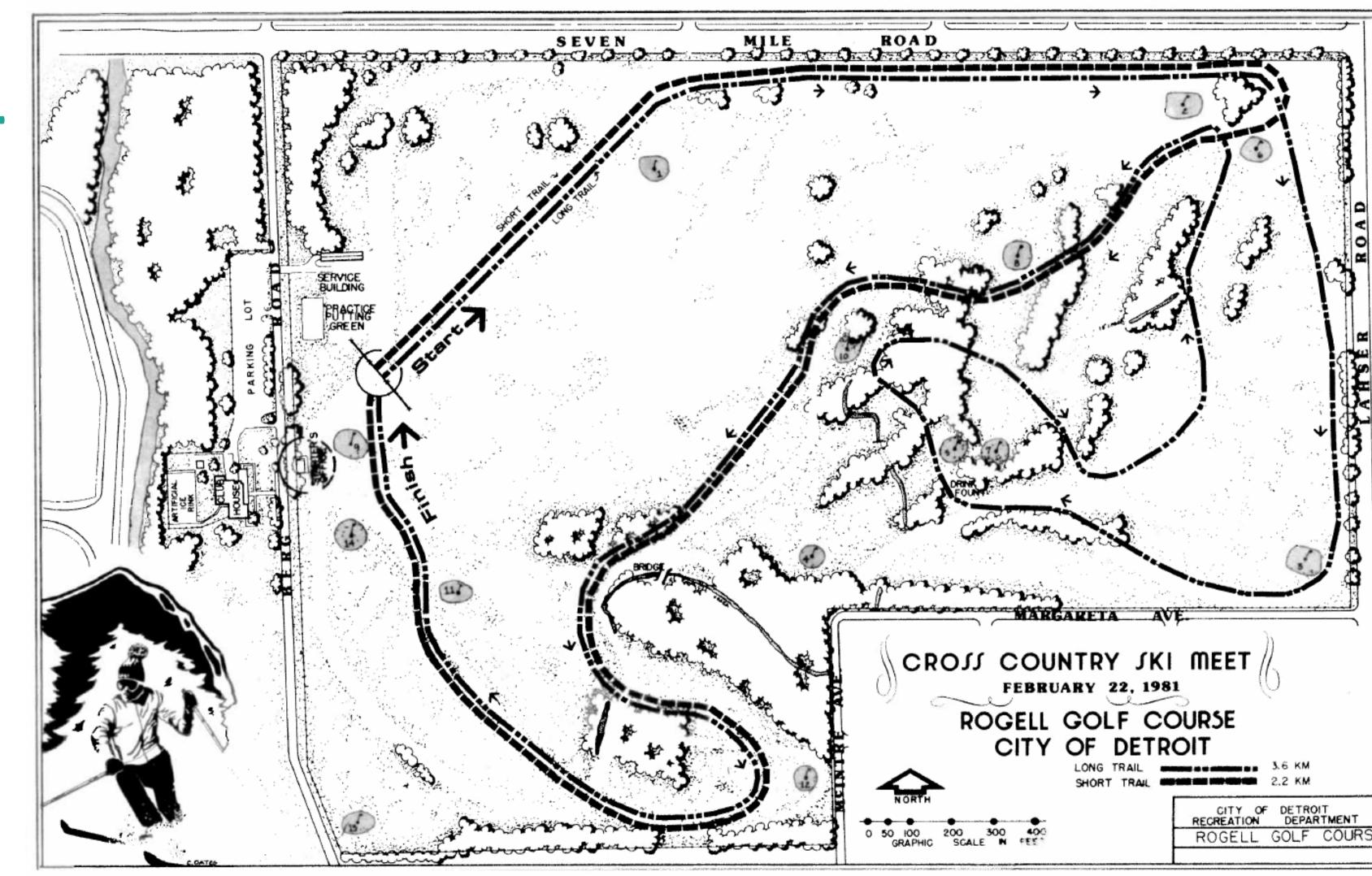












LIVE Polling Question #1



Have you visited the Rogell property in the past?

- 1. YES
- 2. NO
- 3. NOT SURE

Please share your experience in the chat box or email chaudhryf@detroitmi.gov

Framework Plan

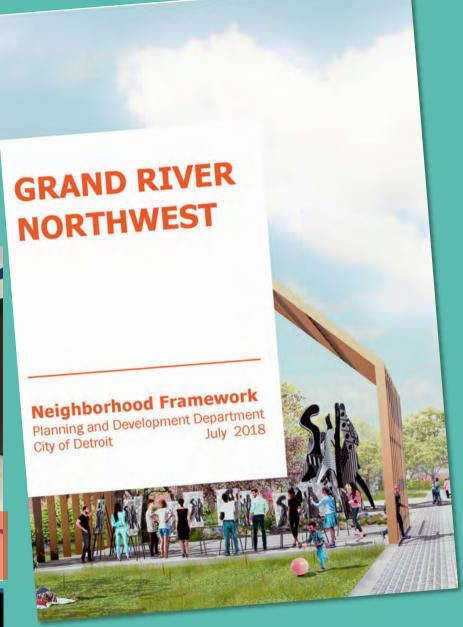
2018











5 Large Public Mtgs

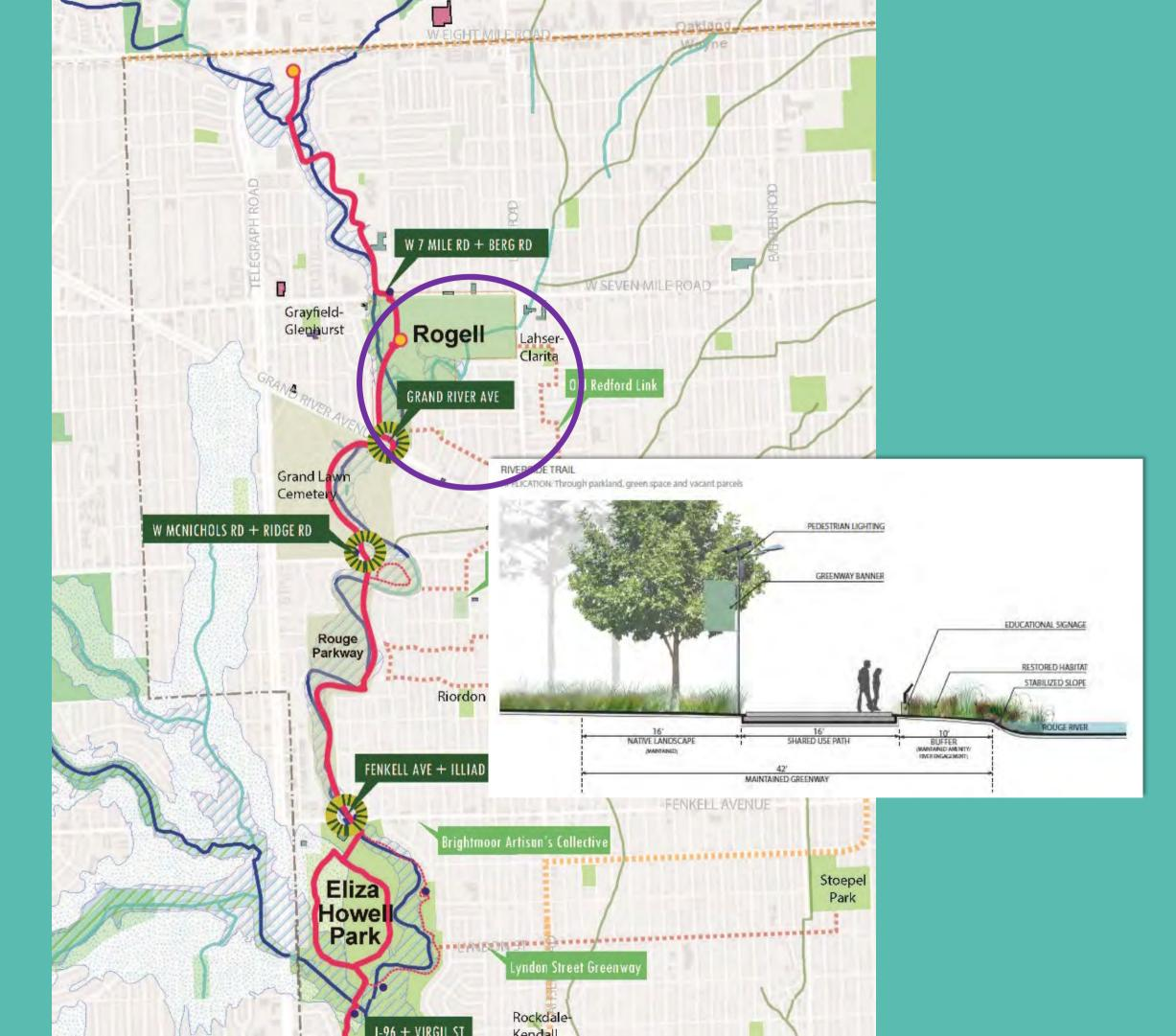
30+ Focus Group Mtgs

400+ Residents

Proposed Rouge Greenway Trail

2018 Study

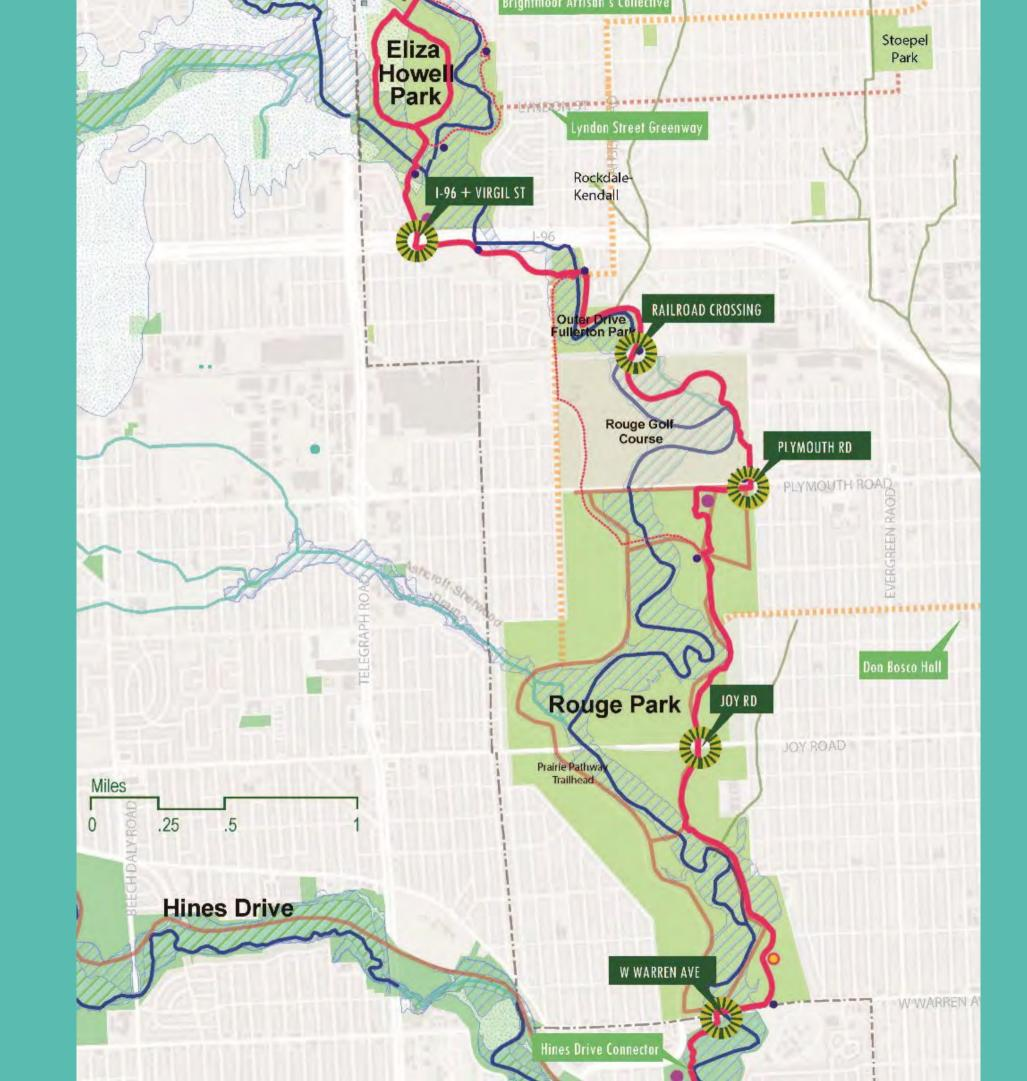
12 Miles7 City Parks



Proposed Rouge Greenway Trail

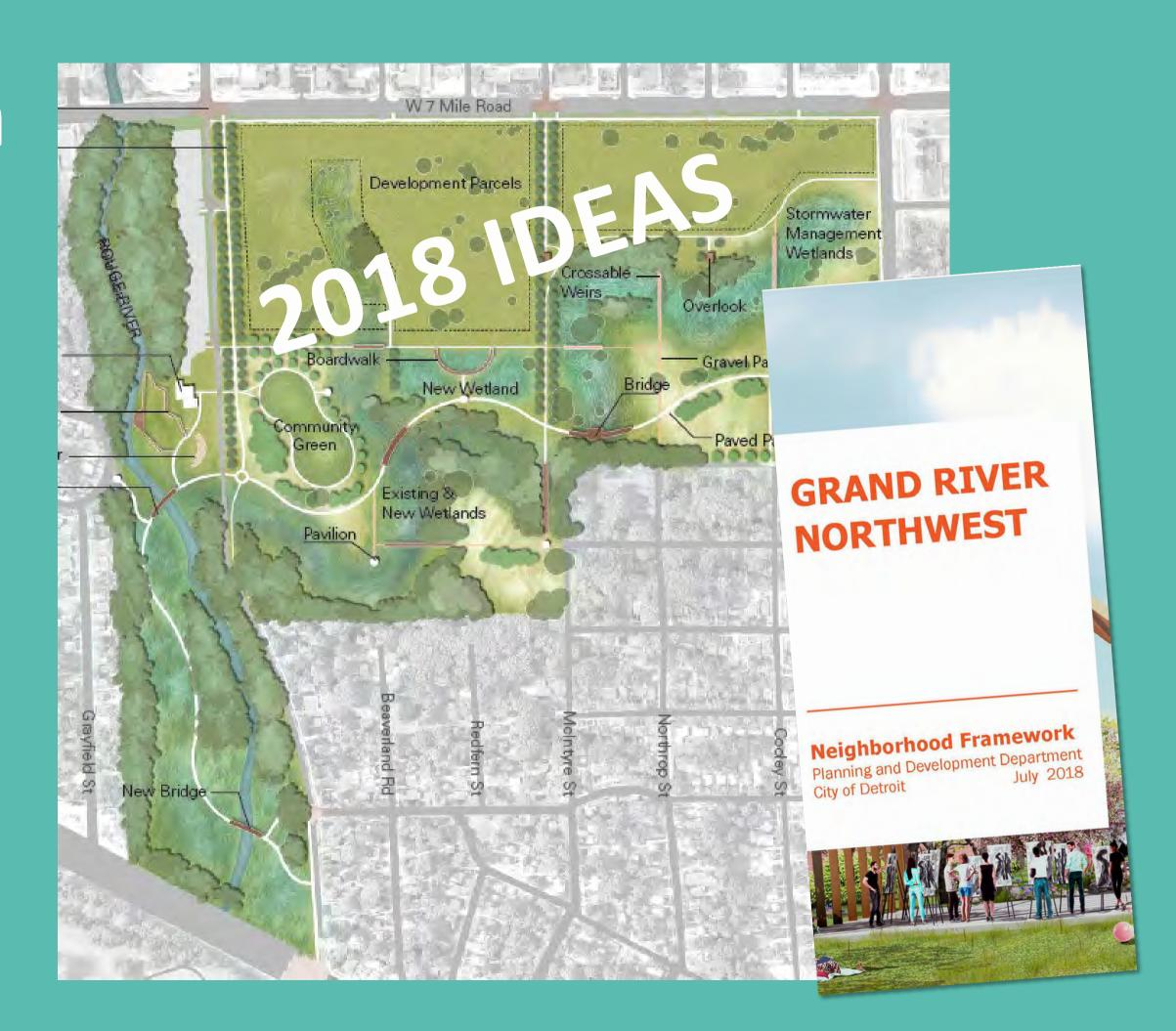
2018 Study

12 Miles7 City Parks



Framework Plan 2018

- Connect residents into and through the passive space
- Rouge Greenway
- Development parcels along7 Mile Road
- Nature education
- Possible storm water management in future



WHAT WE'VE HEARD ABOUT ROGELL SO FAR

Programming

- Rogell has historically been an important place in the community for uses other than golf, including seasonal programming and activities.
- Strong support for naturalized park with access to educational opportunities around new or preserved habitat such as wetlands

Access

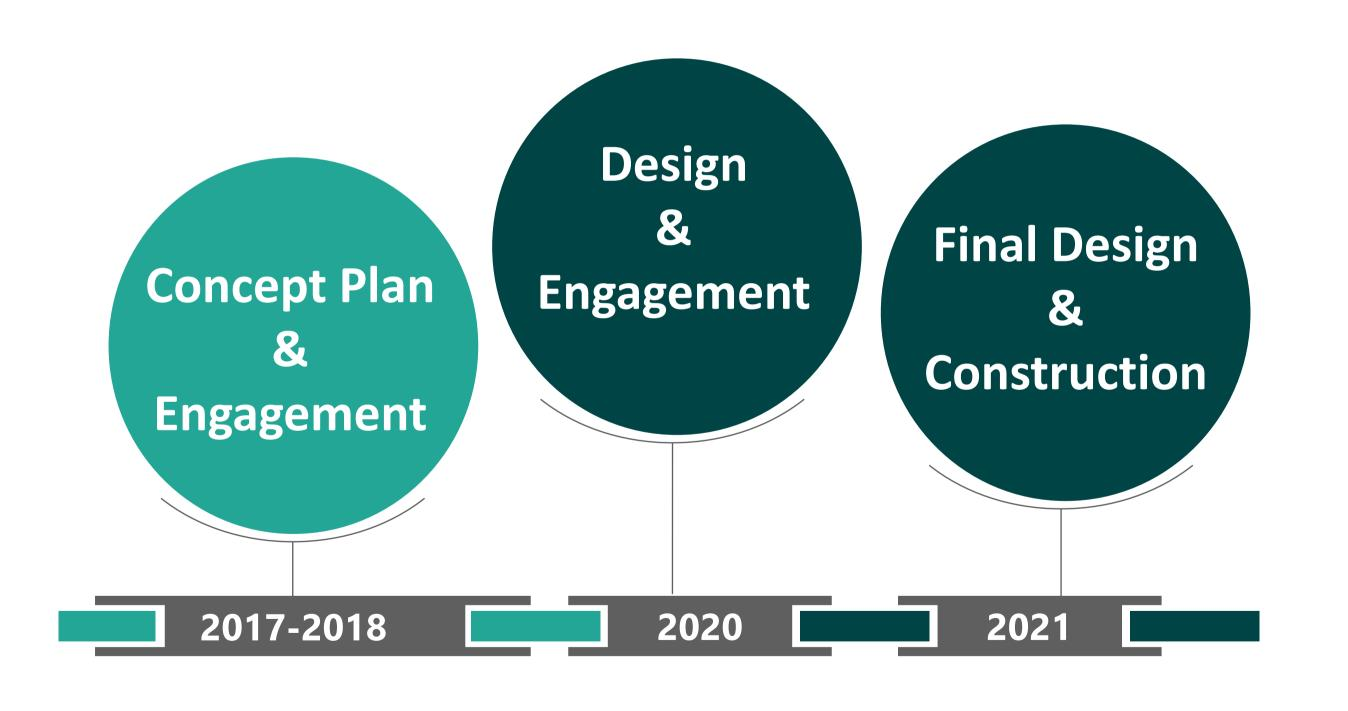
- Neighborhood entrances need to be designed intentionally with special attention to limit undesired activity (including parking, loitering, etc...)
- Concerns raised about entrance on Lahser encouraging parking that could have negative traffic implications
- Addressing pedestrian safety, speeding and dumping on Berg Road are a priority

Design

Residents are specifically concerned about landscape maintenance along neighborhood edges, including maintaining fencing adjacent to residential parcels providing a clean appearance along 7 Mile, Lahser and Grand River



Budget & Timeline

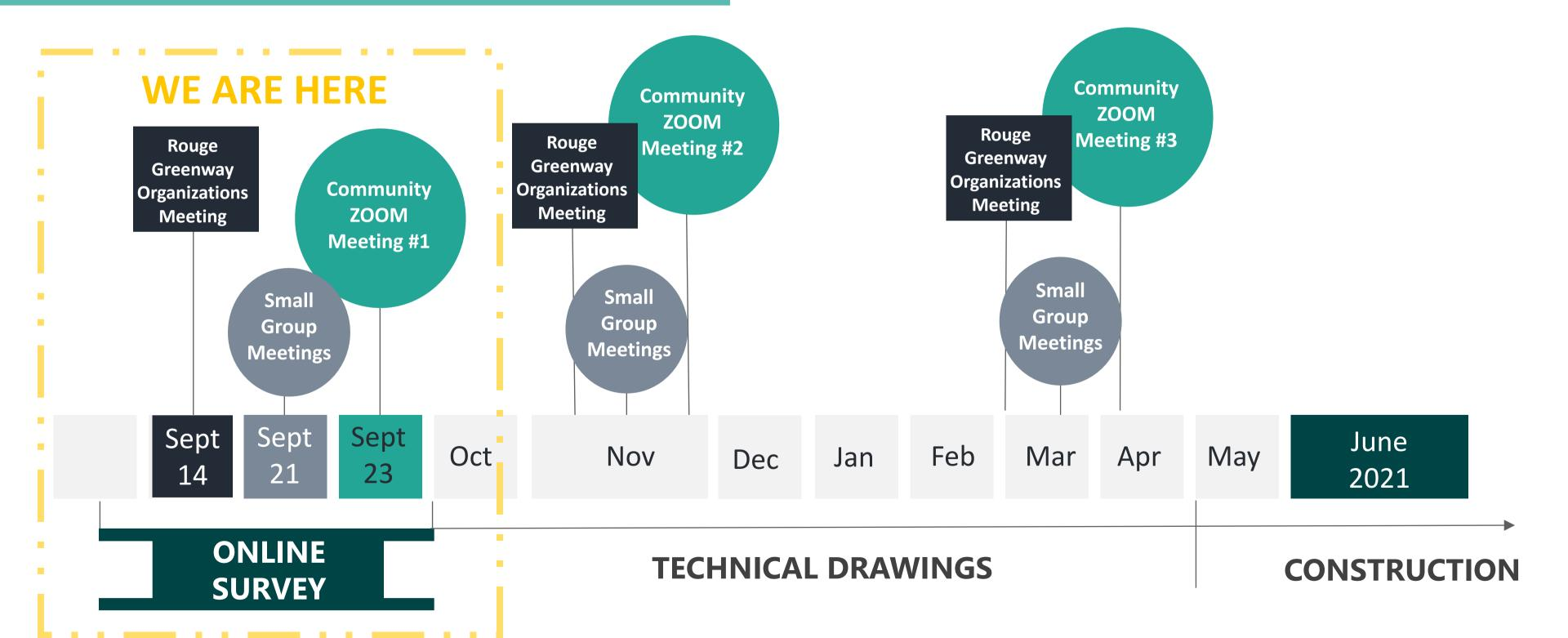


\$3.6 Million

Strategic
Neighborhood
Fund

Park Implementation Project

Engagement Plan



What We've Been Working On

- Purchased in late 2018
- Fencing improvements and resurfaced Berg Rd. in 2019
- Design team walked the park
- Additional research and assessments of clubhouse





portion of the fieldstone chimney and vertically oriented crack

dations pertain to the stone chimney:

commended to be repointed where cracked. Mortar used for r have similar physical and mechanical properties as the exist nance and appearance.

ndation and cap could not be assessed. If rehabilitated, SME sessed.

lition of the chimney is recommended to be cleaned/serviced contractor.



TAKE A SURVEY

The City has developed a short survey to gather additional input about your priorities and concerns for Rogell Park. The survey will be open until the en of Southerhope.

Go to detroitmi.gov/rogell to complete the survey And tell your neighbors to do the same!

If you need assistance completing the survey, call 313,687,4078 and we'll have someone help you fill it out.

VIRTUAL COMMUNITY MEETING SEPTEMBER 23RD 6:30-8:00

Join us via Zoom or your phone to hear an update from the City and design team about Phase One plans for Rogell Park, project schedule, provide input, and ask questions. Details at detroitmi.gov/rogell.

https://cityofdetroit.zoom.us/j/95242223810 or call into the meeting at 1-301-715-8592 ■ The City pur fencing imp

Framework Pl identified to b Park Masterpl

Phase One is

and to the par

 City hired a to discuss t masterplan

> Design team survey and i opportunitie

 Developed p to present t

 Completed a future decis

If you have any qu want to provide in































The design for Rogell Park may include overlooks, resting places, or other amenities along the park pathways. In what areas would you prioritize locating these? (choose all that apply)

- 1. Near the old clubhouse
- 2. Near the river
- 3. In wooded areas
- 4. Upland viewpoints
- 5. Near wetlands
- 6. Close to neighborhood entries
- 7. Something Else? Please type in chat box



Direction for the Clubhouse (2021)

- City does not currently have funding for significant renovations or programming
- Intention to preserve the most historic elements if possible
- Focused work in 2021 to clean up and secure the clubhouse







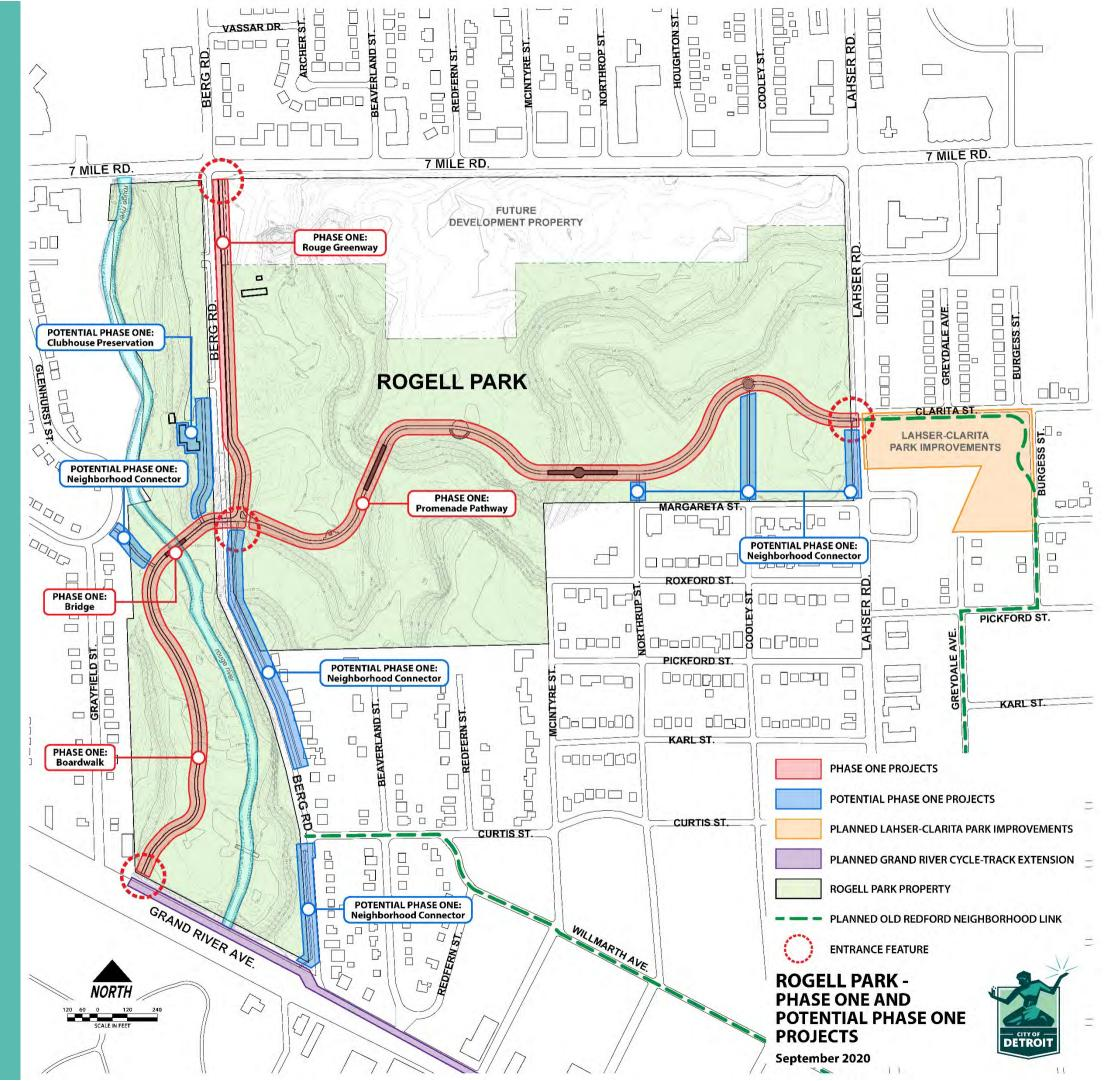
2021 Improvements

- Connecting neighborhoods into and through the park with a series of trails, bridges, and sidewalks
- Building a section of the Rouge
 Greenway through Rogell Park
- Signage, plantings, overlooks, and benches




What's Different From 2018 concept

- No development site on Lahser
- Development site along 7 Mile reduced to 22 acres
- DWSD Stormwater project not confirmed. Could be integrated in the future
- Greenway connection shifted from Berg Rd to West side of Rouge directly to Grand River
- Community Green to be included in a future phase (Funding and align with clubhouse programming)



Park Circulation

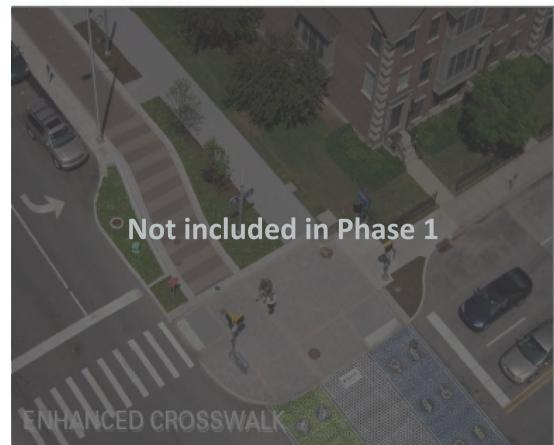






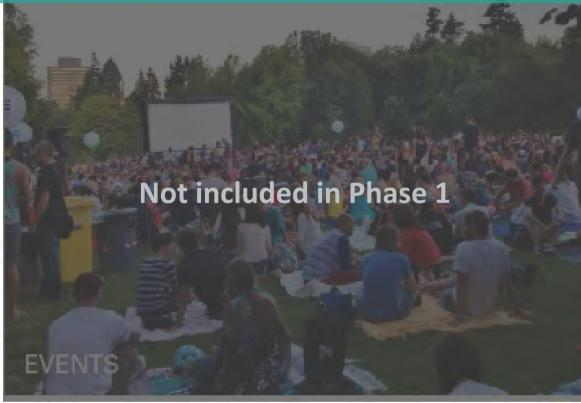




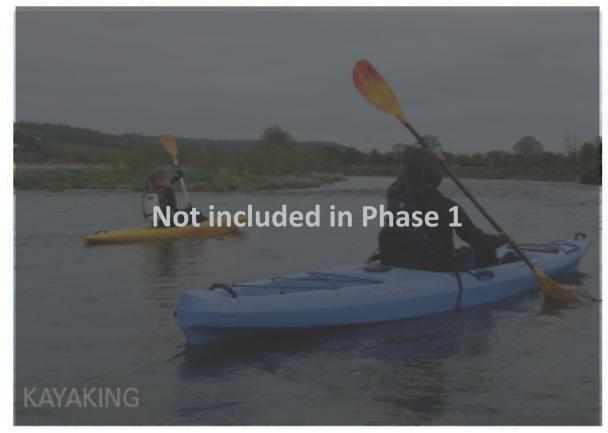


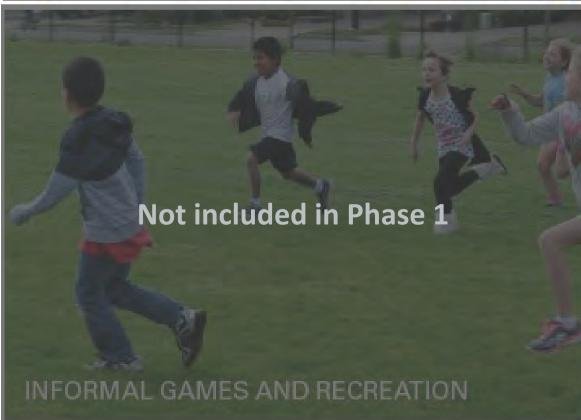
Outdoor Programming Priorities













Additional Outdoor Opportunities













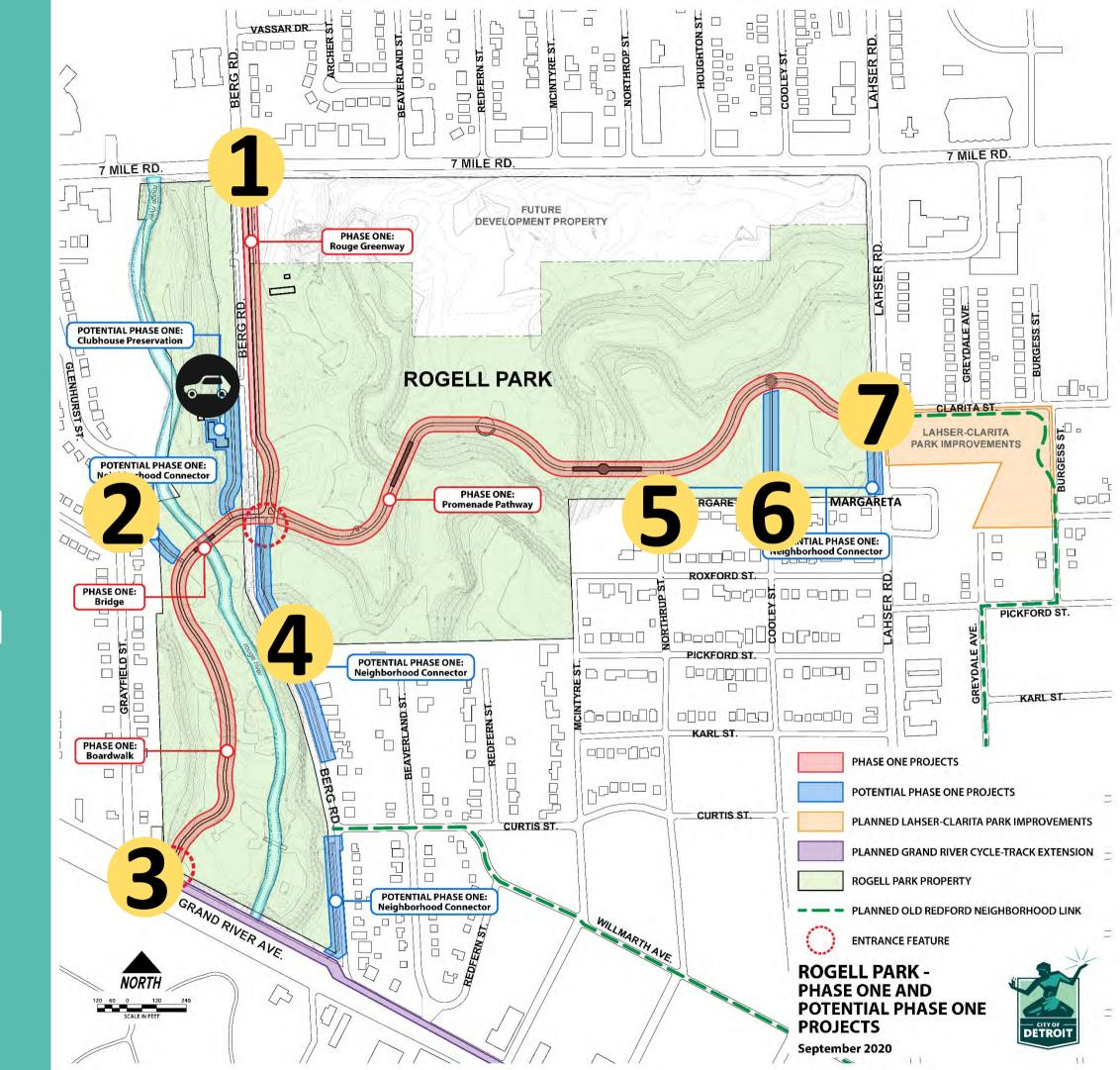


Once Rogell Park is open, how are you most likely to get to the park?

- 1. Car
- 2. Walk
- 3. Bus
- 4. Bike
- 5. Don't think I'll Visit the Park




If walking or biking, which entrance do you think you would you use the most?



Examples of What The Rouge Greenway Could Look Like









What the
East/West
Promenade
Pathway Could
Look Like










What Neighborhood Sidewalk Connections Could Look Like










Examples of What Signs Could Look Like












Examples of What Pavilions or Overlooks Could Look Like















Which activities might you do in Rogell Park? (pick all that apply)

- 1. Socializing
- 2. Exercising
- 3. Playing
- 4. Walking/Biking/Running
- 5. Meditation/Yoga
- 6. Relaxing in Nature
- 7. Wildlife Viewing
- 8. Weddings/Event Space
- 9. Cultural Programming
- 10. View Art Installations

Something Else? Please type in chat box



What are your top priorities for Rogell Park? (choose three)

- 1. Nature trails
- 2. Multi-use trails
- 3. Neighborhood Connections
- 4. Lighting
- 5. Seating
- 6. Bathrooms
- 7. Event Space and Concessions
- 8. Shade/Shelters
- 9. Educational/Directional Signs
- 10. Arts & Culture Installations

Something Else? Please type in chat box



Please Take The Survey!

detroitmi.gov/rogell



Complete the survey and be entered to win a \$50 gift card to your choice of a business in the planning area.



Rogell Community Survey - Sept 2020

Rogell Park is the newest park acquisition for City of Detroit park system. The park is 98 acres of the former 120 acre Rogell Golf Course, located at 18600 Berg Road. As part of the Grand River - Northwest Neighborhood Framework Plan, the site was identified to become a new park. In 2018 the Rogell Park Masterplan was completed, and it outlined near-term and long-term goals. The park's size, location, natural features and local community input during the Masterplan process set the vision to establish a nature park with walking and biking paths, scenic vistas, and opportunities for ecological education and experience, with a priority on accessibility and safety.

This year, the Parks and the Recreation Division will engage with residents to define the design for the first phase of improvements. We want to know what amenities would best serve the families that will use the park. Your responses to this survey will provide valuable feedback that is will used to make this park unique to your community.

This survey on average takes approximately ten to fifteen minutes.

* Required

Email address *

Your email

Stay Updated



Project Hotline: 313.687.4078



Email:

chaudhryf@detroitmi.gov



Website:

detroitmi.gov/rogell



