



PROJECT OVERVIEW

LINK PROJECT GOALS



STABILIZE

TAKE STEPS TOWARDS
A BLIGHT-FREE
NEIGHBORHOOD



SUPPORT

SUPPORT EXISTING AND NEW BUSINESSES



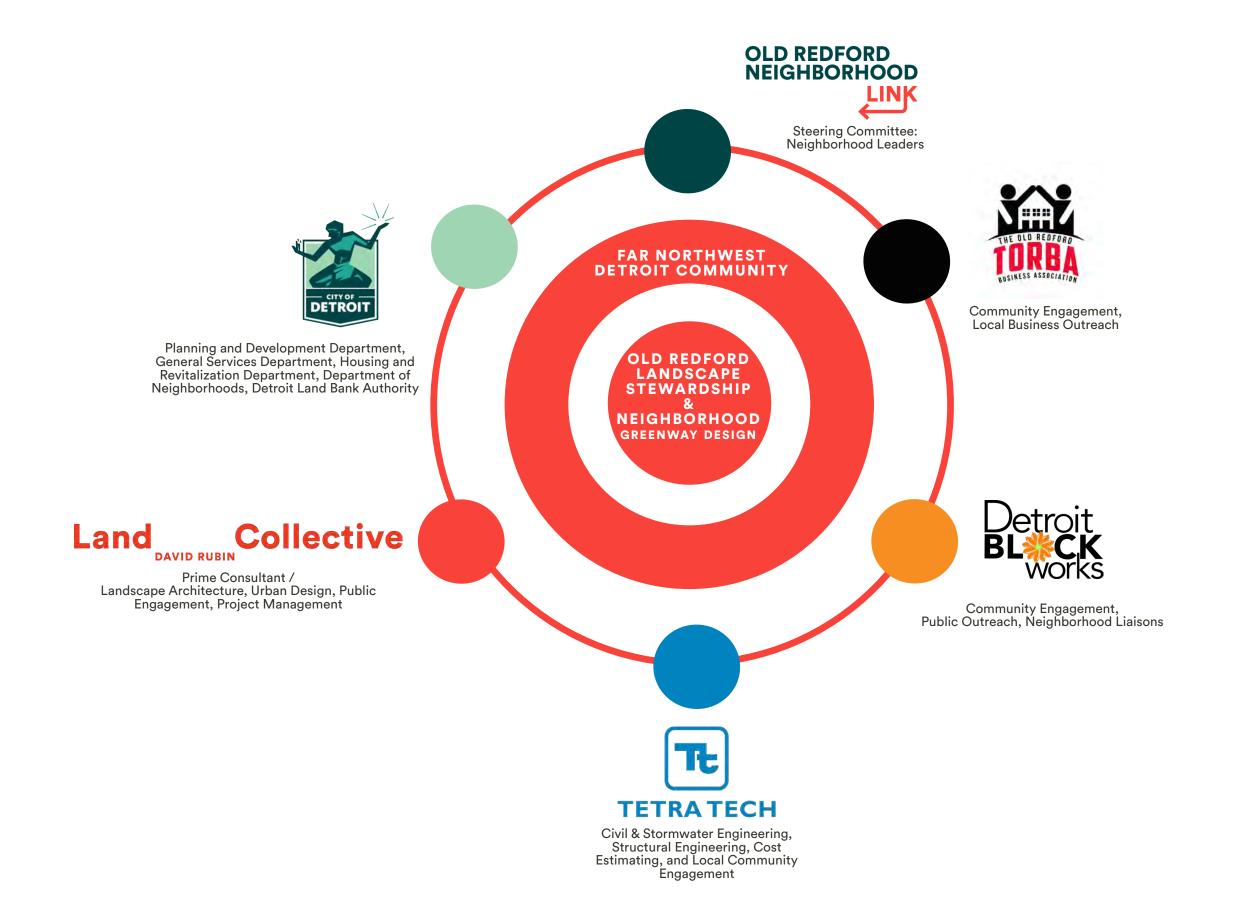
CONNECT

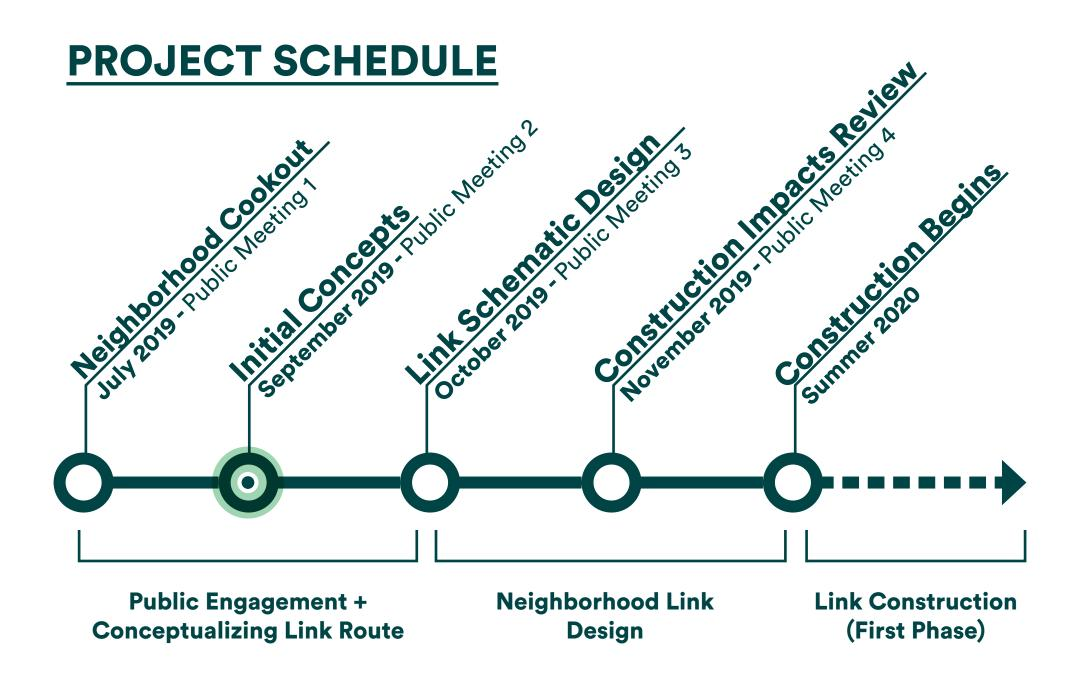
IMPROVE NEIGHBORHOOD
CONNECTIVITY TO
EXISTING ASSETS



CELEBRATE

CELEBRATE LOCAL ARTS
AND CULTURE





OLD REDFORD UPDATES

Parks & Open Space

- Rogell Park Development
- MSU Extension Houghton

Streetscape

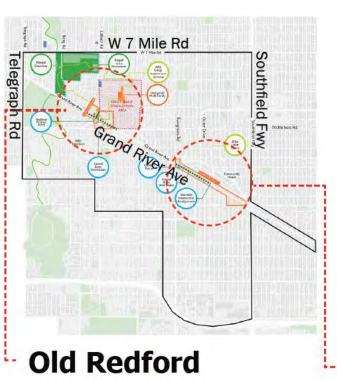
Grand River Avenue

Single Family Stabilization

- 15 houses under rehab
- 9 houses completed

Commercial / Retail

- Design Center in a Box
- Obama Building Rehab



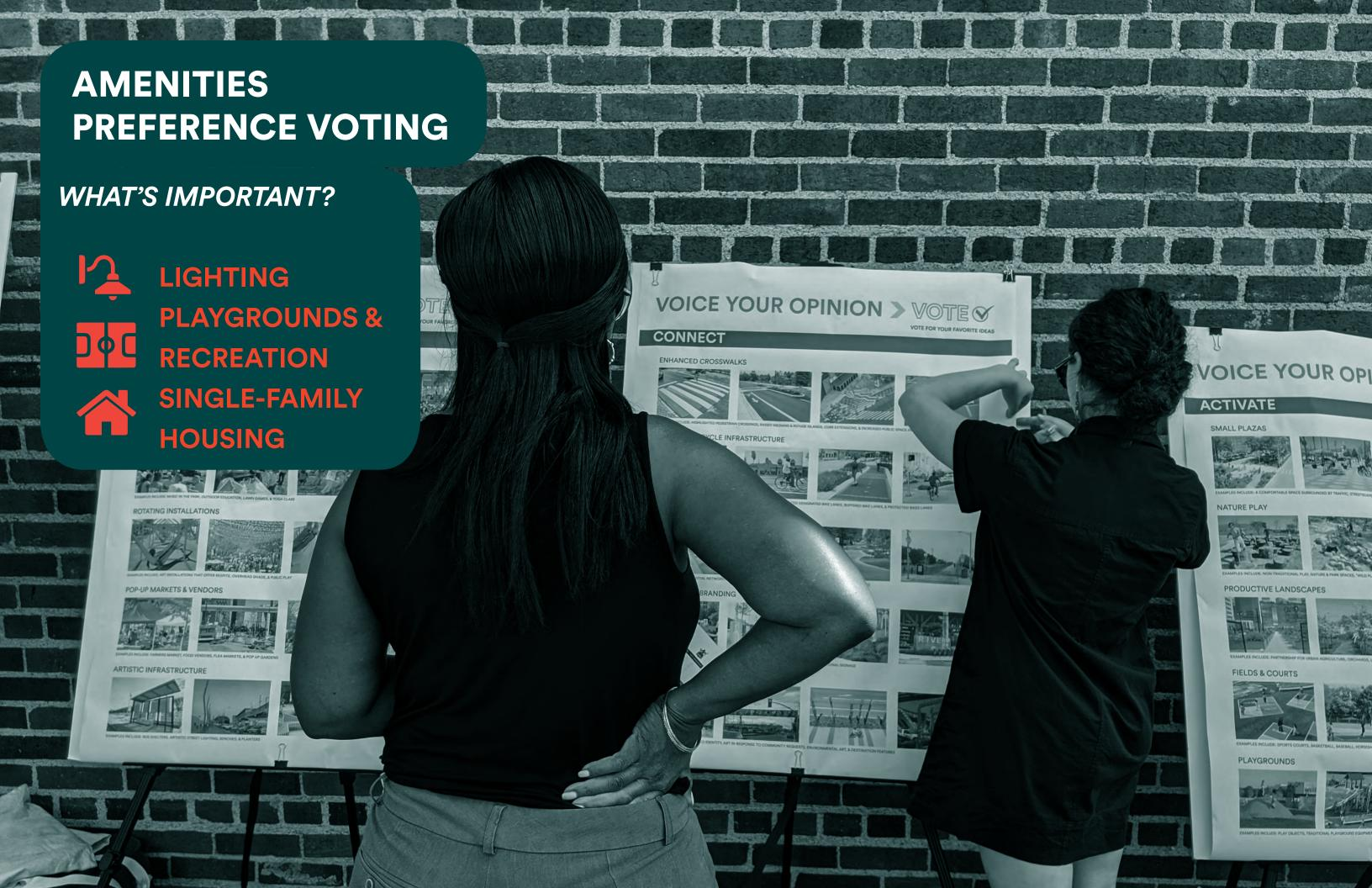
NEAR-TERM ACTION PLAN

Grandmont Rosedale



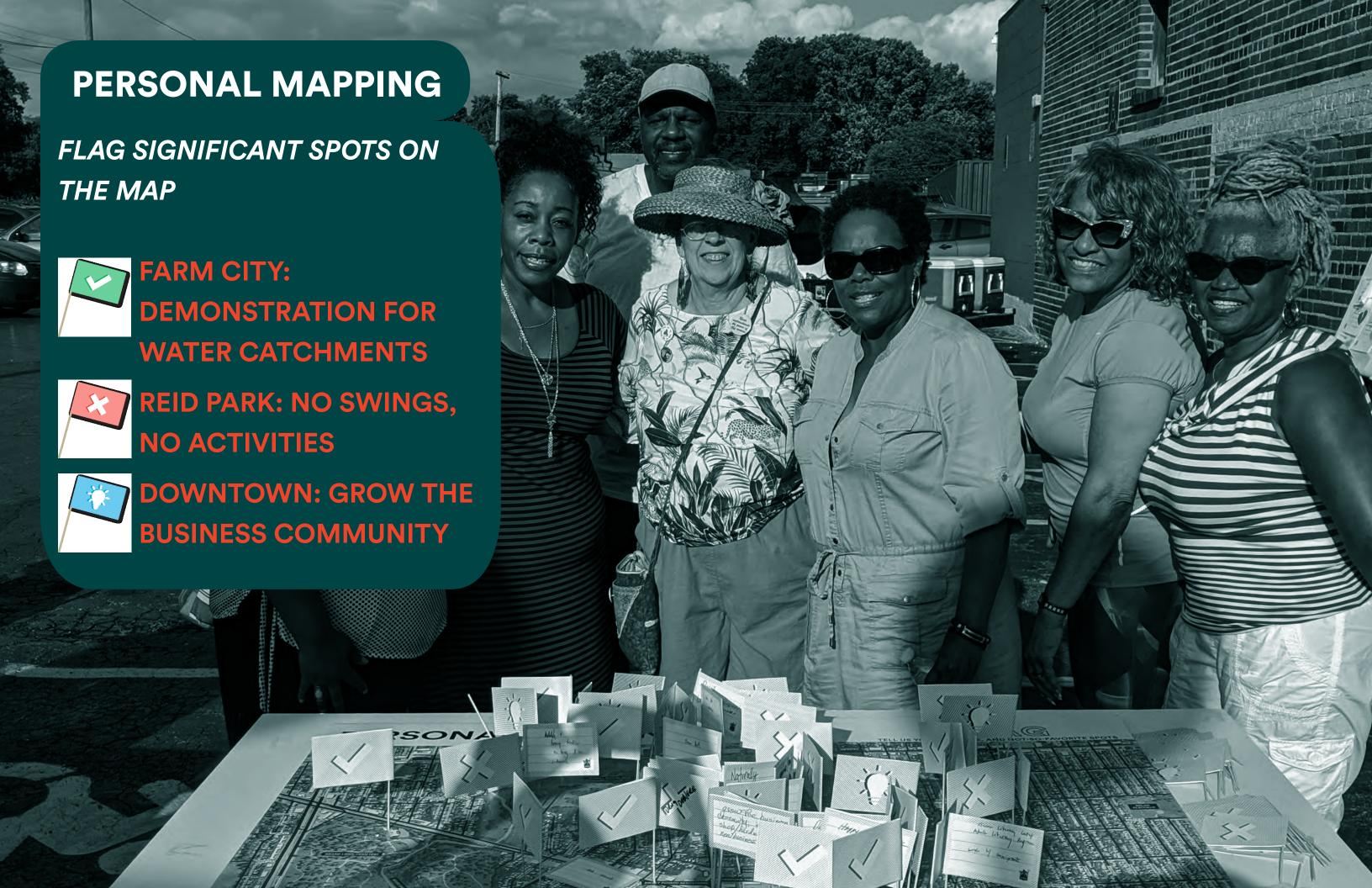




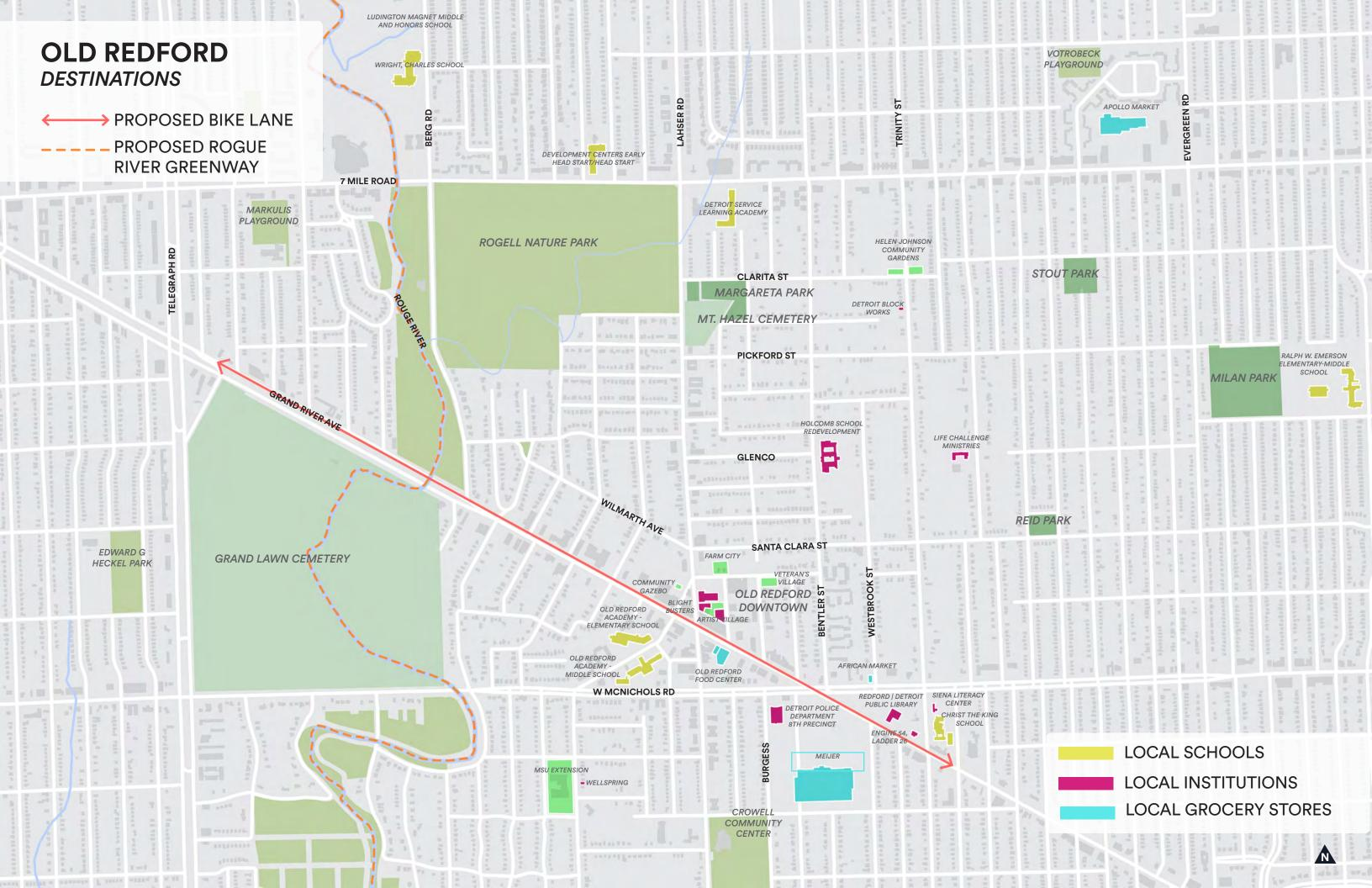








EXISTING CONDITIONS





OLD REDFORD LOCAL PARKS & AMENITIES



ROGELL NATURE PARK (NATURAL AREA, FENCED)



MARGARETA PARK
(A BASKETBALL COURT IN NEED OF RESURFACING,
OPEN FIELD)



STOUT PARK (GRID OF YOUNG TREES & LAWN)



REID PARK (MATURE TREE CANOPY, BOULDERS, LAWN)



MILAN PLAY FIELD (PLAY STRUCTURE, ASPHALT WALKING TRAIL, NEW SHELTER, PLAY FIELD)



HELEN JOHNSON
COMMUNITY GARDENS
(COMMUNITY STARTED & MAINTAINED WITH
RAISED BEDS, PICNIC TABLE)




FARM CITY
(COMMUNITY STARTED & MAINTAINED
WITH RAISED BEDS & YOUNG ORCHARD)



VETERAN'S VILLAGE (COMMUNITY STARTED & MAINTAINED WITH RAISED BEDS & SHED)

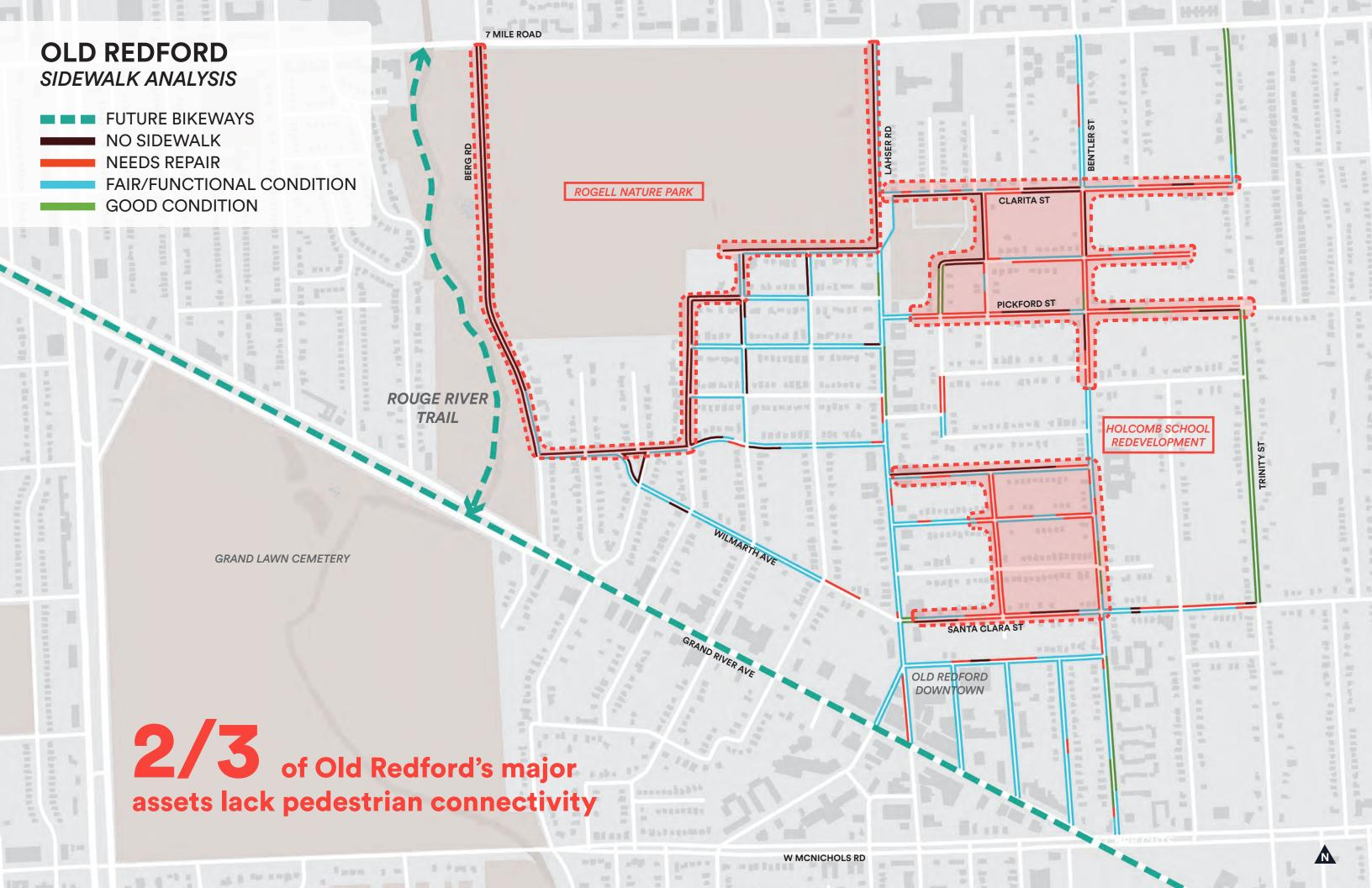


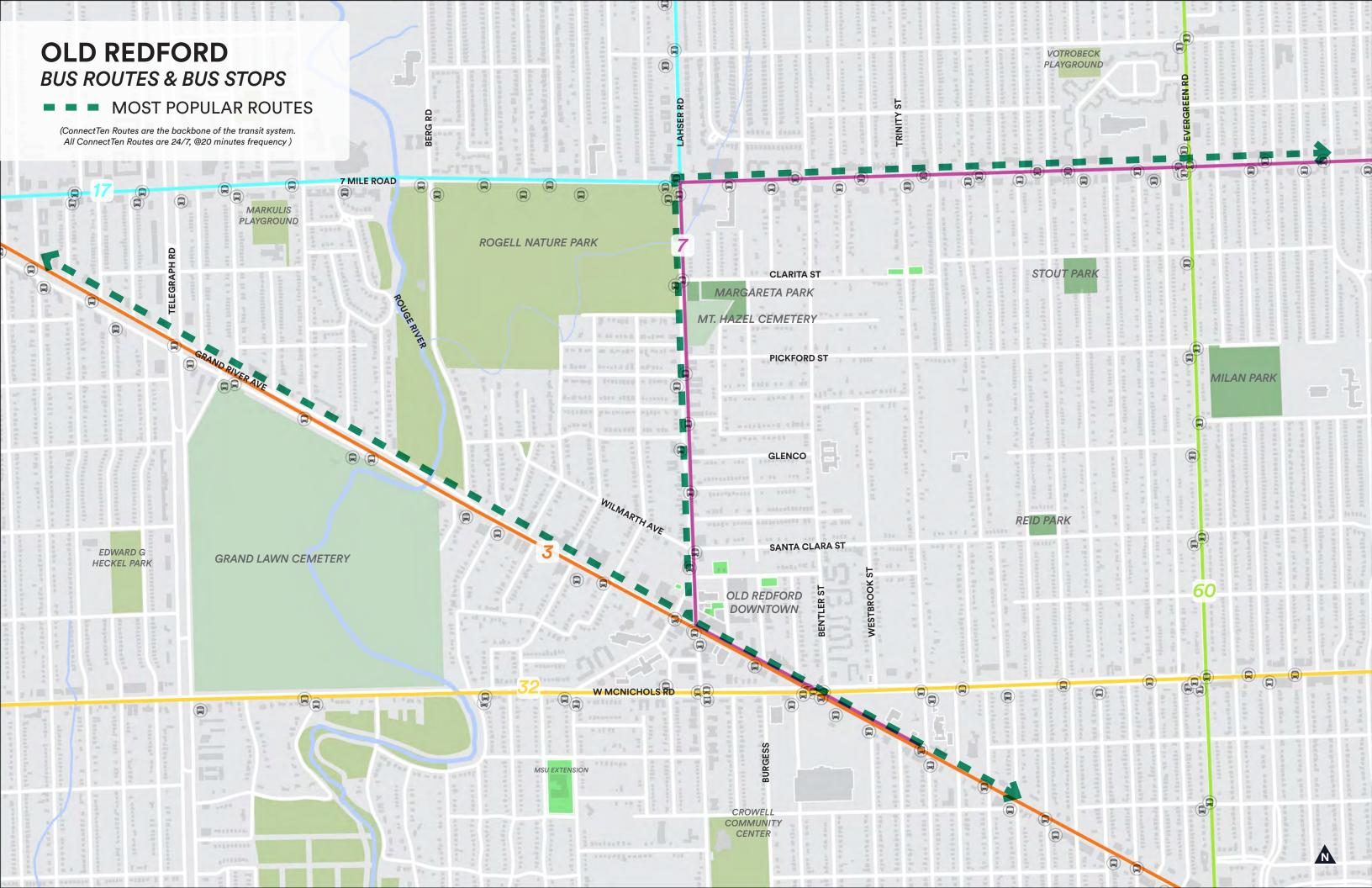
GAZEBO (ARTISTIC SHADE STRUCTURE)

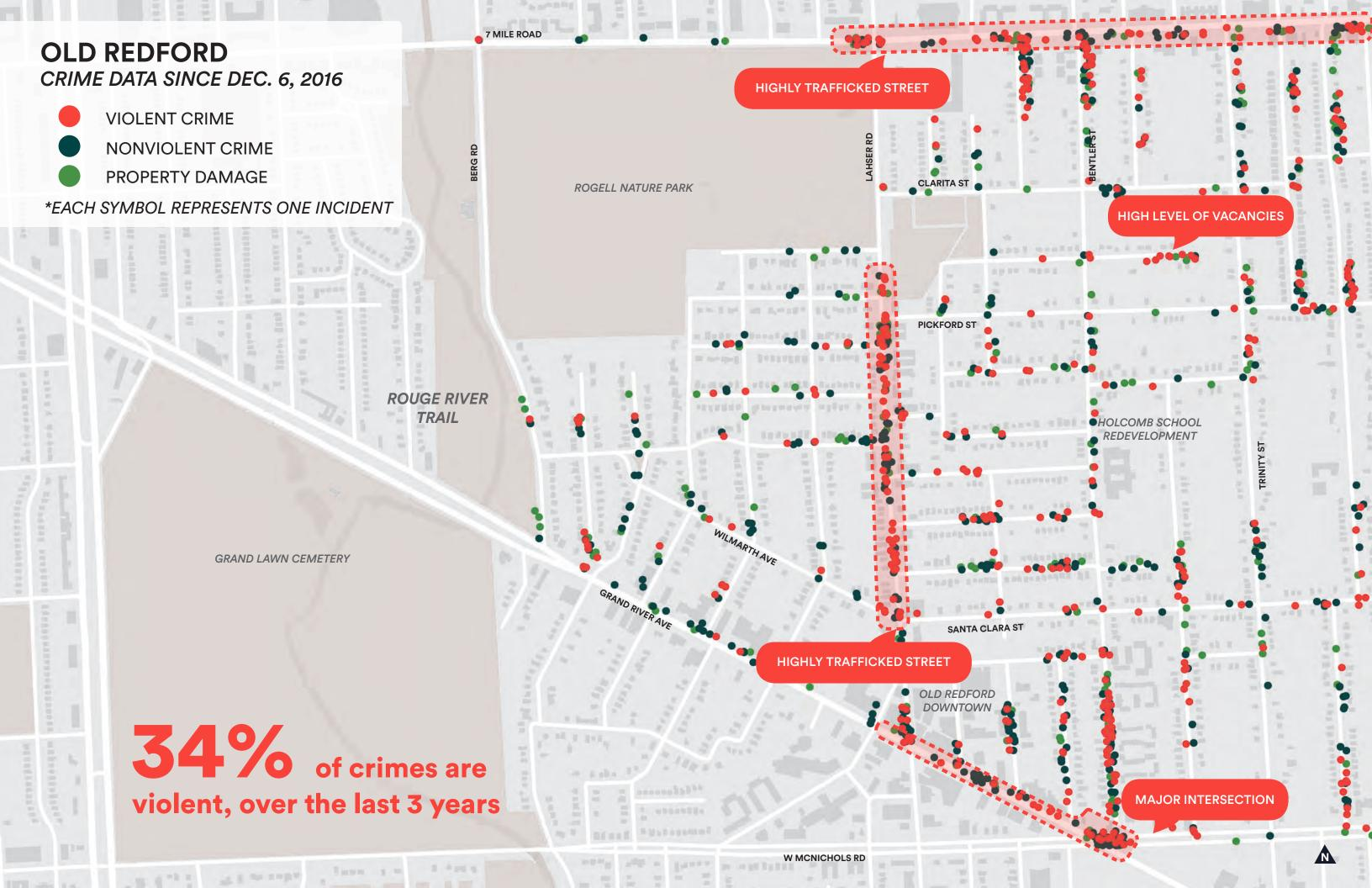


(A CREATIVE HUB: HOSTS LIVE MUSIC, POETRY
JAMS, CHURCH SERVICE, SUMMER ART CAMPS, AND
ADDITIONAL COMMUNITY EVENTS
THROUGHOUT THE YEAR)











LINK PROJECT GOALS



STABILIZE

TAKE STEPS TOWARDS
A BLIGHT-FREE
NEIGHBORHOOD



SUPPORT

SUPPORT EXISTING AND NEW BUSINESSES



CONNECT

IMPROVE NEIGHBORHOOD
CONNECTIVITY TO
EXISTING ASSETS



CELEBRATE

CELEBRATE LOCAL ARTS
AND CULTURE

OLD REDFORD HOUSING STYLE BREAKDOWN

7 MILE ROAD

ROGELL NATURE PARK

SINGLE FAMILY- 854 LOTS

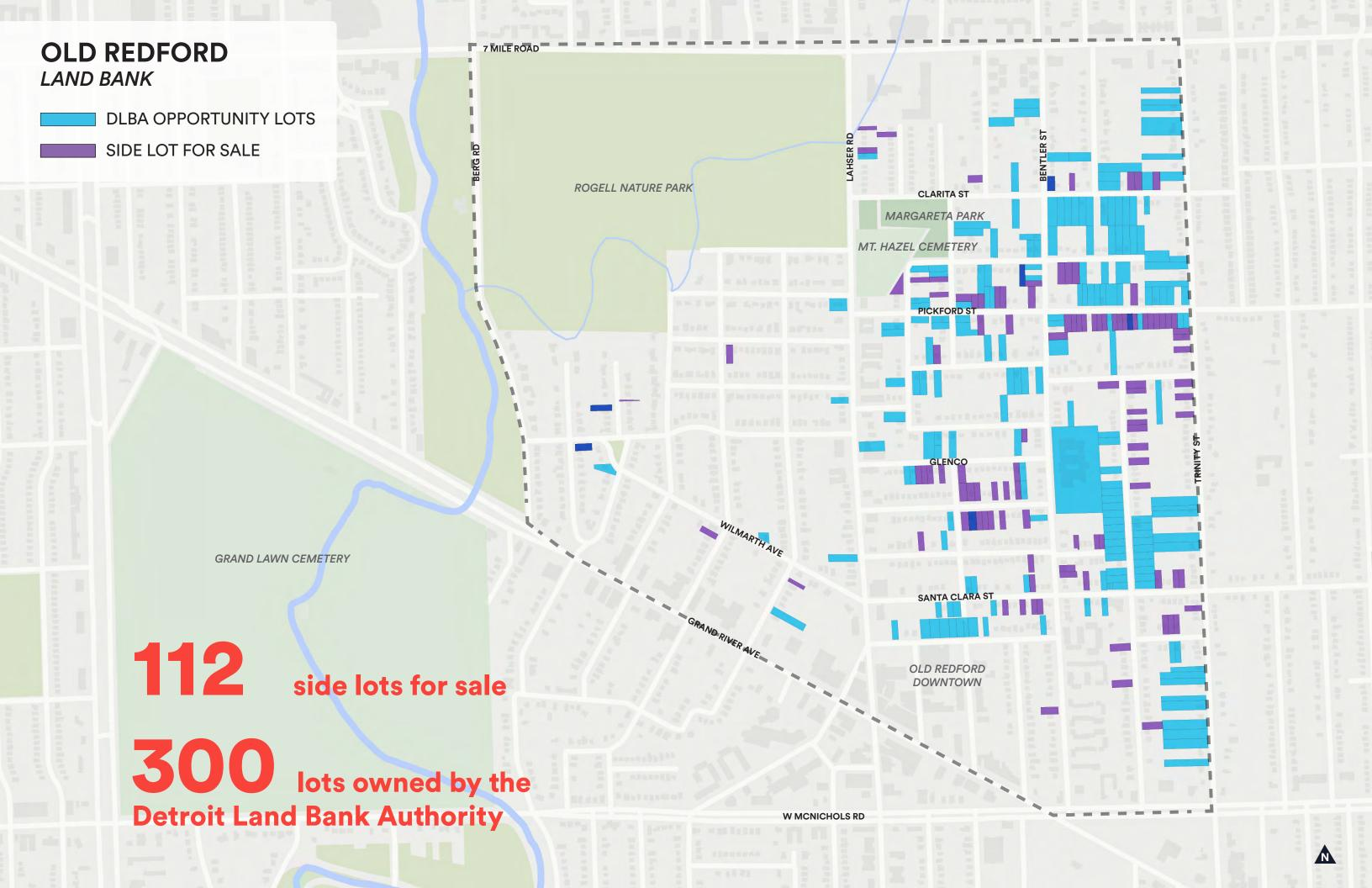
MULTI-FAMILY-86 LOTS

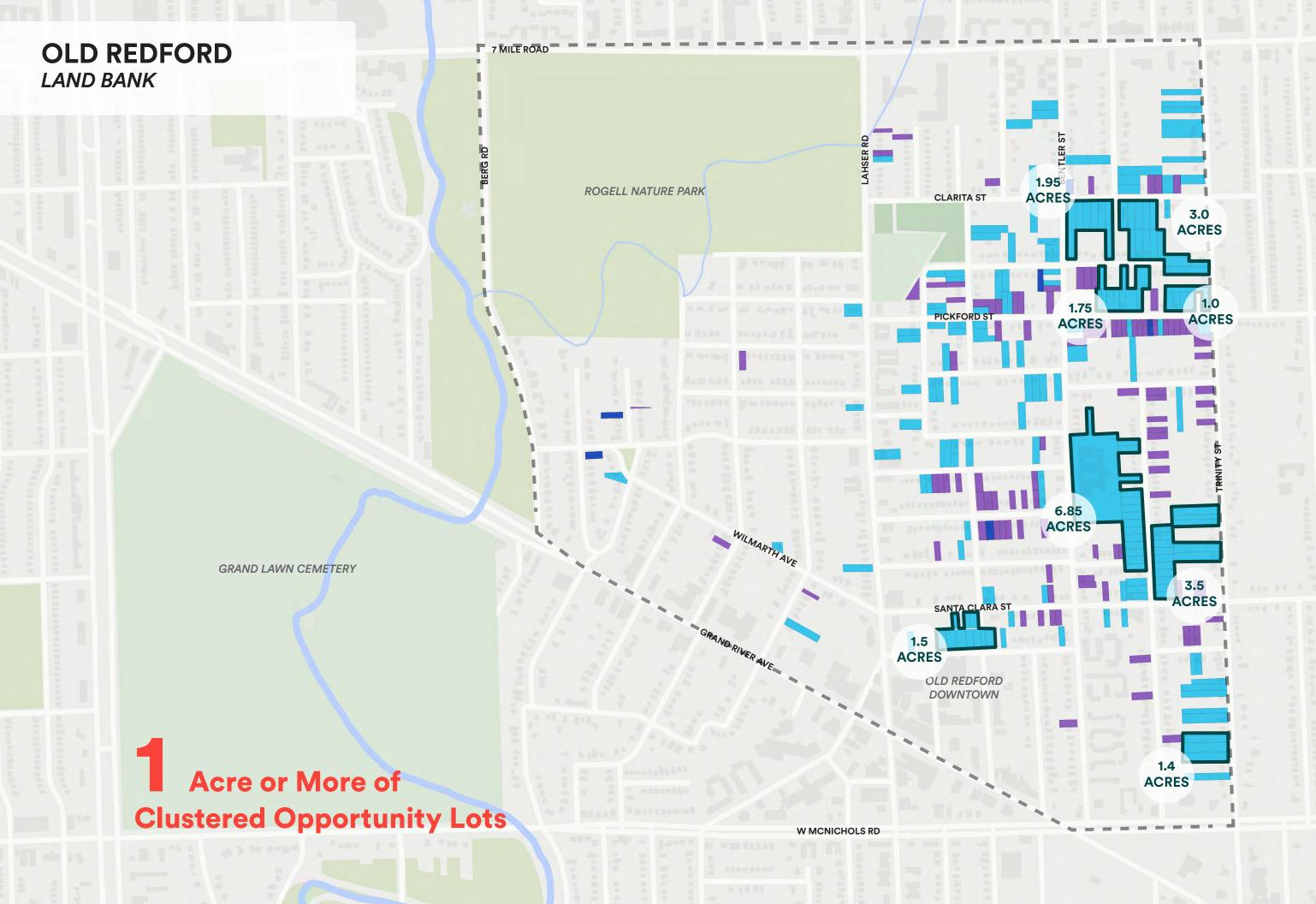
GRAND LAWN CEMETERY

91% Single Family homes in Old Redford

W MCNICHOLS DE

OLD REDFORD DOWNTOWN





VACANT LOT STRATEGIES

STEWARDSHIP OF VACANT LAND

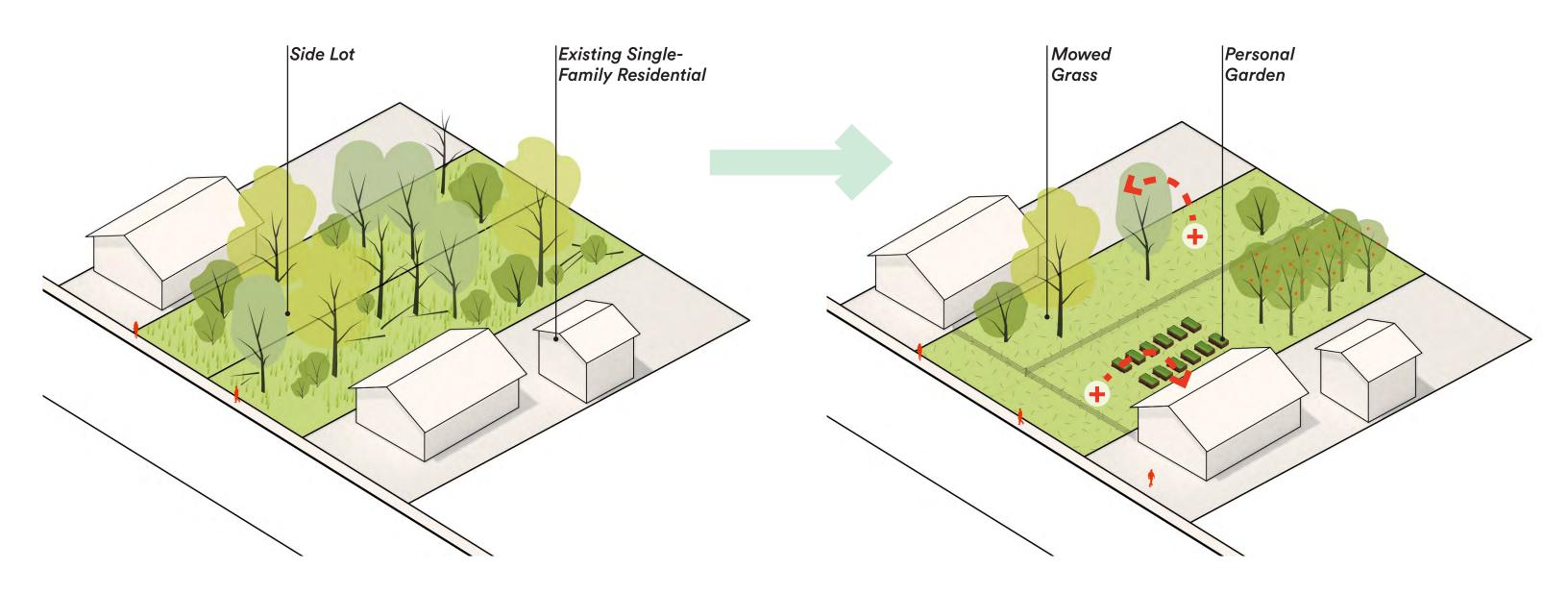






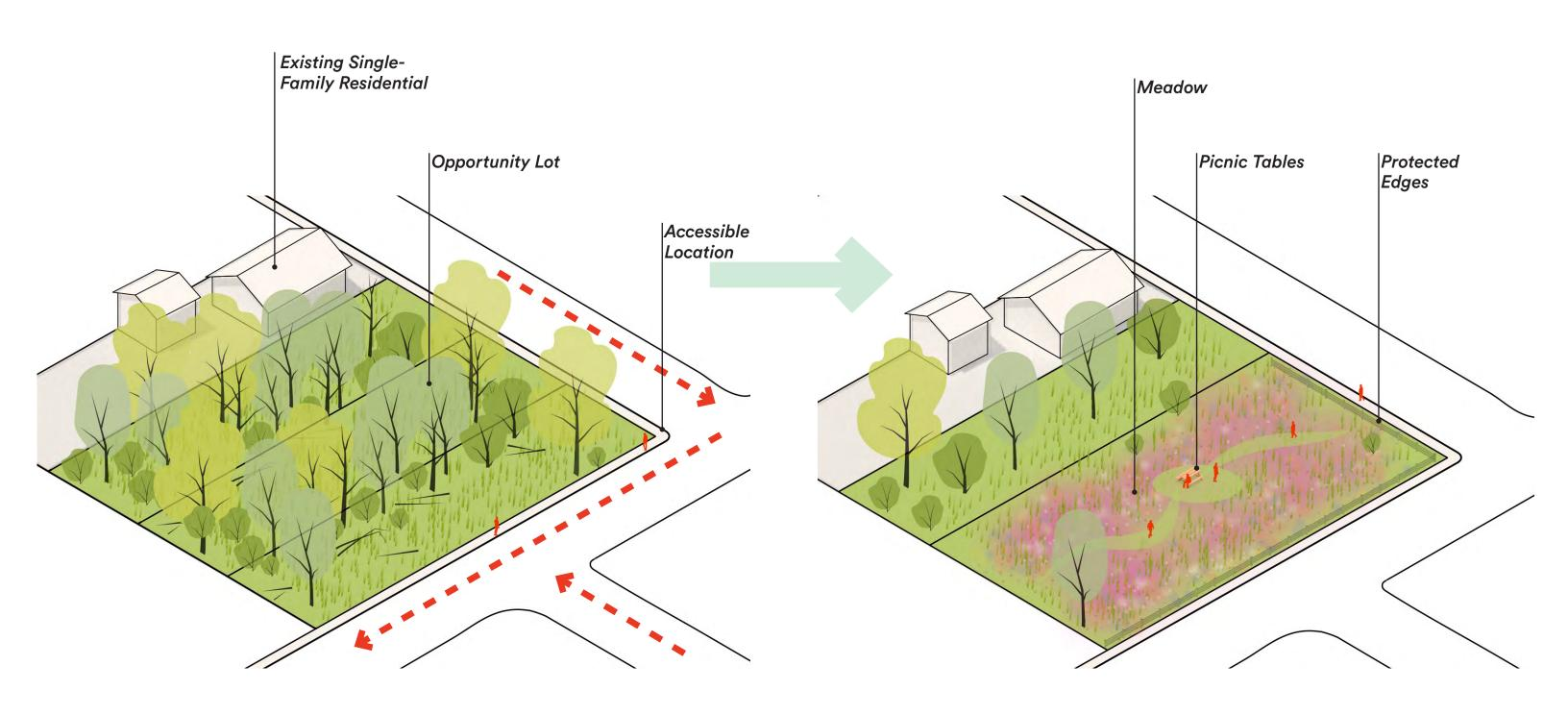
SIDE YARD





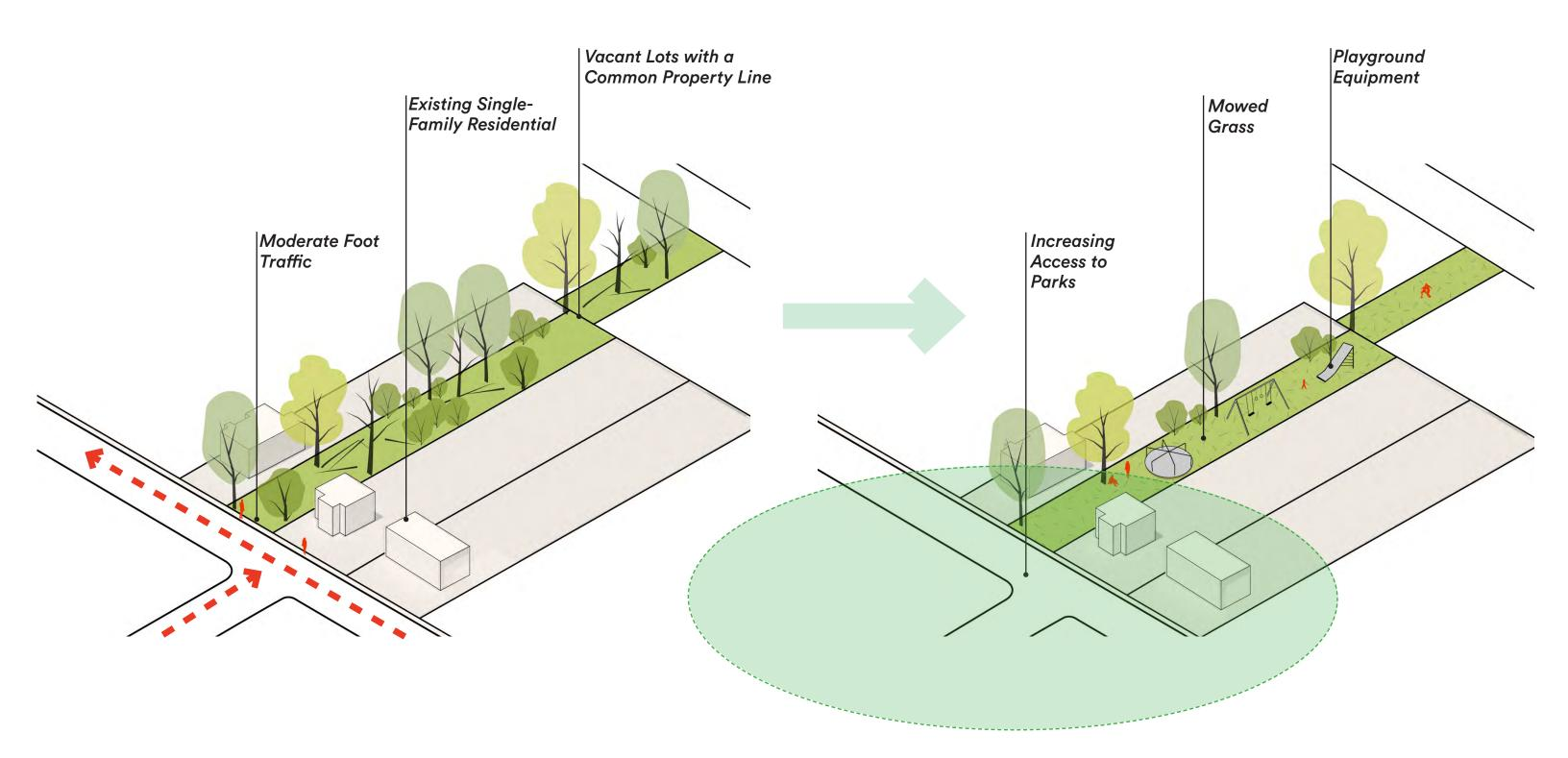
LOT TYPOLOGIES COMMUNITY GATHERING SPACE





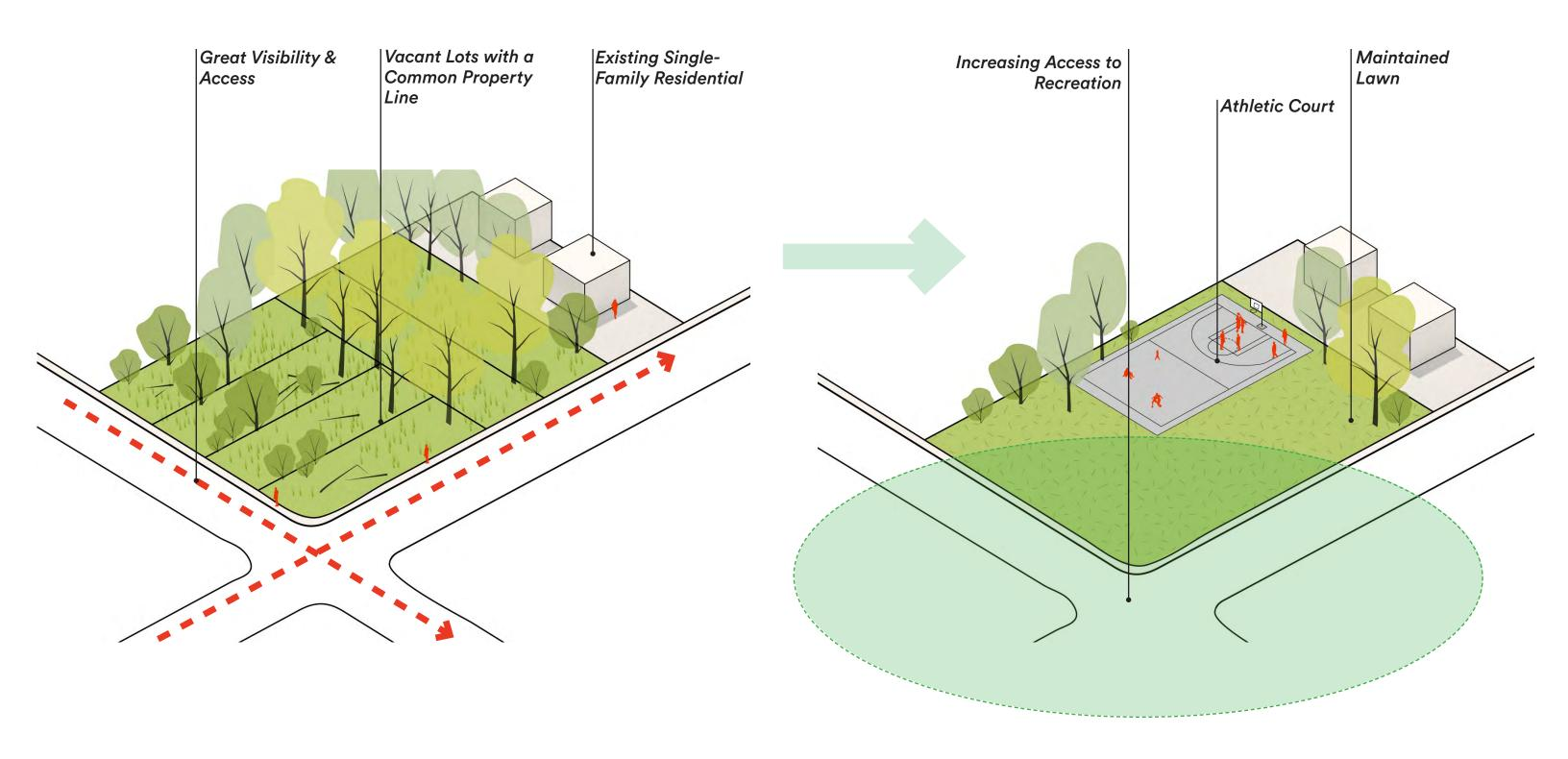
PARKLET





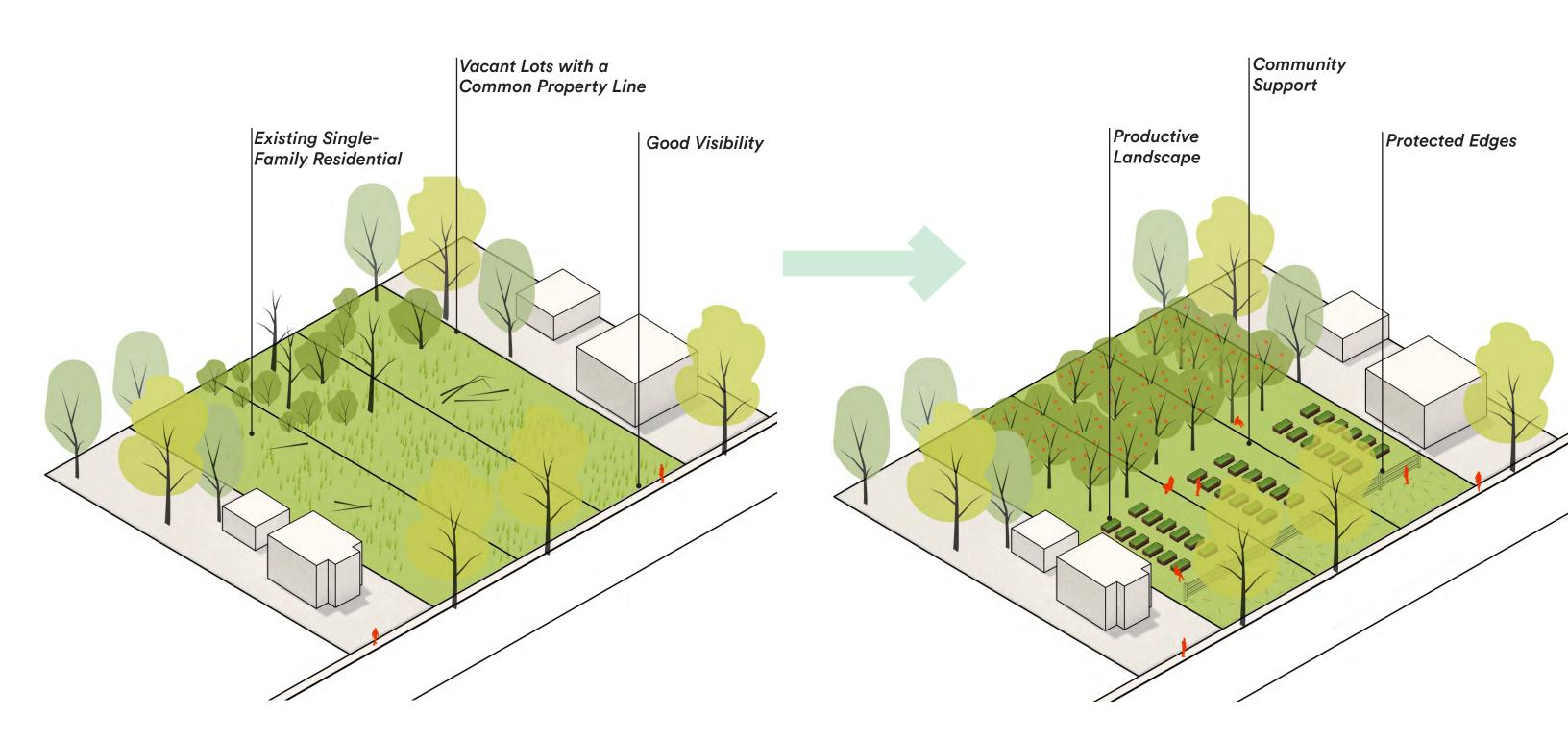
SPORTS COURT





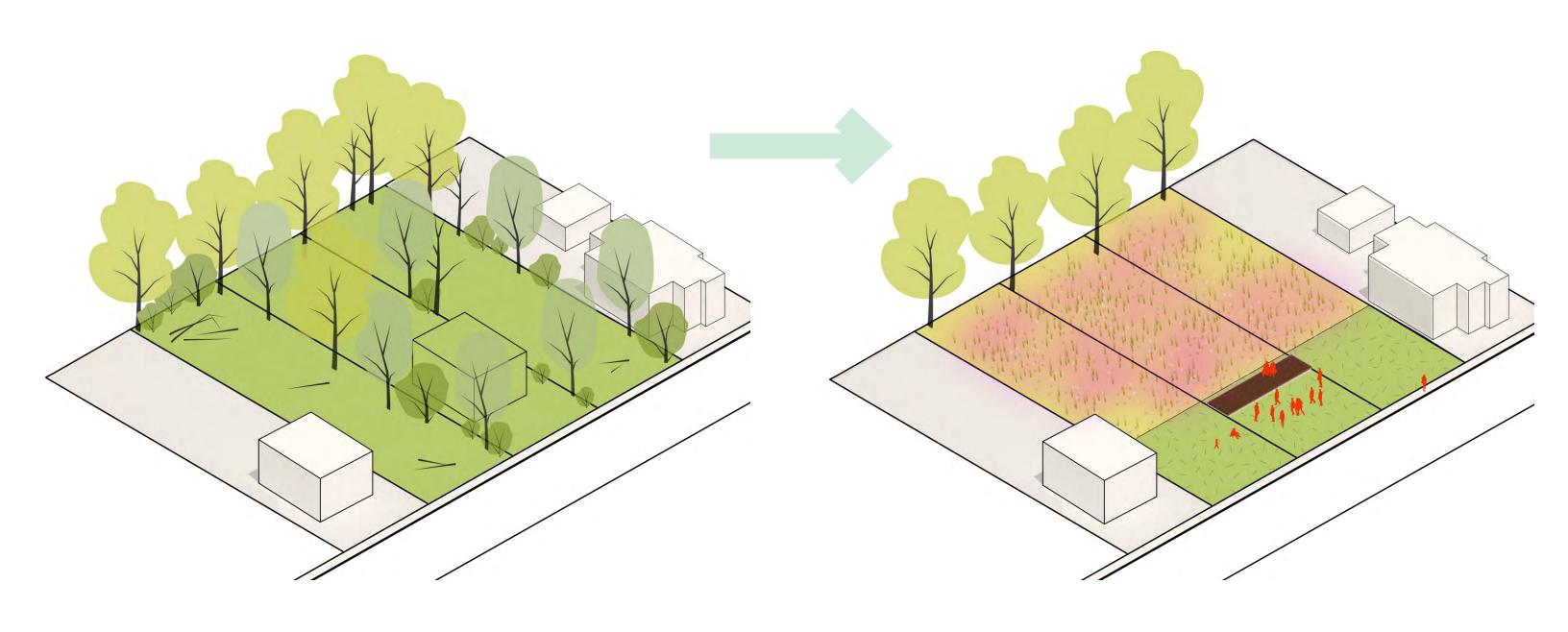
LAND BASED BUSINESS





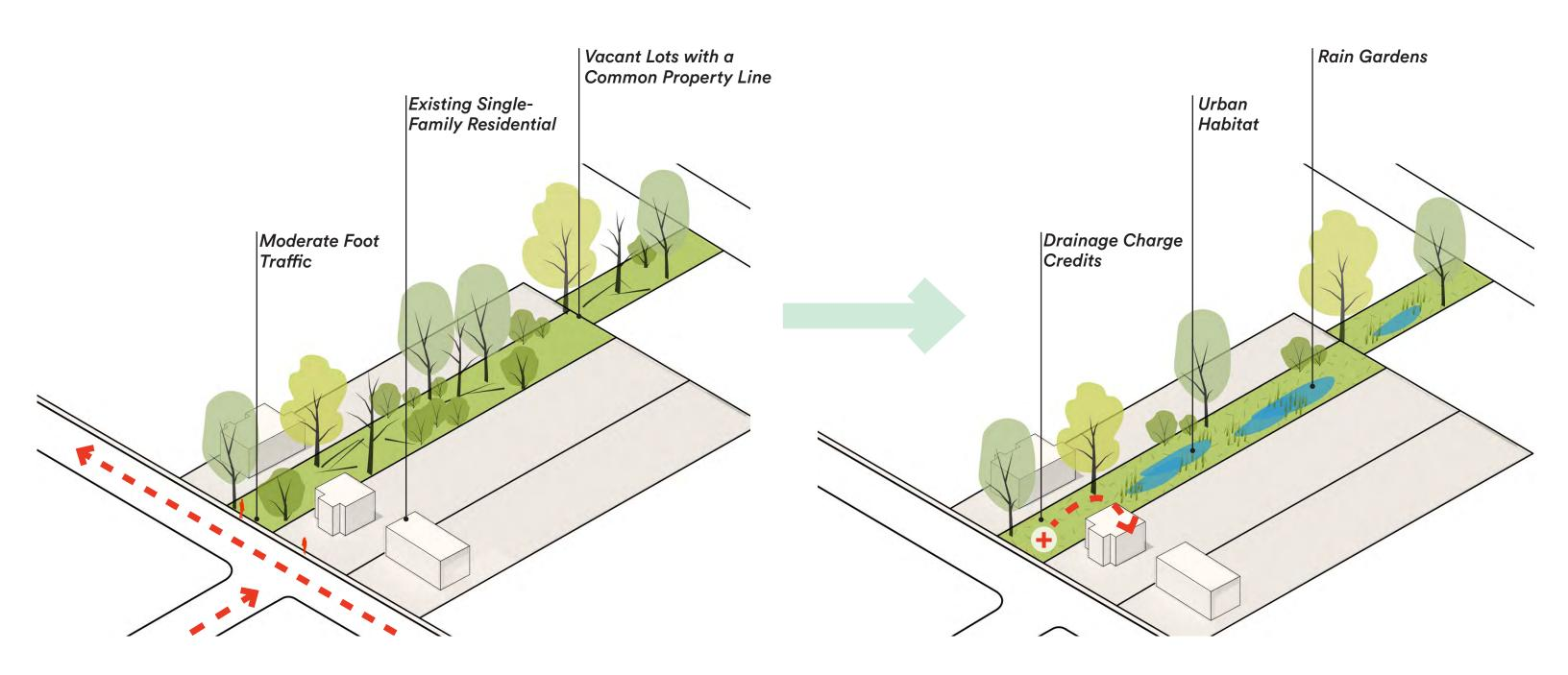
PERFORMANCE SPACE





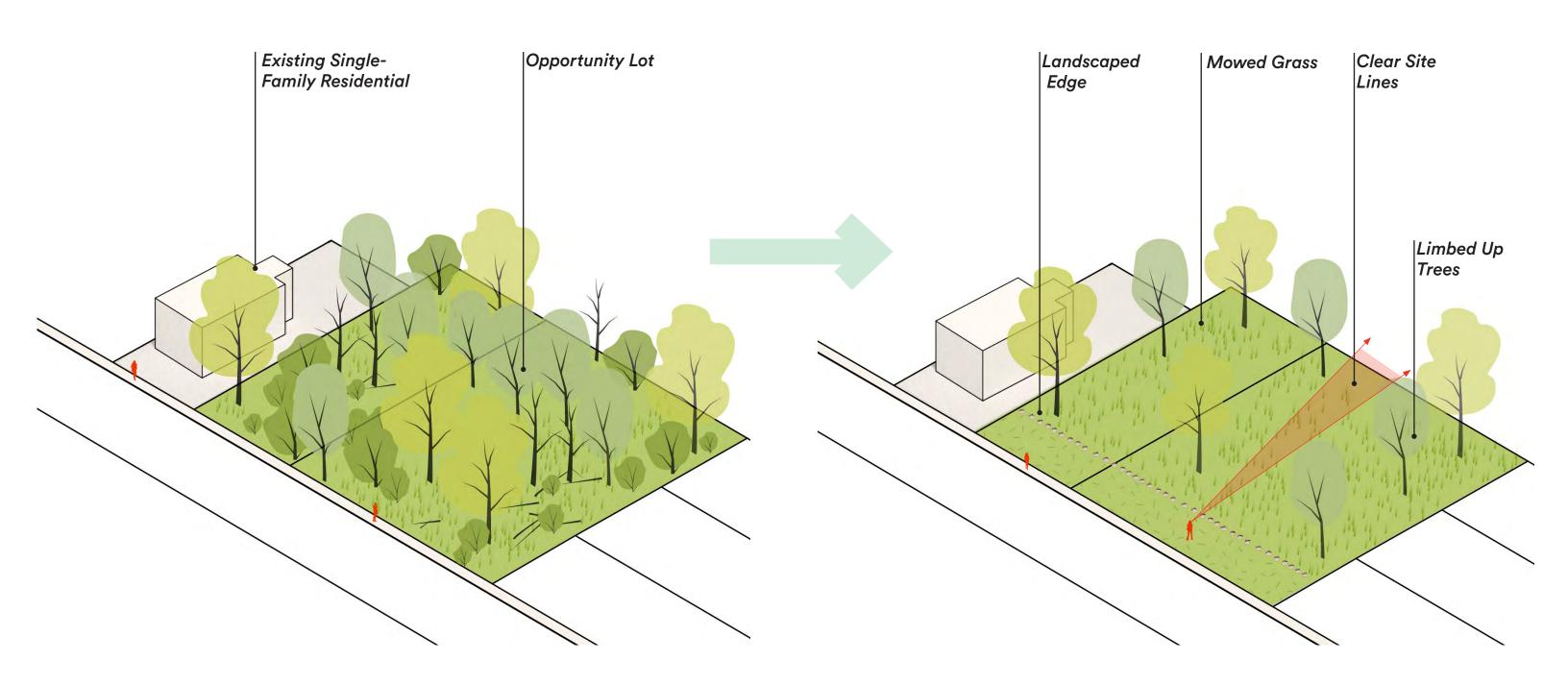
LOT TYPOLOGIES STORMWATER GARDENS





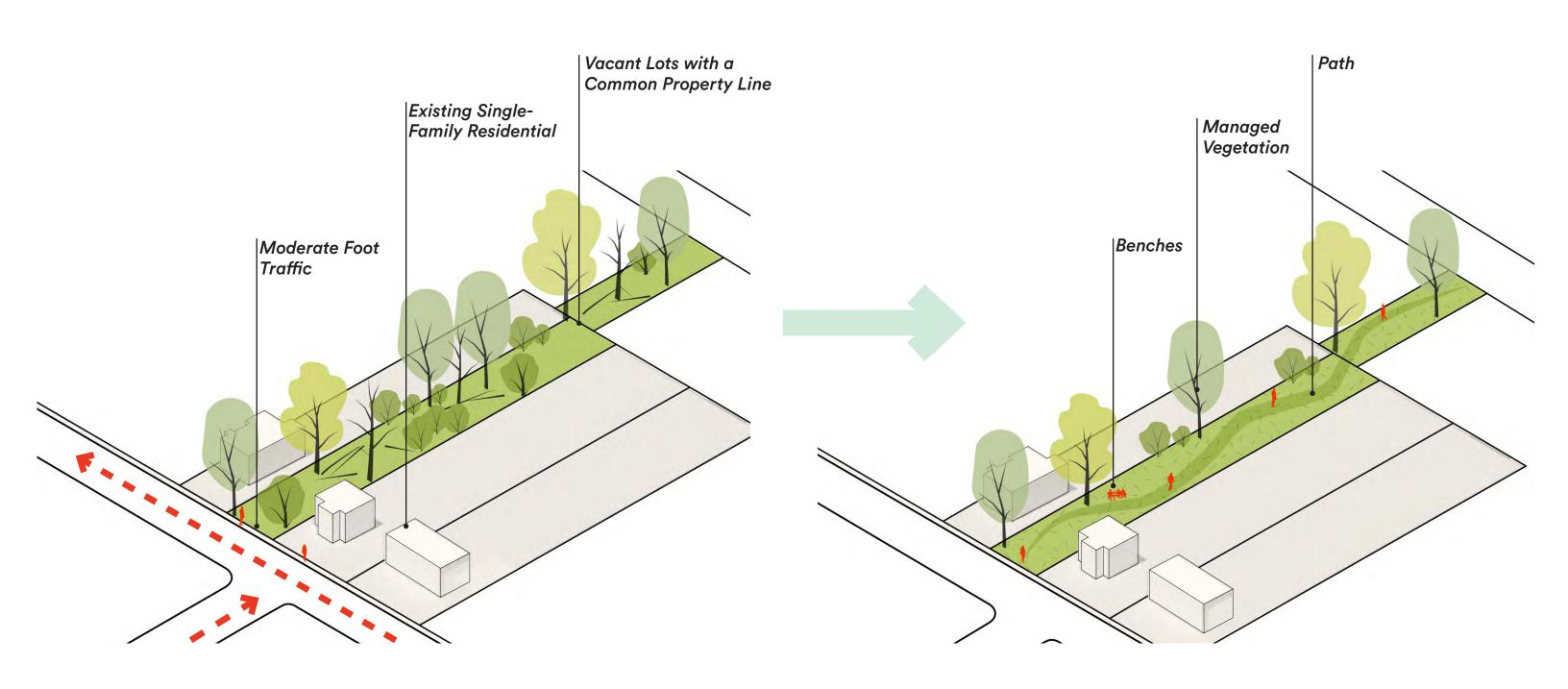
CLEAN AND GREEN






CONNECTOR PATH

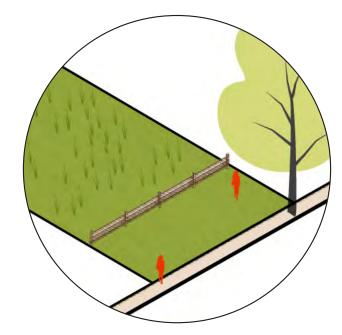




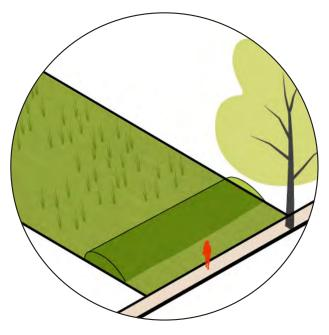
EDGE CONDITIONS



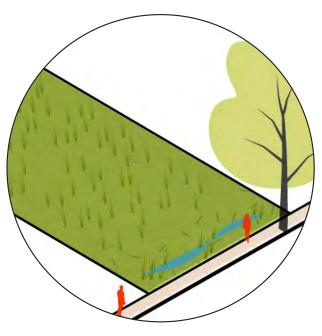
PODIUM ISLES (MULTI-PURPOSE & COMMUNITY ACTIVATED SEATING/STAGE)



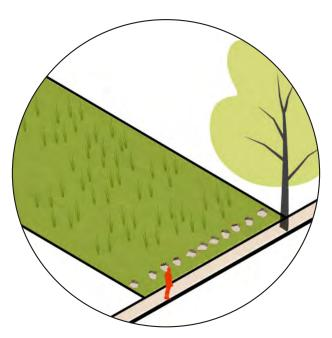
FENCE
(PARTITIONS LOT WITH THE INTENTION
OF PREVENTING IMMEDIATE ACCESS)



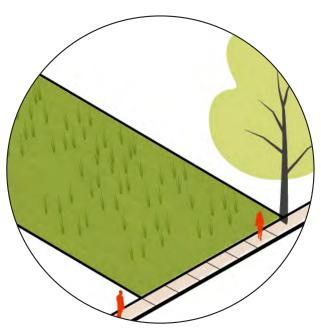
PLANTED BERM (DISCOURAGES ACCESS TO LOT BOTH PHYSICALLY& VISUALLY)



RAIN GARDEN
(PLANTED DEPRESSION DESIGNED TO SOAK IN RAIN WATER RUNOFF)



BOULDERS
(INEXPENSIVE AND PROTECTIVE BORDER TO VEHICLE ACCESS)



SIDEWALKS
(PEDESTRIAN ACCESSIBILITY)

INFRASTRUCTURE STRATEGIES

INFRASTRUCTURE PLANNING TOOLKIT

Potential improvements come in many forms and scales.





Improved Sidewalks



Bicycle Infrastructure



Multi-Use Paths



Sidewalk Furniture



Transit Amenities



Traffic Calming



Green Infrastructure



Signs + Signals



Wayfinding



Road Markings



Pedestrian Lighting









Different types of streets require different levels of intervention to create a safe and comfortable environment for pedestrians.

NEIGHBORHOOD STREET

Low density residential street with low traffic

TRANSITION STREET

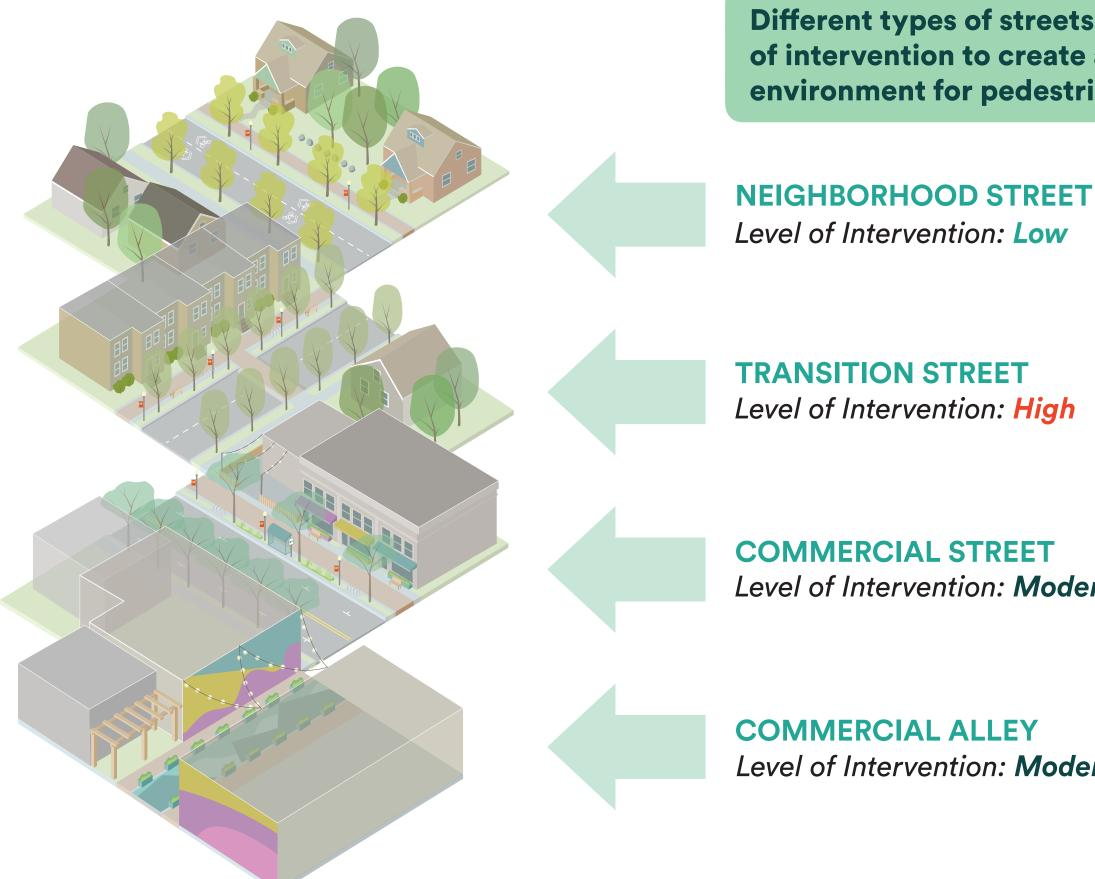
Streets that stitch together the residential neighborhood and commercial core

COMMERCIAL STREET

High volumes of vehicular, bicycle, and pedestrian traffic

COMMERCIAL ALLEY

Requires vehicular access for servicing adjacent uses during certain hours



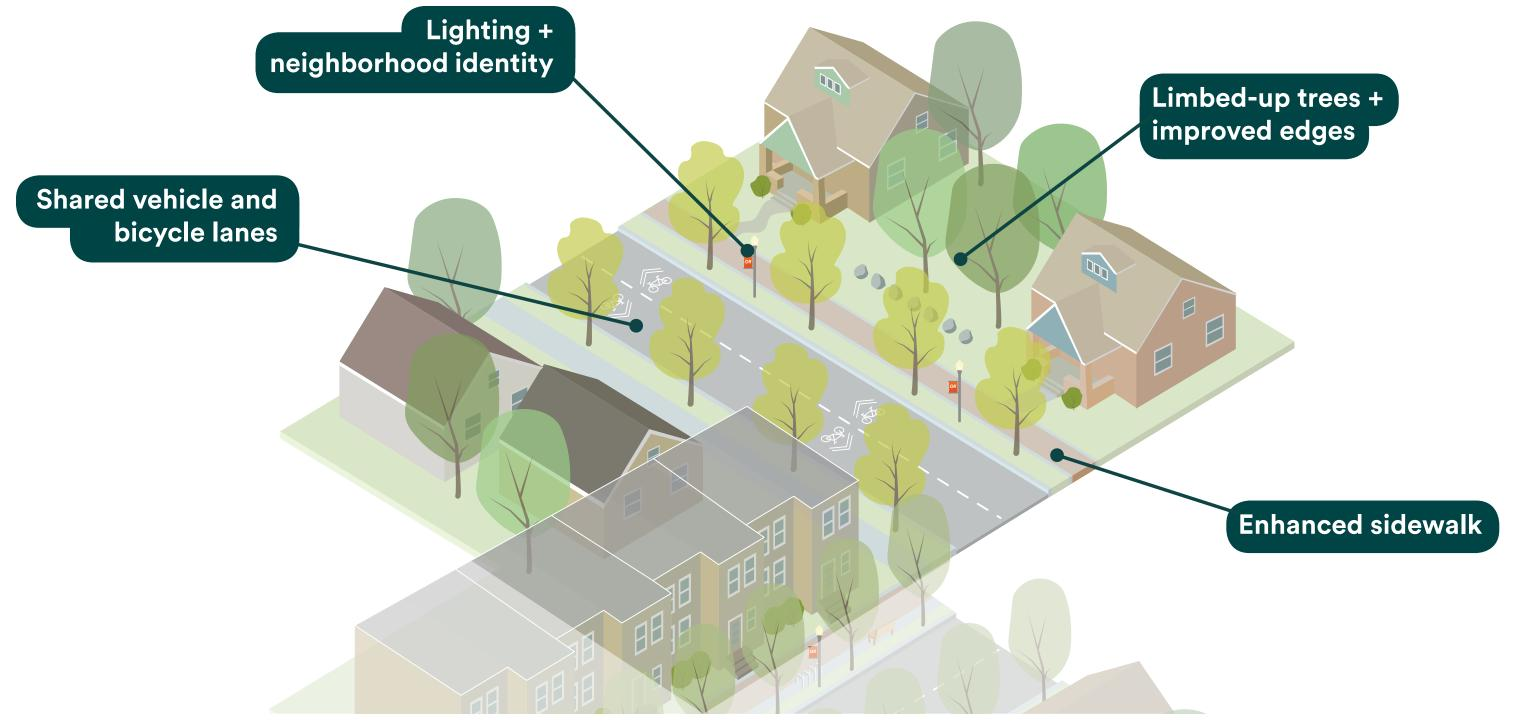
Different types of streets require different levels of intervention to create a safe and comfortable environment for pedestrians.

Level of Intervention: Moderate

Level of Intervention: Moderate







Enhances the existing character of the street



TRANSITION STREET TYPOLOGY





Significantly improves the pedestrian environment while being sensitive to the existing character of the street





COMMERCIAL STREET TYPOLOGY





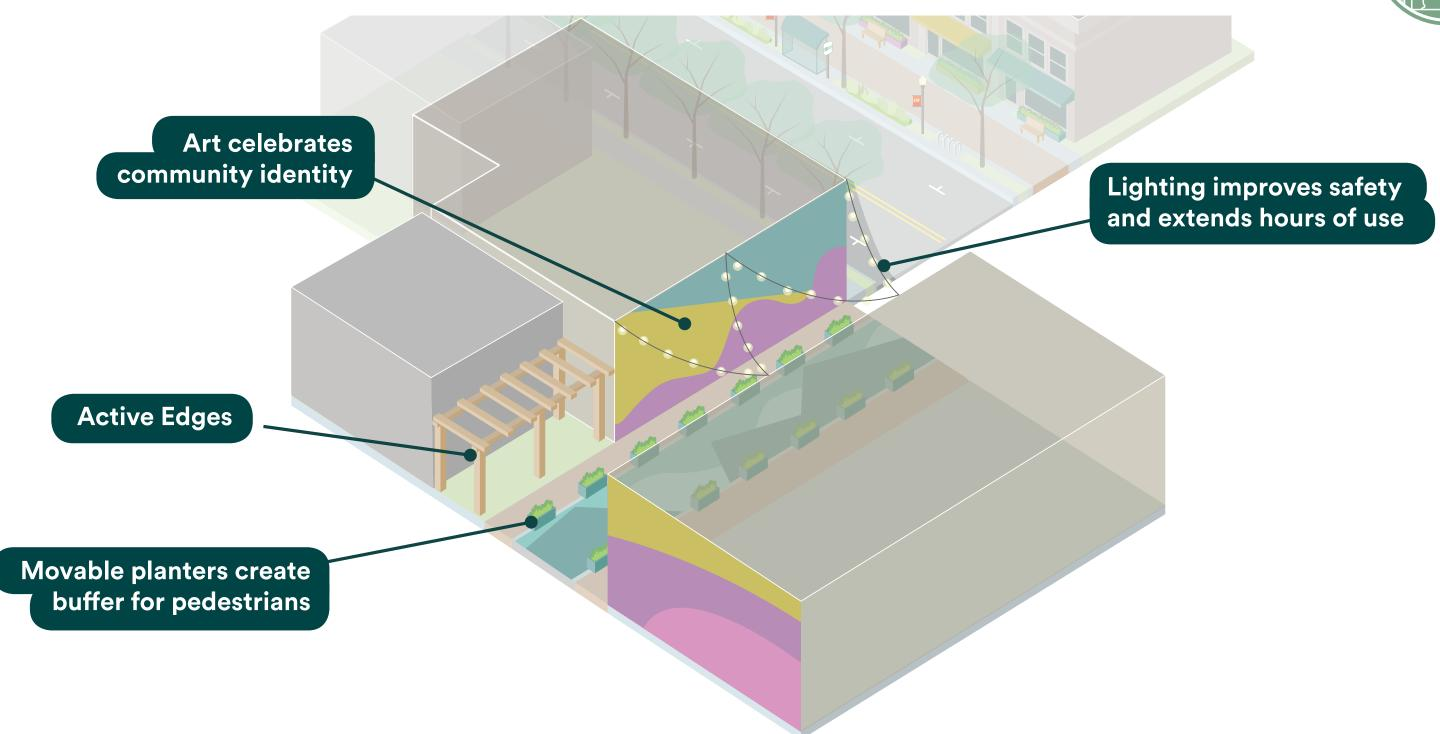
Significant infrastructure improvements to create a safer and more comfortable environment for both cyclists and pedestrians






COMMERCIAL ALLEY TYPOLOGY



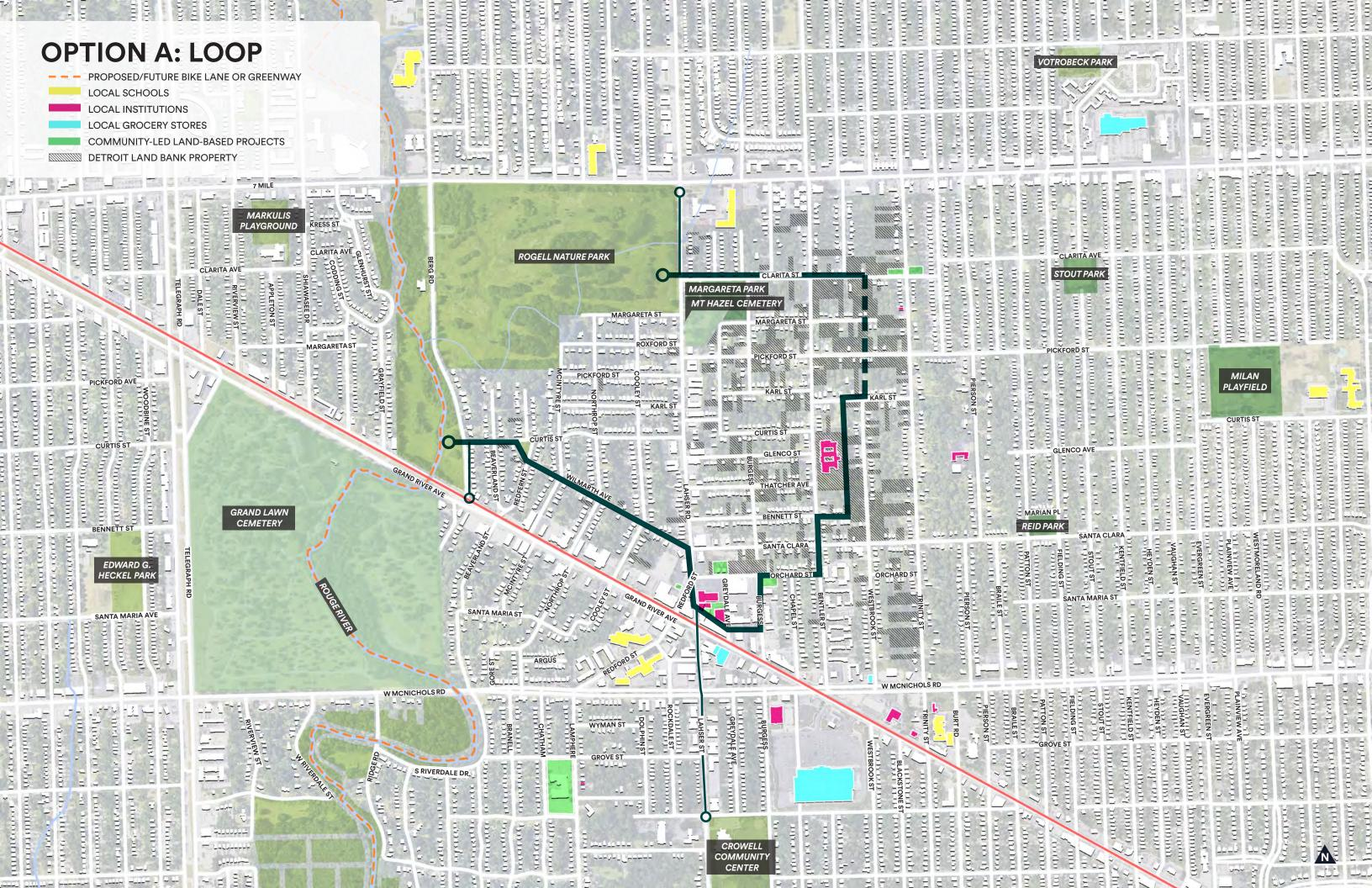


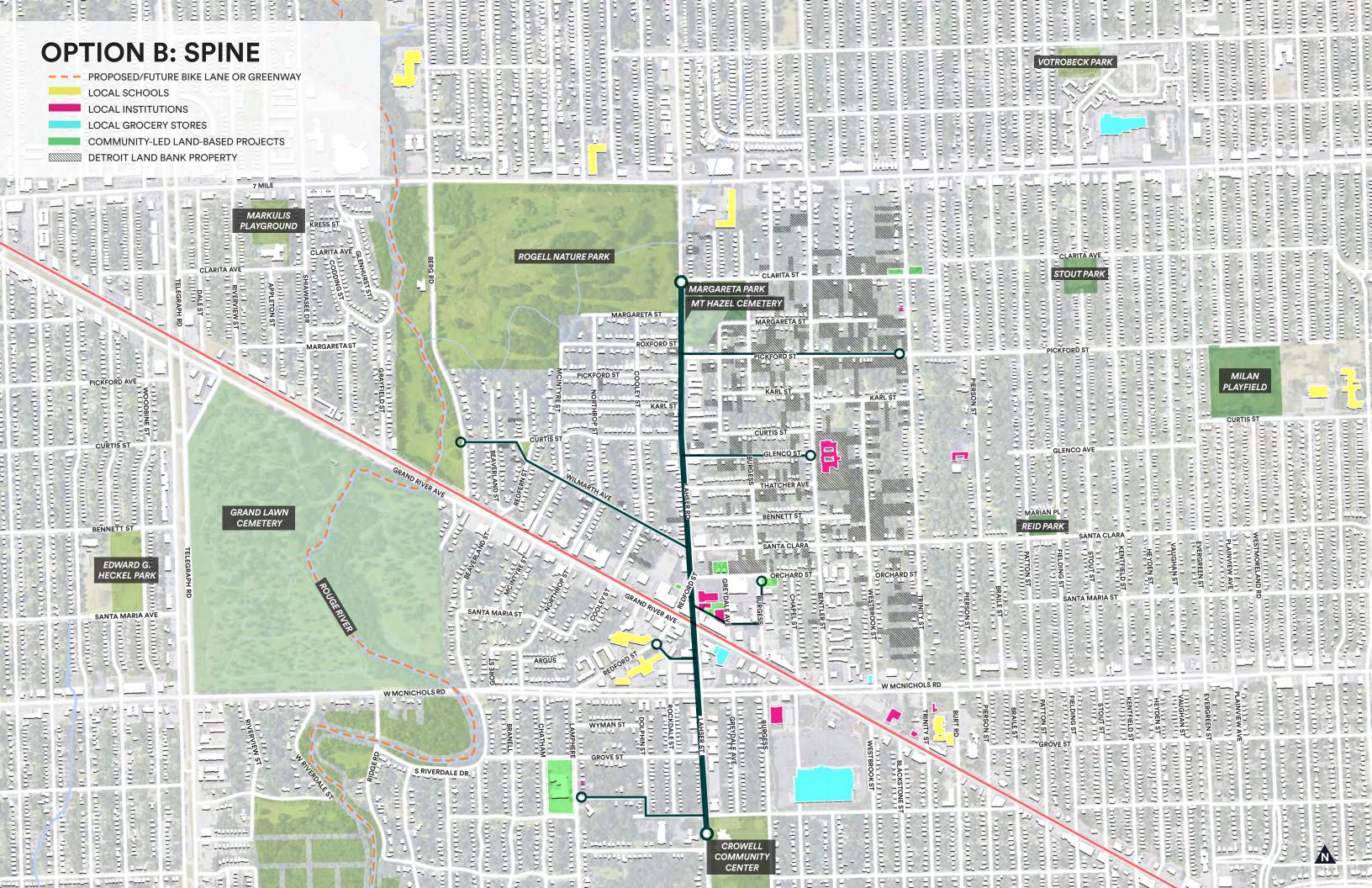
Primarily pedestrian alley with vehicular access only during certain times of day

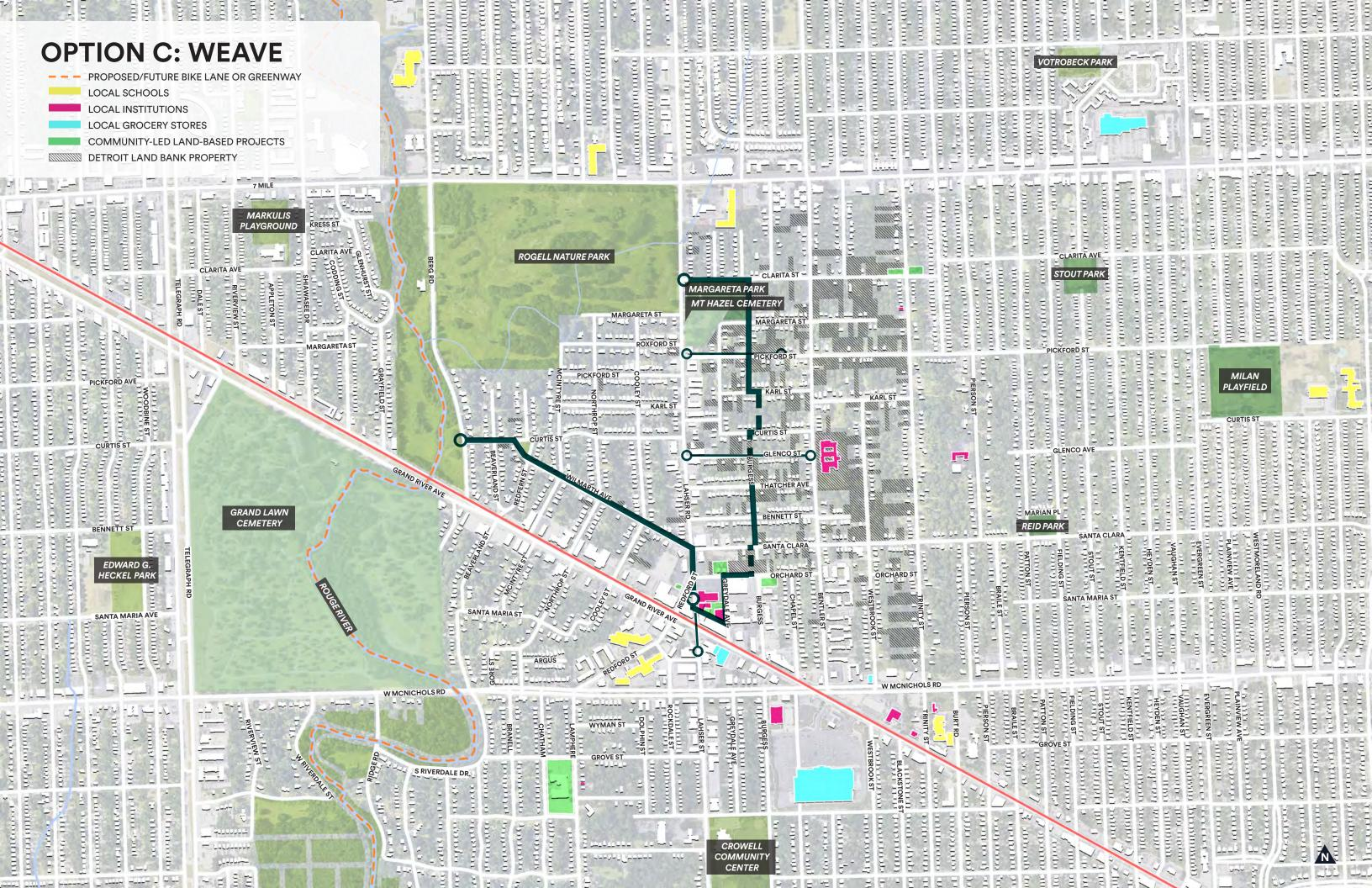




ROUTE OPTIONS





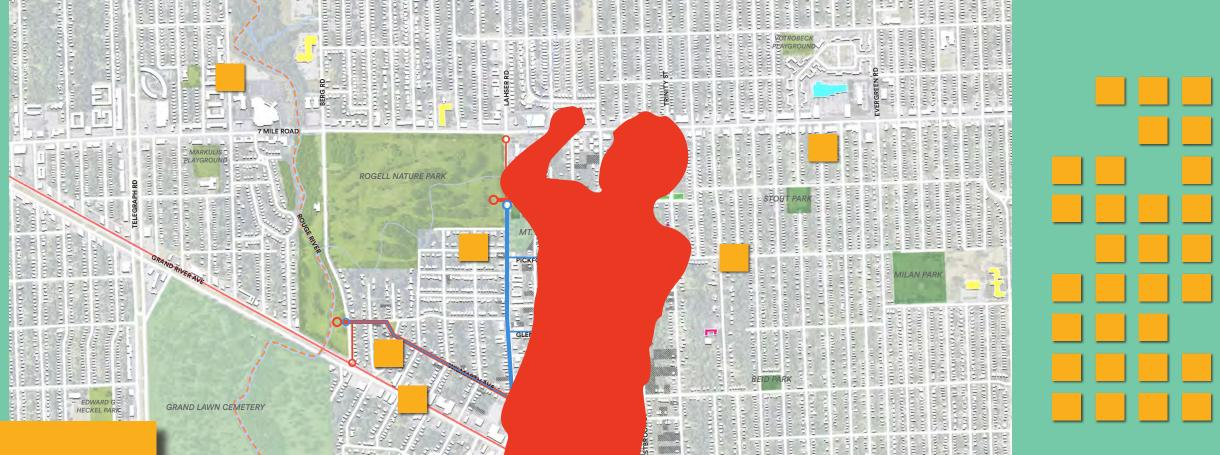


ENGAGEMENT ACTIVITIES



ENGAGEMENT ACTIVITY

PUBLIC - DESTINATION MAPPING



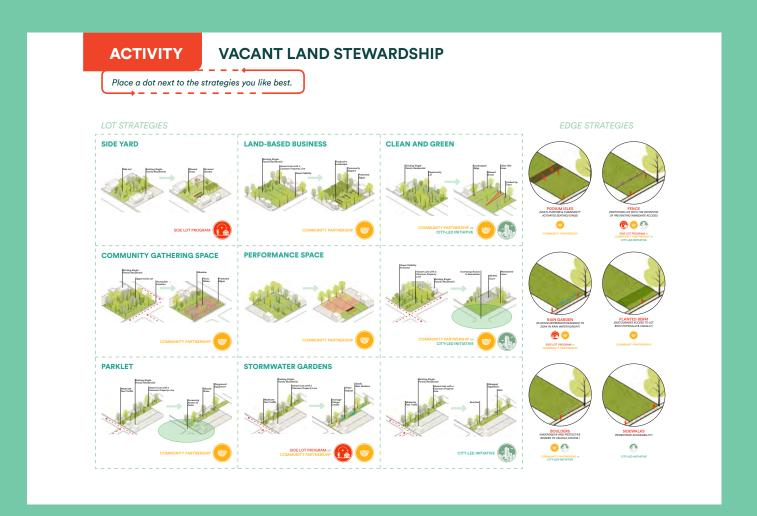
WHAT'S YOUR FAVORITE PLACE IN THE NEIGHBORHOOD?

WHERE DO YOU FEEL
UNCOMFORTABLE OR UNSAFE
WALKING?

WHAT DO YOU LIKE OR DISLIKE ABOUT THE ROUTE OPTIONS?

ENGAGEMENT ACTIVITY

PUBLIC - DOT VOTING





ENGAGEMENT ACTIVITYPUBLIC - GENERAL COMMENT CARDS



IS THERE ANYTHING ELSE WE SHOULD KNOW?

8 A