







## Russell Woods/ Nardin Park 2































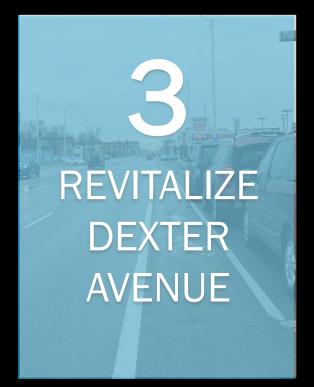
# **Community Engagement**

Russell Woods/ Nardin Park Russell Woods / Nardin Park Neighborhood Framework

#### FINAL RECOMMENDATIONS



2 ENHANCE ZUSSMAN PARK





#### Russell Woods / Nardin Park Neighborhood Framework

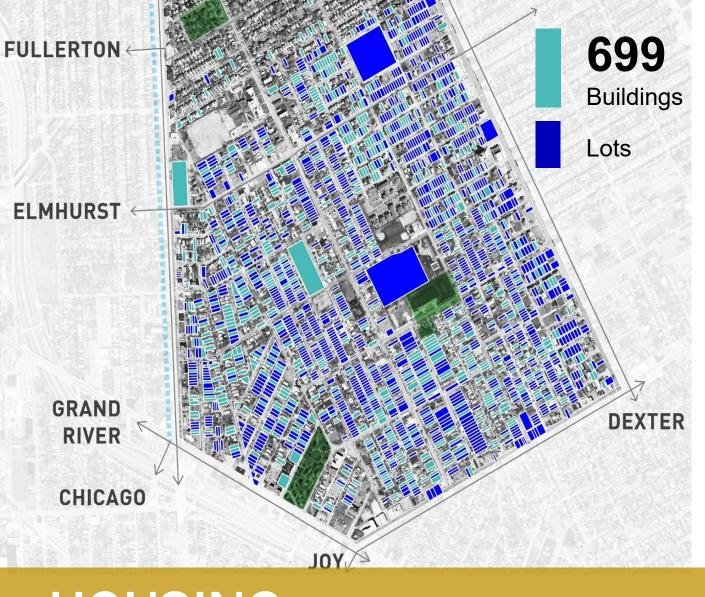
#### FINAL RECOMMENDATIONS



**ENHANCE** ZUSSMAN PARK



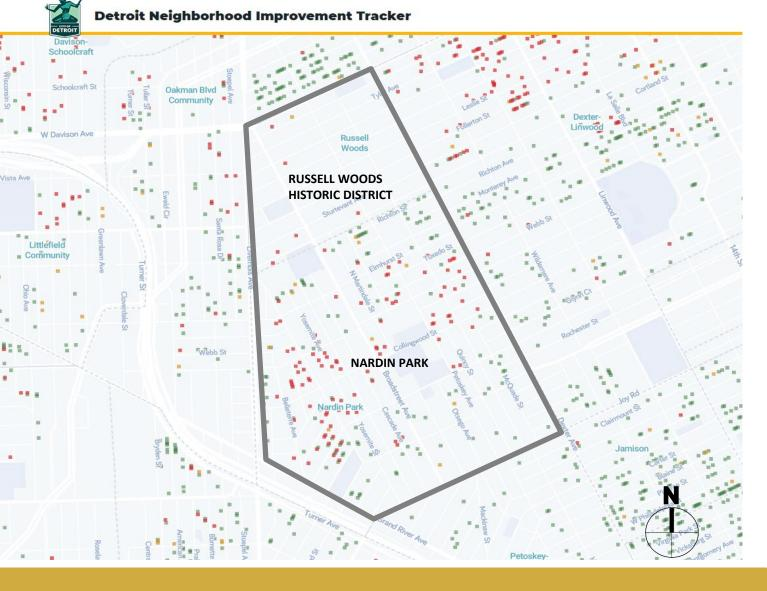




- Vacant buildings are a major issue in Nardin Park
- Over 300 board ups have been completed in Nardin Park
- A demolition strategy is being developed for the area
- A community forum will occur to determine what areas residents want targeted first

## HOUSING DEMOLITION





Check out the Detroit
 Demolition Website for updates: www.detroitmi.gov/demolition

HOUSING DEMOLITION

Check out our demolition website for updates related to residential demolitions

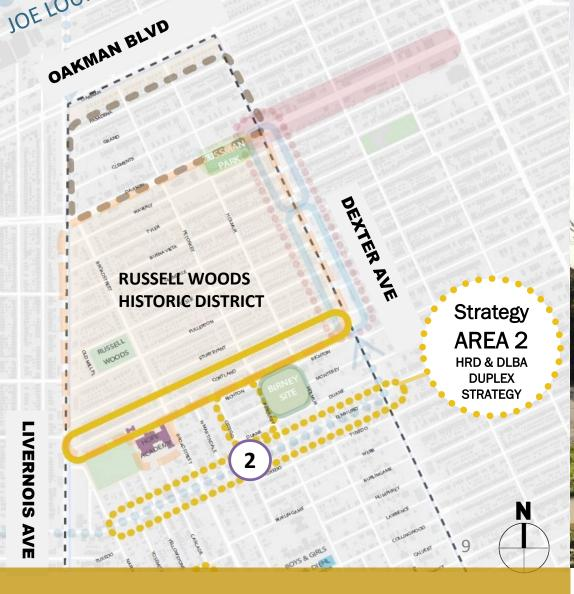





### HOUSING

#### This Year - 10

DLBA Rehab & Ready Homes will be renovated on the southern border of the Russell Woods Historic District

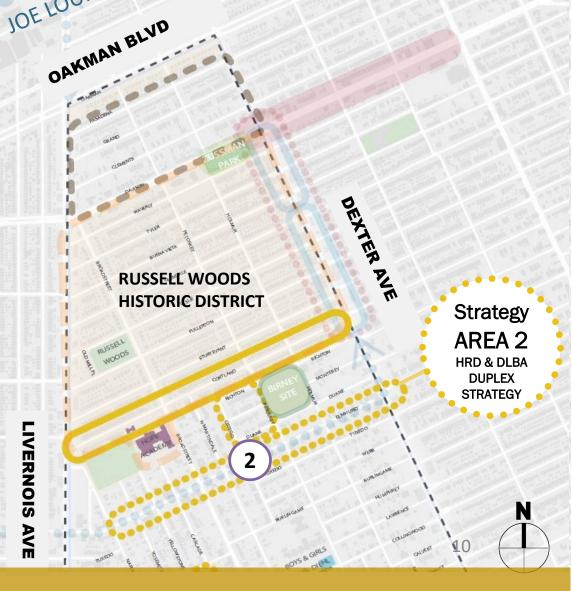




# HOUSING

#### In 2021

HRD & DLBA to create a Duplex Rehab Strategy in Nardin Park STABILIZING AND
REHABBING DUPLEXES IN
NARDIN PARK





### HOUSING

#### In 2021

HRD & DLBA to create a Duplex Rehab Strategy in Nardin Park Three tier duplex strategy in Nardin Park Strategic Neighborhood Fund

DLBA/HRD

**Ownership** 

**Timeline** 

**Planning Q1-Q2 2021** 

10

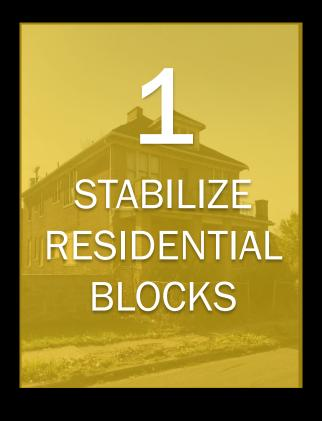


# AFFORDABLE HOUSING

The Housing and Revitalization Department is working with building owners to Preserve Affordable Housing Units in Nardin Park.

#### Russell Woods / Nardin Park Neighborhood Framework

#### FINAL RECOMMENDATIONS











# ZUSSMAN PARK

#### Key Considerations:

- Proximity to Neighborhood Amenities
  - Local Retail
  - Transportation
- Proximity to Residents + Neighborhood Schools
- Pedestrian and Community Safety



## ZUSSMAN PARK

MOVING BASKETBALL AND PLAY EQUIPMENT AND ADDRESSING CRIME/SPEED







MOVING BASKETBALL AND PLAY EQUIPMENT AND ADDRESSING CRIME/SPEED





ZUSSMAN PARK Moving basketball court and play equipment and adding noise berms Parks Improvements Program

City of Detroit- GSD Ownership

Planning 3Q 2019, Construction 1Q 2020 Timeline



# ZUSSMAN PARK

Moving basketball court and play equipment and adding noise berms Parks Improvements Program

City of Detroit- GSD Ownership

Planning 3Q 2019, Construction 1Q 2020 Timeline

#### Russell Woods / Nardin Park Neighborhood Framework

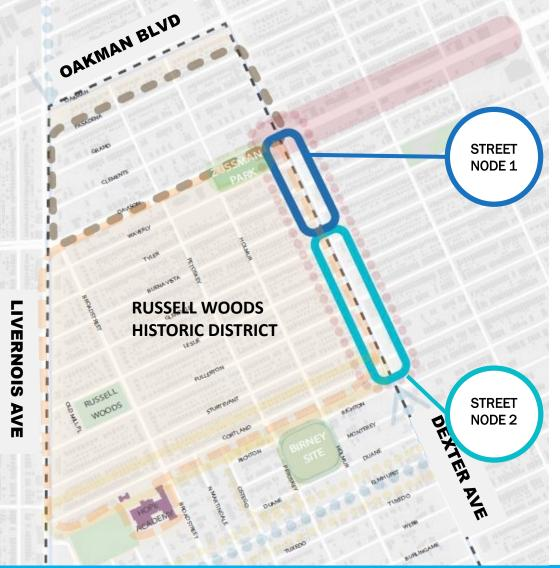
#### FINAL RECOMMENDATIONS



**ENHANCE** ZUSSMAN PARK











## STREETSCAPE

#### **Key Considerations:**

- Dexter Avenue Improvements via the Road Bond
- Provide Safe Paths of Travel for Pedestrians
- Enhance Character of Local Business Area
- Adjacent Residential Area





ENHANCE EXISTING STREETSCAPE – 5 LANES NODE 2 – DEXTER AT FULLERTON



**Streetscape Improvements to Dexter Avenue – 5 LANES** 

Streetscape Bond

**City of Detroit- DPW** 

**Ownership** 

Planning 3Q 2019/ Construction 1Q 2020

Timeline






**Gateways into the Russell Woods Historic District Streetscape Bond** 

City of Detroit- DPW

Ownership

Planning 3Q 2019/ Construction 1Q 2020 Timeline





**Gateways into the Russell Woods Historic District Streetscape Bond** 

City of Detroit- DPW Ownership

Planning 3Q 2019 Construction 1Q 2020 Timeline



**Gateways into the Russell Woods Historic District Streetscape Bond** 

City of Detroit- DPW Ownership

Planning 3Q 2019 Construction 1Q 2020 Timeline



**Gateways into the Russell Woods Historic District Streetscape Bond** 

City of Detroit- DPW Ownership

Planning 3Q 2019 Construction 1Q 2020 Timeline



# DEXTER AVENUE RETAIL



#### PROVIDE NEAR-TERM POP-UP COMMERCIAL OPPORTUNITY DEXTER AT TYLER



# DEXTER AVENUE RETAIL

Pop Up programming on Dexter Avenue to support local businesses Proposed Retail Programming Strategy

City of Detroit-PDD, DEGC, Invest Detroit
Ownership

Planning 3Q 2019
Timeline

27


Russell Woods / Nardin Park Neighborhood Framework

#### FINAL RECOMMENDATIONS



**ENHANCE** ZUSSMAN PARK











# THE ARTS ON DEXTER AVENUE

Dexter Avenue Murals are coming this summer! Community engagement meeting schedule for June 2019.













# THE ARTS ON DEXTER AVENUE

Murals on Dexter Avenue
City Walls Program
City of Detroit- DPW

**Ownership** 

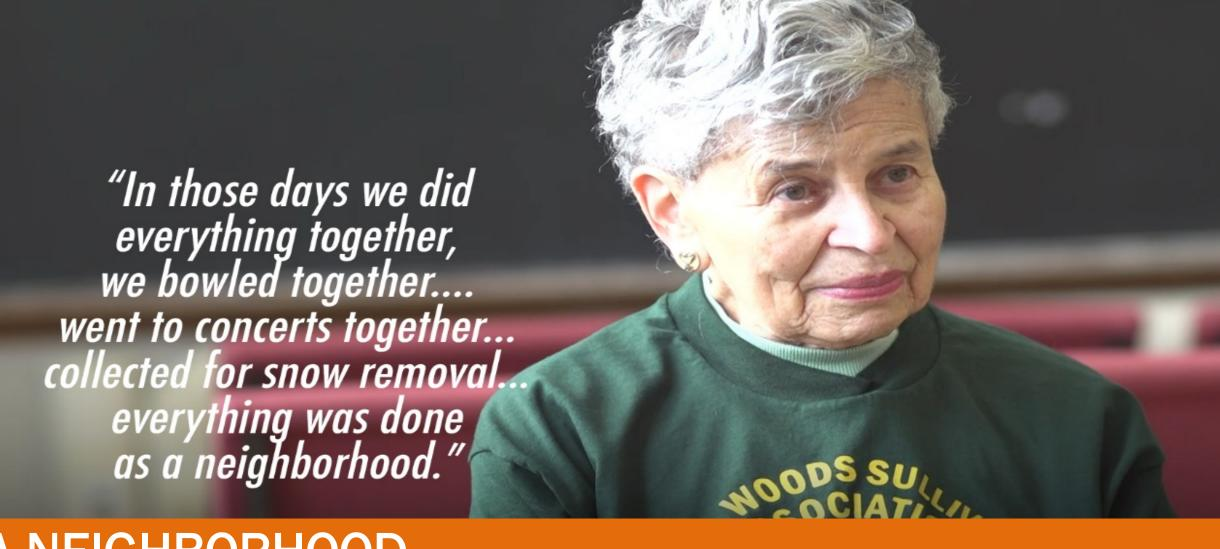
Planning 3Q 2019 Completion 4Q 2019 Timeline





#### A NEIGHBORHOOD RICH OF CULTURAL HISTORY

Building upon the memories of culture and heritage in Russell Woods + Nardin Park



#### A NEIGHBORHOOD RICH OF CULTURAL HISTORY

Jacque Nickerson

Memories of Russell Woods + Nardin Park
from Residents

"We had a soul food restaurant...
a high end soul food restaurant on Dexter and everyone went there from the neighborhood."

A NEIGHBORHOOD RICH OF CULTURAL HISTORY

**Dr. James Boyer**Memories of Russell Woods + Nardin Park from Residents







Edward Vaughn, chairman of Forum '66 and owner of Vaughn's Book Shop, headquarters for the Convention, propagandizes for the program.

NEGRO DIGEST Jane 1967

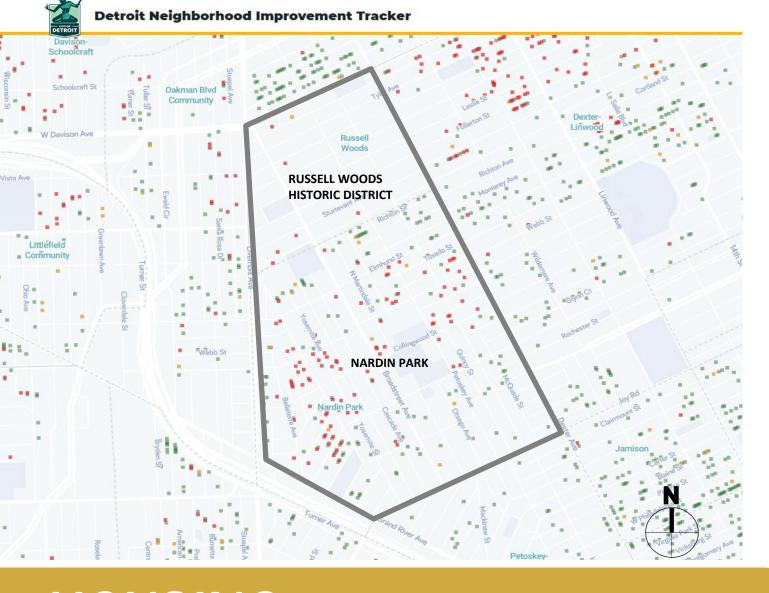


#### A NEIGHBORHOOD RICH OF CULTURAL HISTORY

Building upon the memories of the past in Russell Woods + Nardin Park

# **Upcoming Action Meetings**

Project	Meeting Date	Focus area	City Contact	Program
Housing	June 29 <sup>th</sup> , 2019 11-3PM <b>DLBA Open House</b> Broadstreet Presbyterian <b>Resource Fair</b> July 2019	Russell Woods/ Nardin Park	Detroit Land Bank Authority	DLBA Sales (Own it Now, Auction, Side Lot)
Zussman Park	<b>Zussman Park Kickoff</b> Today, June 13 <sup>th</sup> , 2019 Ebenezer AME Church	Zussman Park	General Services Department	Park Improvements Plan
Dexter Streetscape	July 2019	Dexter Avenue	Department of Public Works	Streetscape
Arts + Heritage	City Walls Murals Visioning June 20 <sup>th</sup> 2019 3-5 PM Eleos Coffee	Dexter Avenue	General Services Department	City Murals Program



- 1. Go to: www.detroitmi.gov/demolition
- 2. Scroll Down to: <u>Detroit</u>
  <u>Neighborhood Improvement</u>
  <u>Tracker</u>
- 3. Type in the address on the lower right side of the map
- 4. Select data you wish to see
- 5. For mobile users: you can click the target like symbol in the upper left to activate GPS and the map will zoom to where you are.

HOUSING DEMOLITION

Check out our demolition website for updates related to residential demolitions