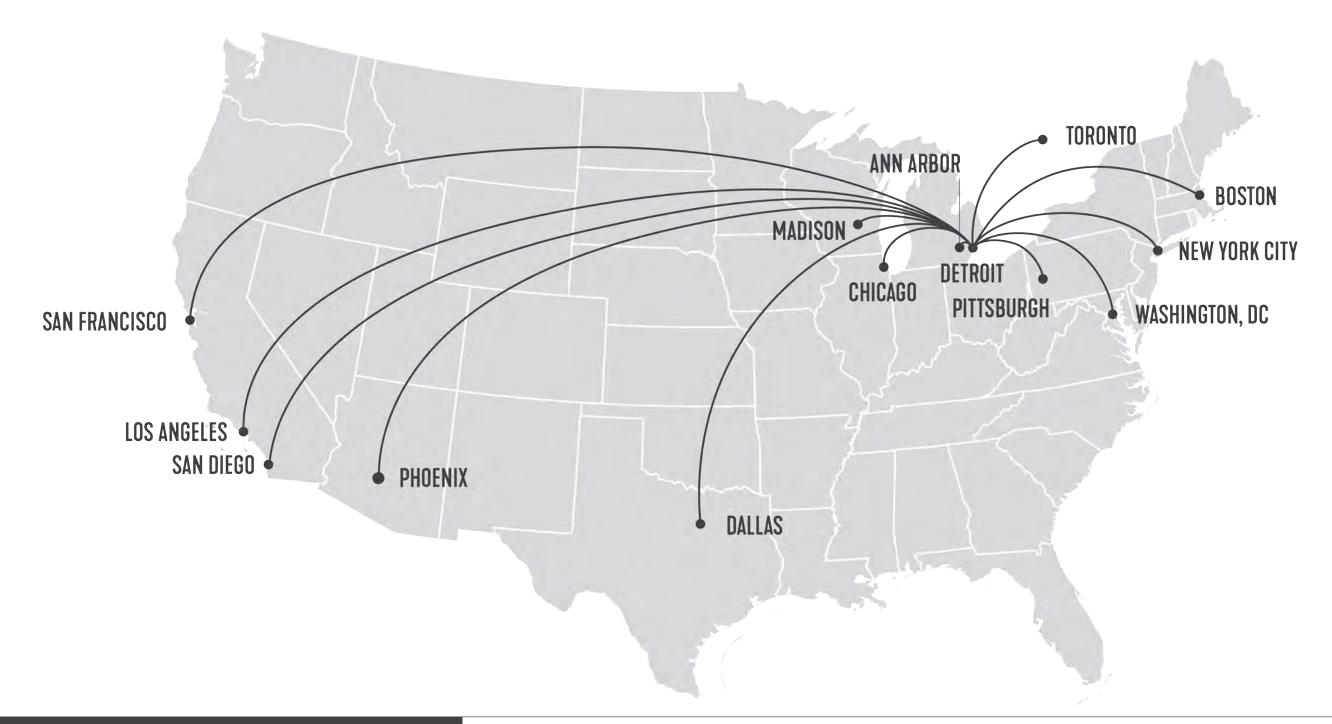




WE ARE NATIONAL













WE ARE INTERNATIONAL

WORLD BANK | URBAN DEVELOPMENT STRATEGY

LEVERAGING URBANIZATION IN SOUTH ASIA

MANAGING SPATIAL TRANSFORMATION FOR PROSPERITY AND LIVABILITY

South Asia's urban population is poised to grow by almost 250 million people by 2030. If recent history is any guide, this increase could propel the region toward greater economic growth and prosperity. Between 2000 and 2011 the region's urban population expanded by 130 million—more than the entire population of Japan. The growth benefits associated with urbanization also increased. South Asia made good strides in achieving greater prosperity, with the increase in productivity linked to the growing number of people living in the region's towns and cities. Average GDP per capita in the region grew by almost 56 percent during 2000–2012, from \$2,560 to \$4,000, for average annual growth of more than 3.8 percent. At the same time, absolute poverty declined from one in two people living on less than \$1.25 a day in 1999 to less than one in three in 2010. Urbanization thus presents South Asian countries with an opportunity to transform their economies and join the ranks of richer countries in both prosperity and livability.

South Asia can gain from urbanization by fostering productivity through the agglomeration of both people and enterprises in its towns and cities. One shortcoming, however, has been the inadequate provision of infrastructure and basic urban services. Two others are insufficient housing and a failure to deal with pollution. A key characteristic of urbanization is that agglomeration economies, which are the unintended benefits that firms and workers experience from one another as they cluster together,² improve productivity and spur job creation, specifically in manufacturing and services. In South Asia, this process is clearly visible in the structural transformation of the region's economy, with manufacturing and services now accounting for more than 80 percent of GDP

In the long term, successful urbanization is accompanied by the convergence of living standards between urban and rural areas as economic and social benefits spill beyond urban boundaries. But these positive trends can be undermined by the pressures of urban population growth on infrastructure, basic services, land, housing, and the environment. Estimates suggest that at least 130 million of South Asia's urban residents live in slums and are disproportionately deprived of basic infrastructure and access to basic services.

80%

of South Asia's GDP is associated with Manufacturing and Services



56%

Growth in

regional

GDP per

capita



1 IN 2 PEOPLE

1999

Decline in

absolute

poverty

CURRENT AND PREDICTED SOUTH ASIA'S URBAN POPULATION INCREASE



CURRENT GROWTH: 130 MILLION (2000-2011



PROJECTED GROWTH: 250 MILLION (2015-2030)



WE ARE INTERNATIONAL US STATE DEPARTMENT, UKRAINE URBAN REDEVELOPMENT AND INDUSTRIAL ADAPTIVE REUSE LVIV Kyiv POLTAVA KHMELNYTSKY LUHANS'K KHARKIV TERNOPIL SLOVAKIA IVANO-CHERKASY Dnipro FRANKIVS'K VINNYTSYA ZAKARPATTYAL DONETS'K KIROVOHRAD HUNGARY DNIPROPETR CHERNIVTS Zaporizhzhya MYKOLAYIV ODESA Chisimau ZAPORIZHZHYA RUSSIAN FEDERATION D D ROMANIA AUTONOMOUS REP. OF CRIMEA







WE ARE INFORMED

NATIONAL AND INTERNATIONAL ADAPTIVE REUSE TRENDS



Powell Steam Plant Birmingham, AL



Ingenuity Fest Cleveland, Ohio



Seaholm Austin, TX



Navy Yard Philadelphia, PA



Gas Works Park Seattle, Washington



Dubuque Riverfront Dubuque, IA



Holzmarkt Berlin, Germany



SteelStacks Bethlehem, PA



Beloit Powerhouse Beloit, WI



Gold Medal Park Minneapolis, MN



Ghirardelli Square San Francisco, CA



Rheinpark Duisburg, Germany



Duisburg-Nord Landscape Park Duisburg, Germany



Hazelwood Green Pittsburgh, PA



Zollverein Essen, Germany



RDM Rotterdam, Netherlands



Kraftwerk Berlin, Germany



Manufaktura Lodz, Poland



Energy Innovation Center Pittsburgh, PA



7800 Susquehanna Pittsburgh, PA



Lawrenceville Tech Center Pittsburgh, PA



Keystone Commons Pittsburgh, PA



Tate Modern London, UK



De Ceuvel Amsterdam, Netherlands



IBA Emscher Park Emscher, Germany



Lingotto Torino, Italy



Battersea London, UK



IBA Hamburg Hamburg, Germany



WE ARE LOCAL

WE'VE PLANNED WITH YOU



A CITY OF MULTIPLE EMPLOYMENT DISTRICTS

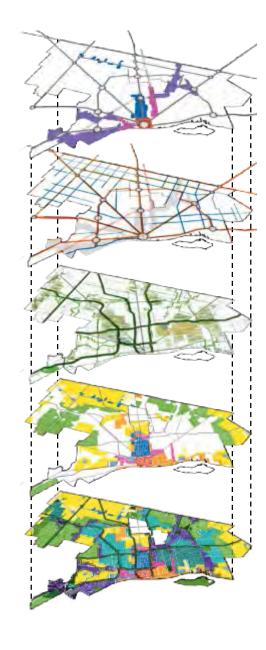
A CITY CONNECTING
PEOPLE TO OPPORTUNITY

A GREEN CITY WHERE LANDSCAPES CONTRIBUTE TO HEALTH

A CITY OF DISTINCT, ATTRACTIVE NEIGHBORHOODS

50 YEAR LAND USE VISION

The four transformative ideas provid the basis for the future land use vision.



DETROIT FUTURE CITY

Developed to formulate strategic decision-making tools through research, analysis, and engagement integrated community insight with objective analyses and planning.







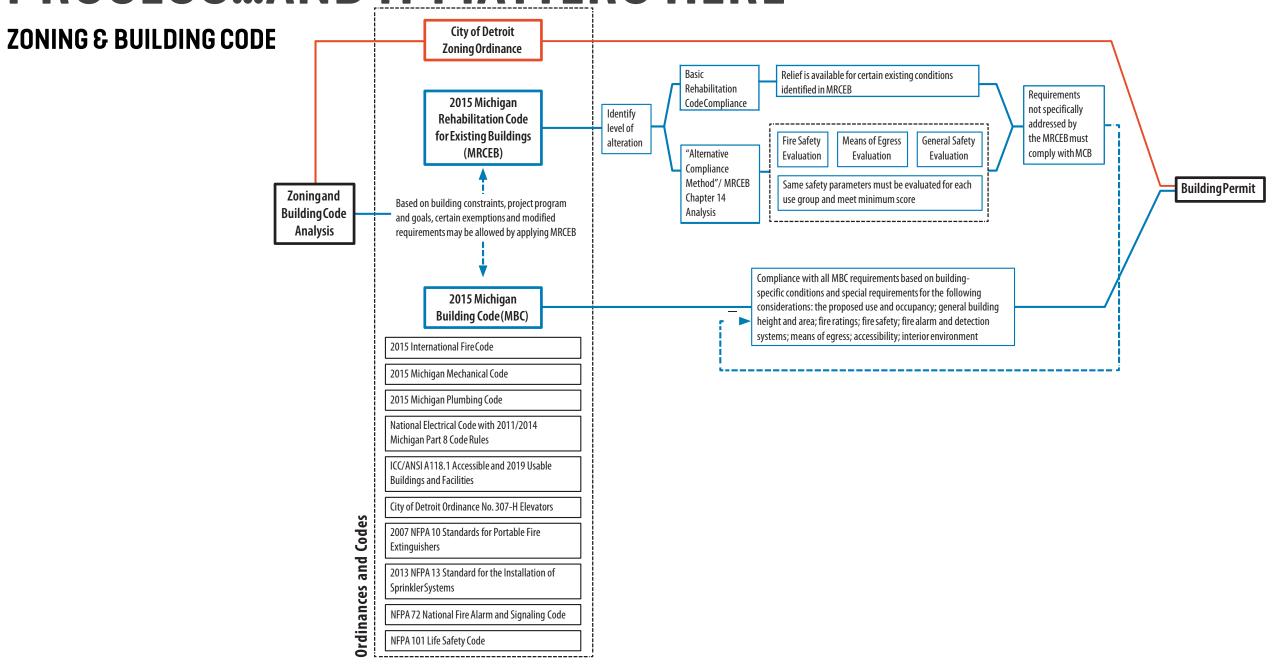


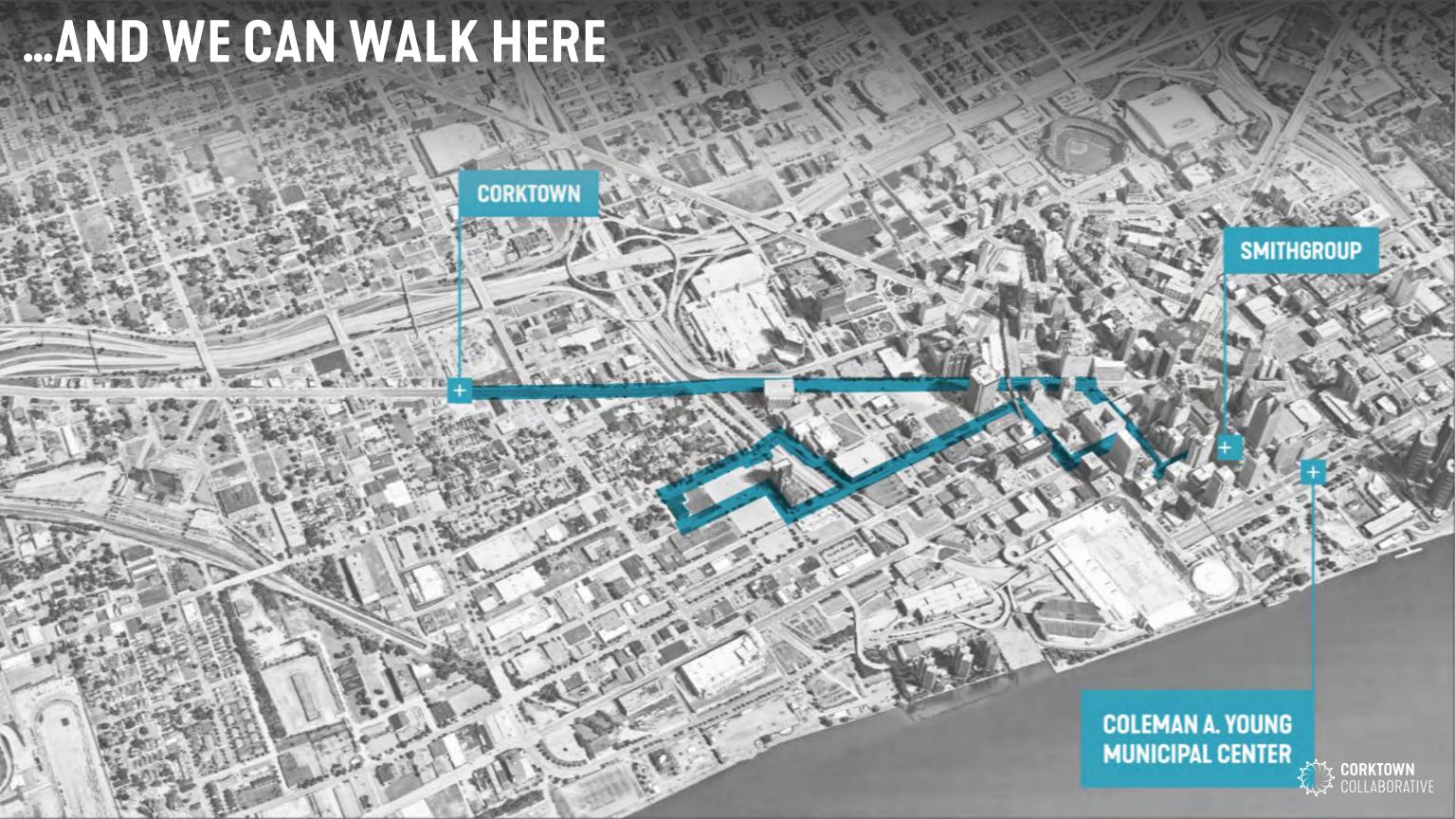






WE UNDERSTAND DETROIT'S DEVELOPMENT & REGULATORY PROCESS...AND IT MATTERS HERE




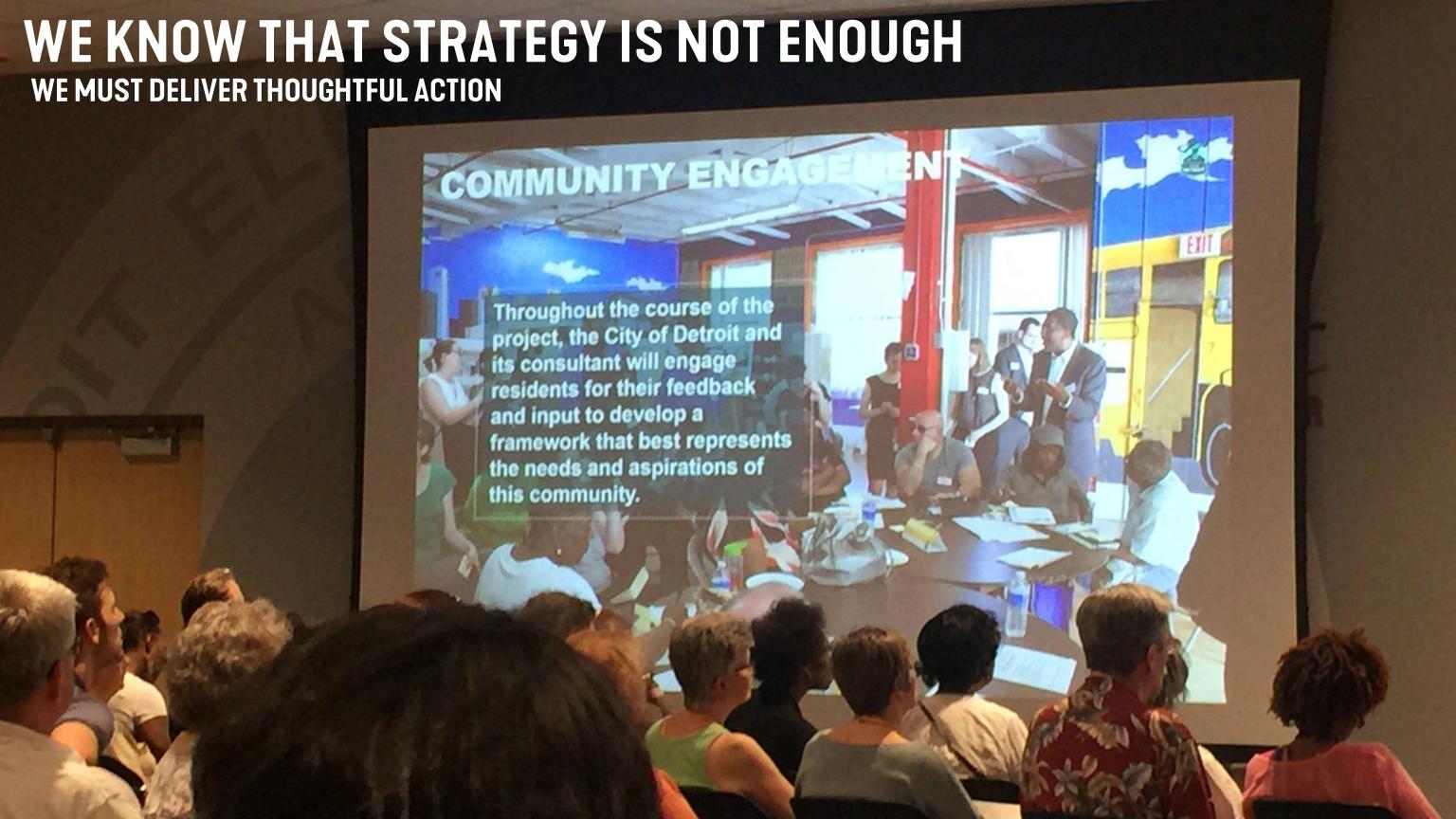




WE KNOW OUR PAST, PRESENT & FUTURES CO-EXIST




































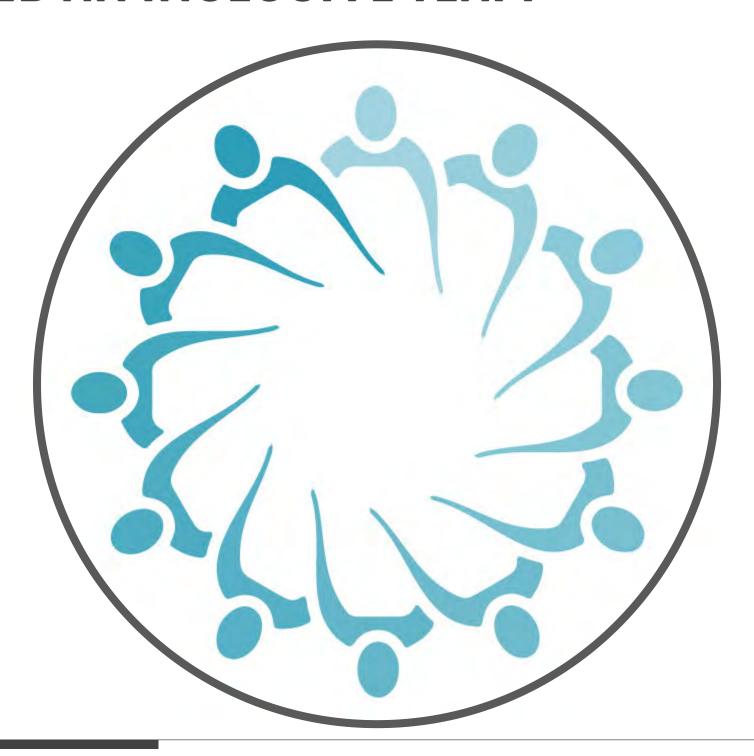














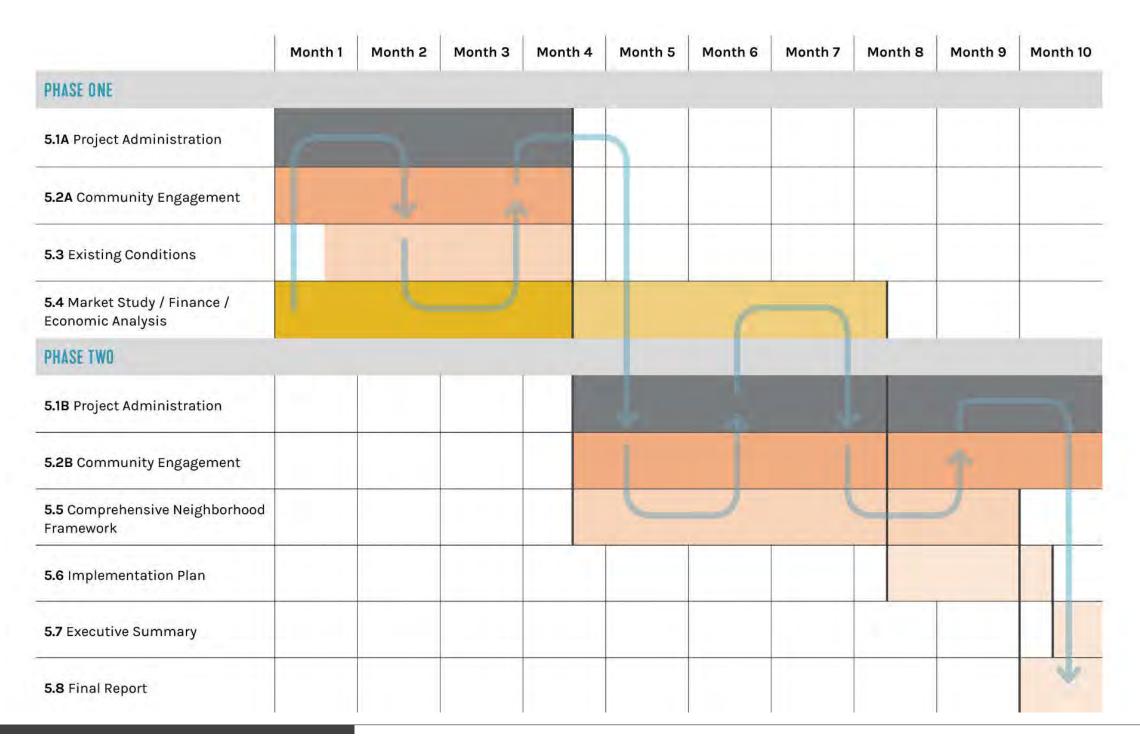






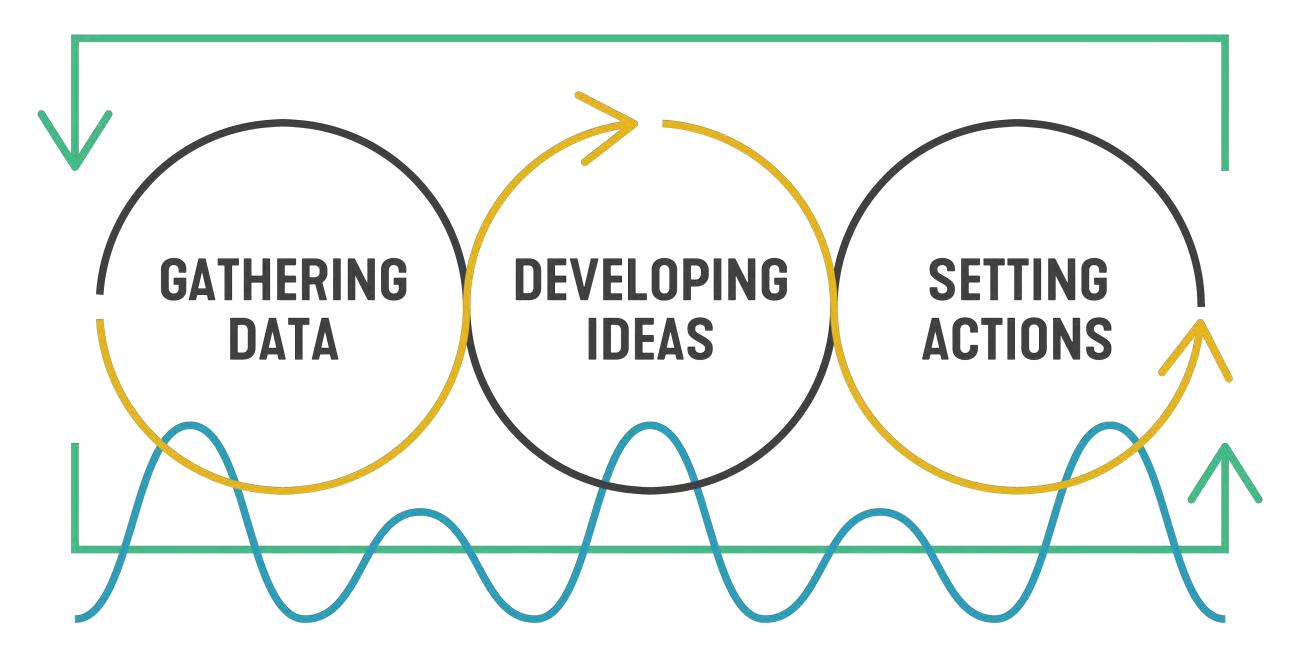


CHARGING FORWARD





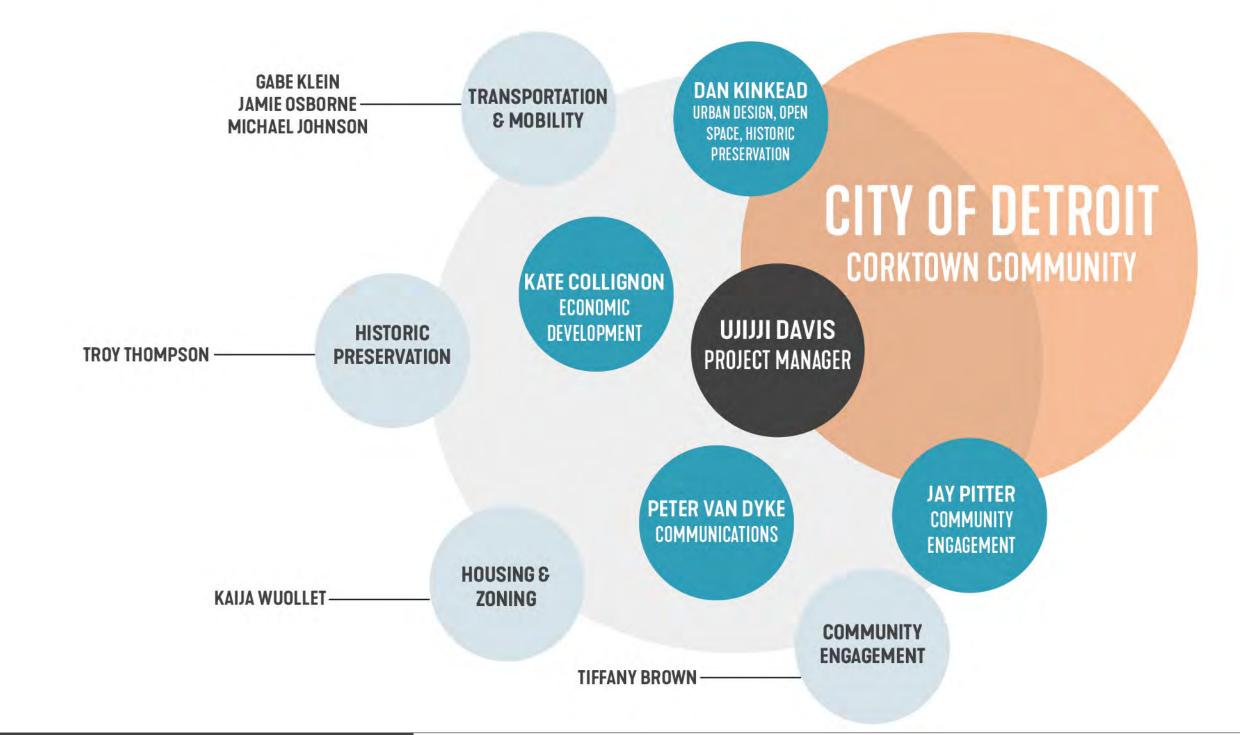
CHARGING FORWARD



COMMUNITY ENGAGEMENT



CHARGING FORWARD






ABOUT HRSA

ECONOMIC DEVELOPMENT & REAL ESTATE CONSULTING









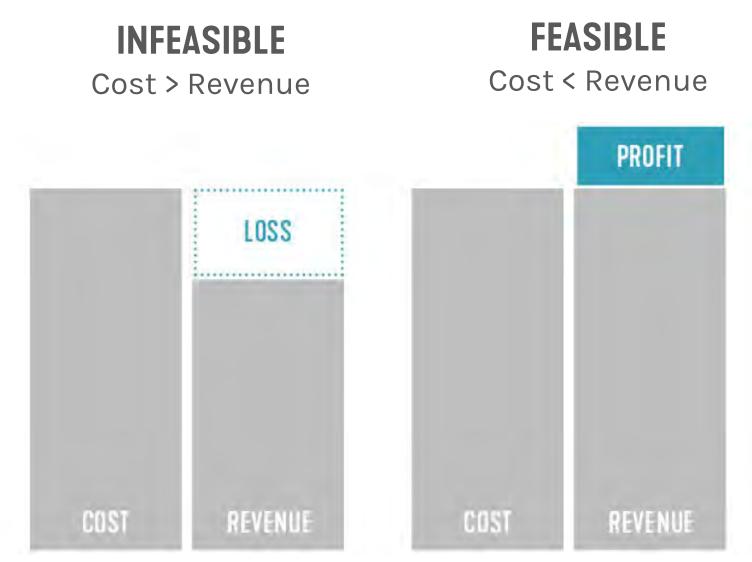






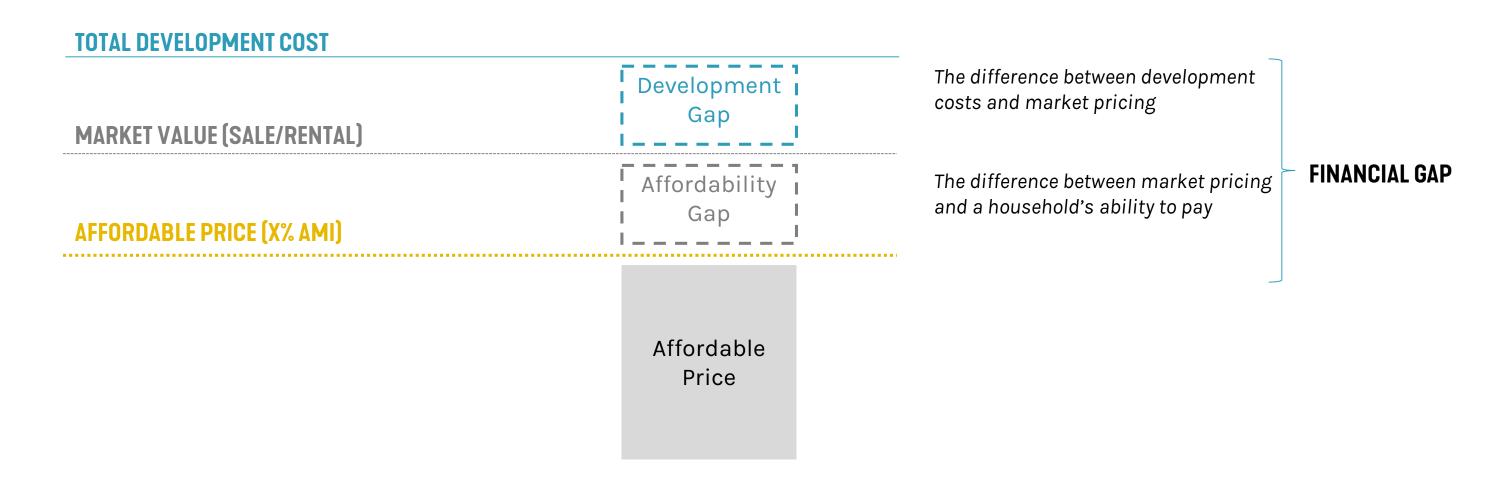
ABOUT HREA

ECONOMIC DEVELOPMENT & REAL ESTATE CONSULTING



We develop strategies to shape and catalyze private investment that can achieve public goals using the fundamentals of economic development.

DEVELOPMENT VS. AFFORDABILITY GAP



We develop strategies to shape and catalyze private investment that can achieve public goals using the fundamentals of economic development.



CITY OF MILWAUKEE

TRANSIT-ORIENTED DEVELOPMENT & AFFORDABILITY STRATEGY




















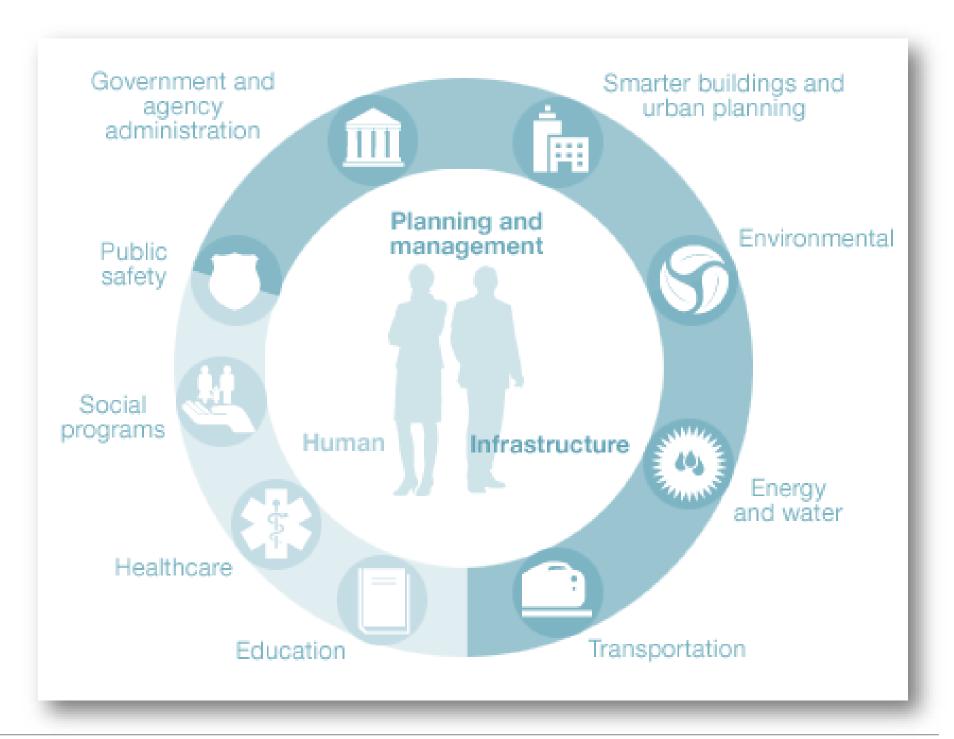







COORDINATING MOBILITY

It's Complicated...

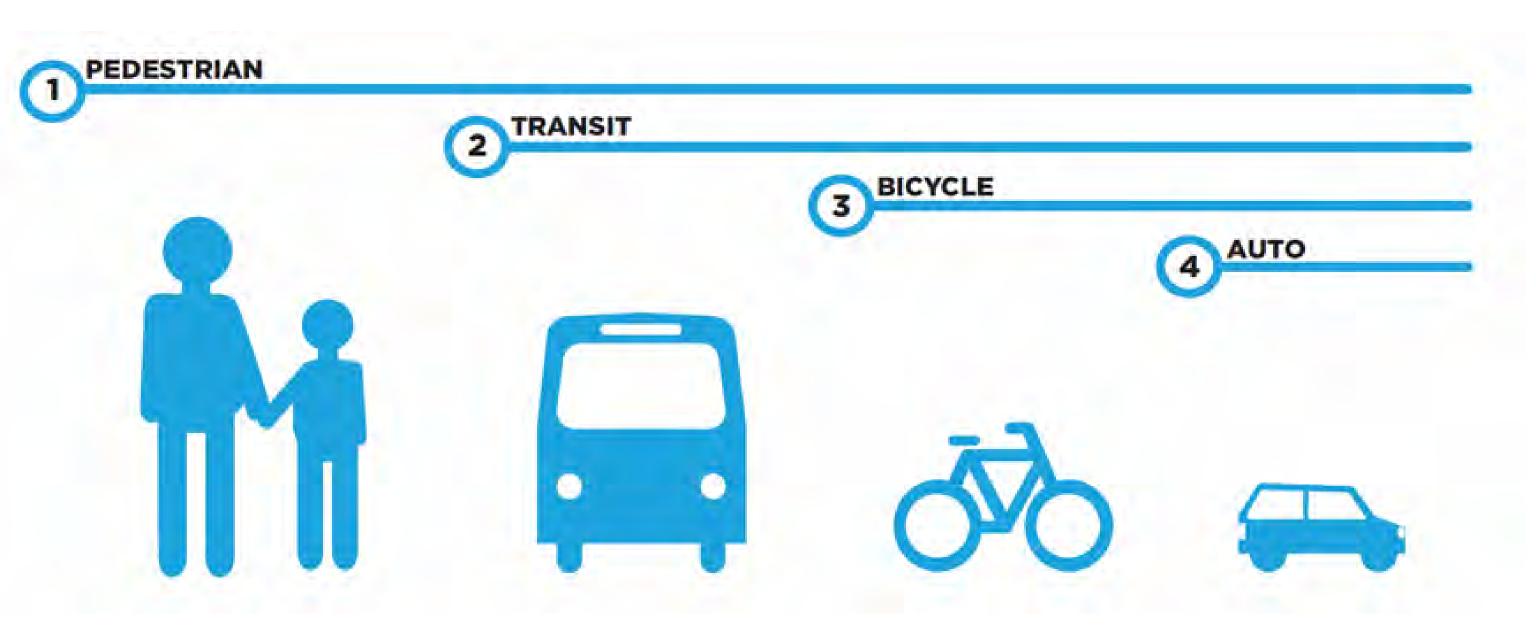






COMPLETE STREETS POLICY, CHICAGO

PEOPLE COME FIRST







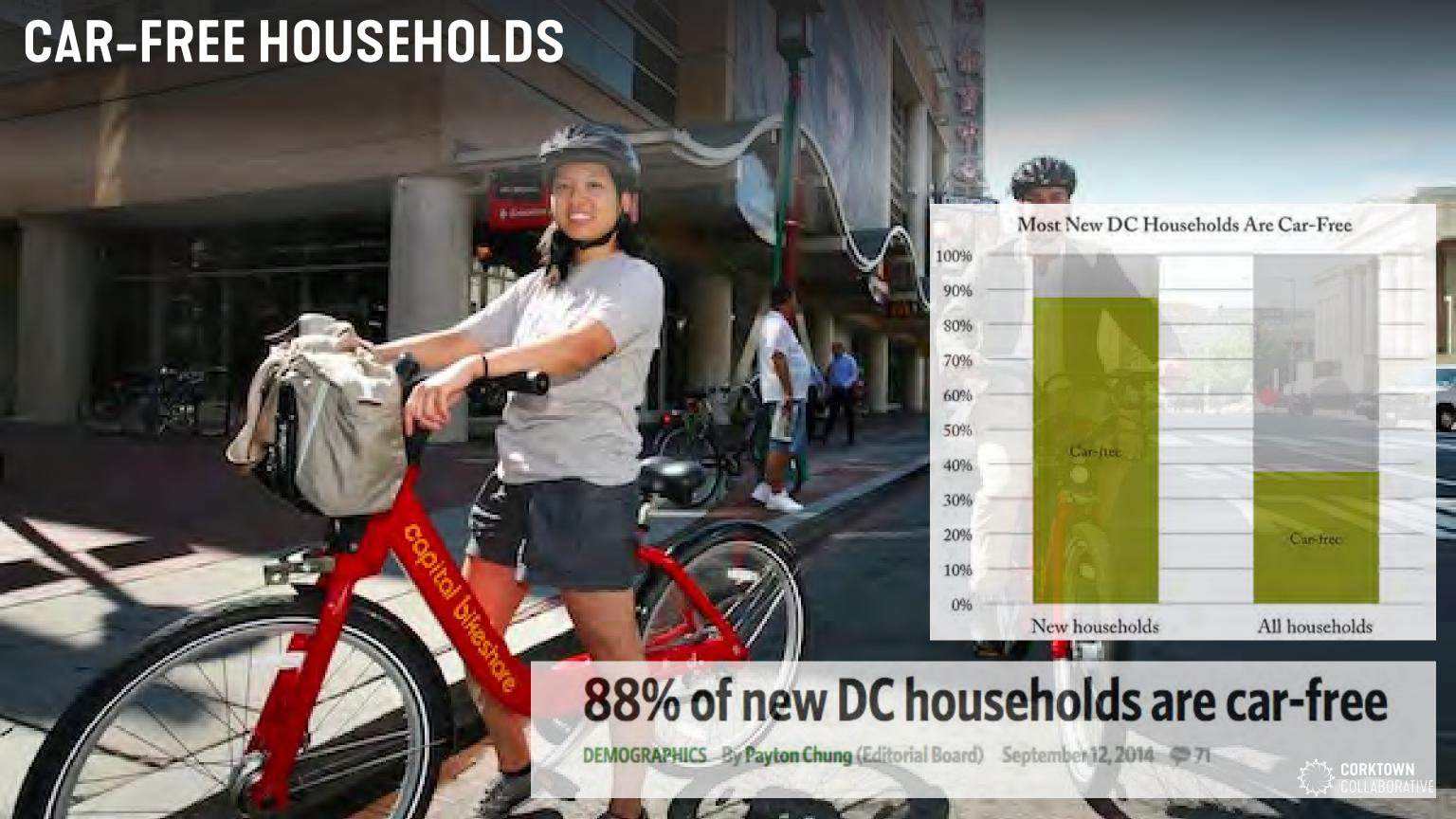
Department of T





Design Guidelines





OWNERSHIP? OR CONNECTION?





ACCESS

MOBILITY

PROXIMITY

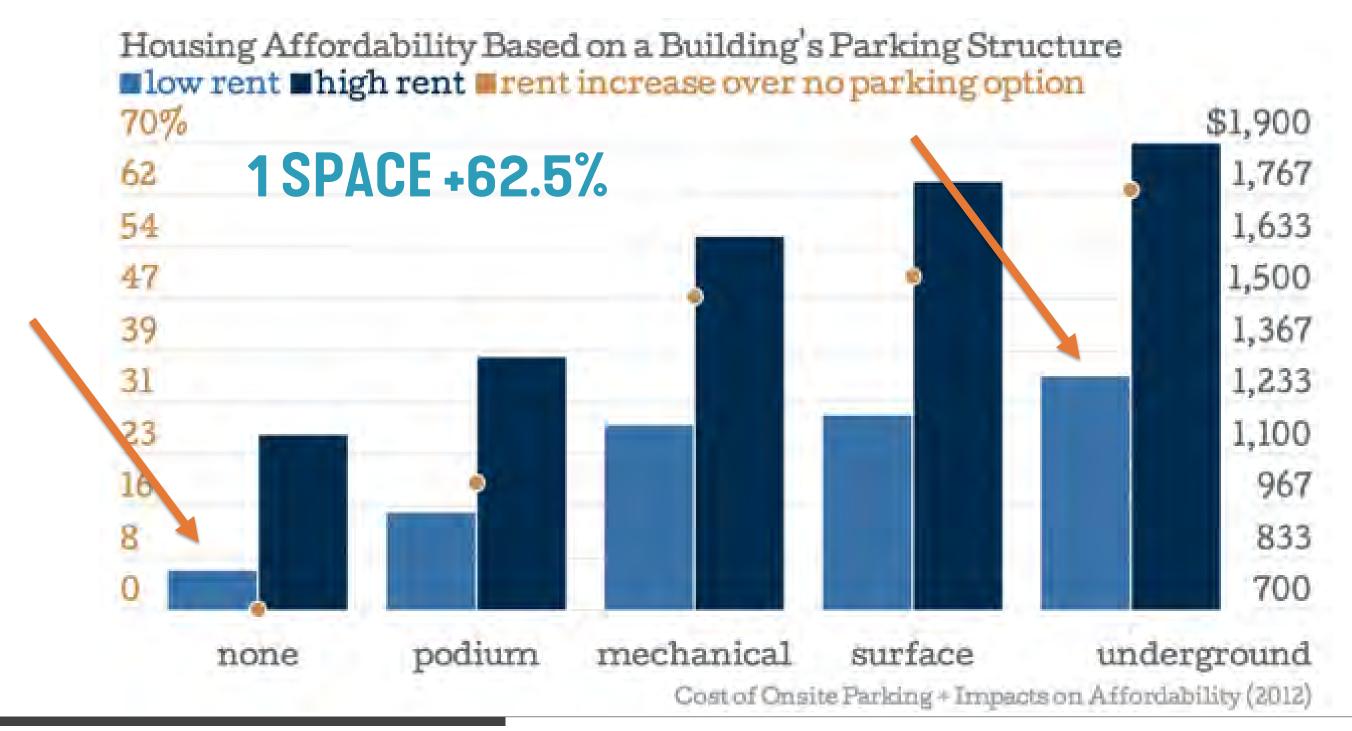
CONNECTIVITY

-\$7 TRILLION/YR





PARKING: THE EFFECT ON AFFORDABILITY





LADOT'S CORE PRINCIPLES FOR TRANSPORTATION HAPPINESS











ACCESSIBILITY

RELIABILITY

SAFETY & COMFORT

CULTURE & COMMUNITY

EQUITY & TRANSPARENCY

Freedom to Get Around

I have the flexibility to select among safe, easy-to-understand, and universally-designed options to help me get to where I need to be in a timely manner.

Freedom from Disruptions

I can get where I need to go, when I need to go, with seamless infrastructure and responsive services, whether on my daily commute or on a spontaneous trip.

Freedom from Harm

I can enjoy my trip free from harassment and harm, using a safe, comfortable, and intuitive system.

Freedom to Connect

I feel connected to my neighborhood and can celebrate our city's cultural diversity and unique places.

Freedom from Exclusion

I can rely on LADOT to respect and empower communities through transparent decisionmaking and clear operations, to invest equitably, and to avoid disproportionate impact.

Do you have feedback on this document? Submit via email to ladot.innovation@lacity.org, or use the hashtag #TransportationHappiness or #TranspoHappiness on your favorite social media platform and tag @ladotofficial!











IDENTITY PRESERVATION

We, the undersigned property owners and residents in the "Corktown" community, oppose a historical designation for our area. SIGNATURE ADDRESS Bestrie Garnecki 1644 Lewerette 7-18 1661, Leventlo Mary Am Kerre













PINK ZONING/MIX TAPE ZONING















DETROIT WATER AND SEWERAGE DEPARTMENT

Important Information from Detroit Water and Sewerage Department (DWSD)

Water & Sewer Pipeline Inspections

In order to improve the service in your neighborhood, DWSD will be in your neighborhood over the next few months to conduct water & sewer pipeline inspections.

WHAT YOU SHOULD KNOW:

- Work is performed 7 a.m. to 7 p.m. weekdays.
 Work hours may extend to weekends from 8 a.m. to 4 p.m.
- Inspection teams may need to access your backyard to perform work. Please grant inspectors access to enclosed or locked areas (details on back of door hanger).
- Inspection teams will NEVER ask to access the inside of your home.
- Inspectors will carry ID, wear bright yellow vests and hard hats with logos that match work vehicles.
- Water and sewer questions? Call 313-267-8000 or log onto Improve Detroit SeeClickFix.



Water & Sewerage Department

Improving Detroit's water and sewer system together! Program managed by CIPMO

HOW YOU CAN HELP

- · Please unlock entry to all gates.
- If a fence is forbidding access to the work area, portions of the fence will be removed.
 The fence will be replaced to its original condition after work is completed.
- Please secure all animals during scheduled working hours.

Download the free Improve Detroit app through SeeClickFix for reporting concerns or complaints.





KNIGHT FOUNDATION























