Campau/Davison/Banglatown Neighborhood Framework Plan Community Meeting #4 March 6, 2019



Build inclusive, vibrant places with convenient, safe and pedestrian-oriented access to services and amenities.

Stabilize neighborhoods and strengthen existing community assets.

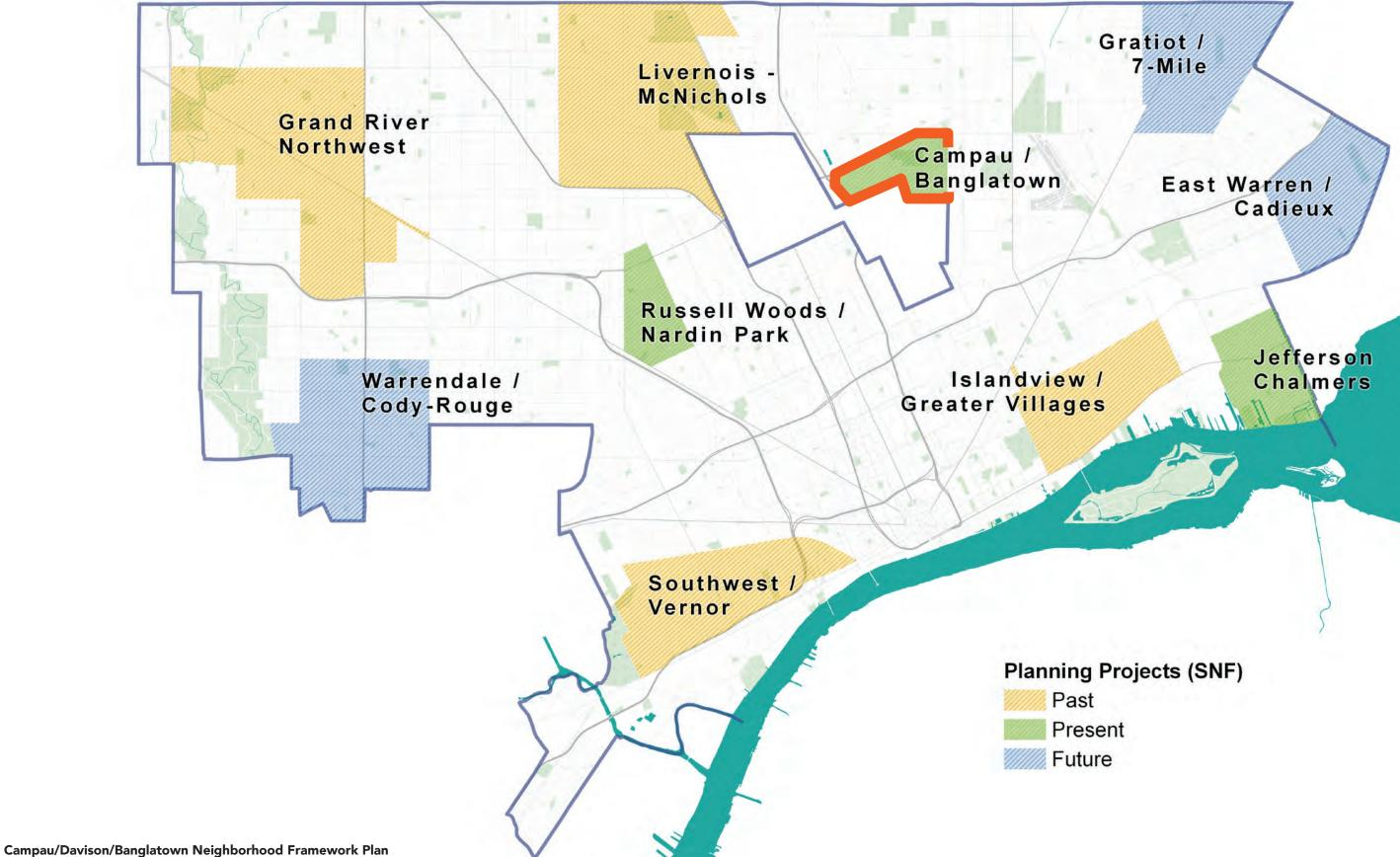


What Is a Plan?

A PLAN is a vision for residents and the City that guides future growth and investment in the neighborhood.



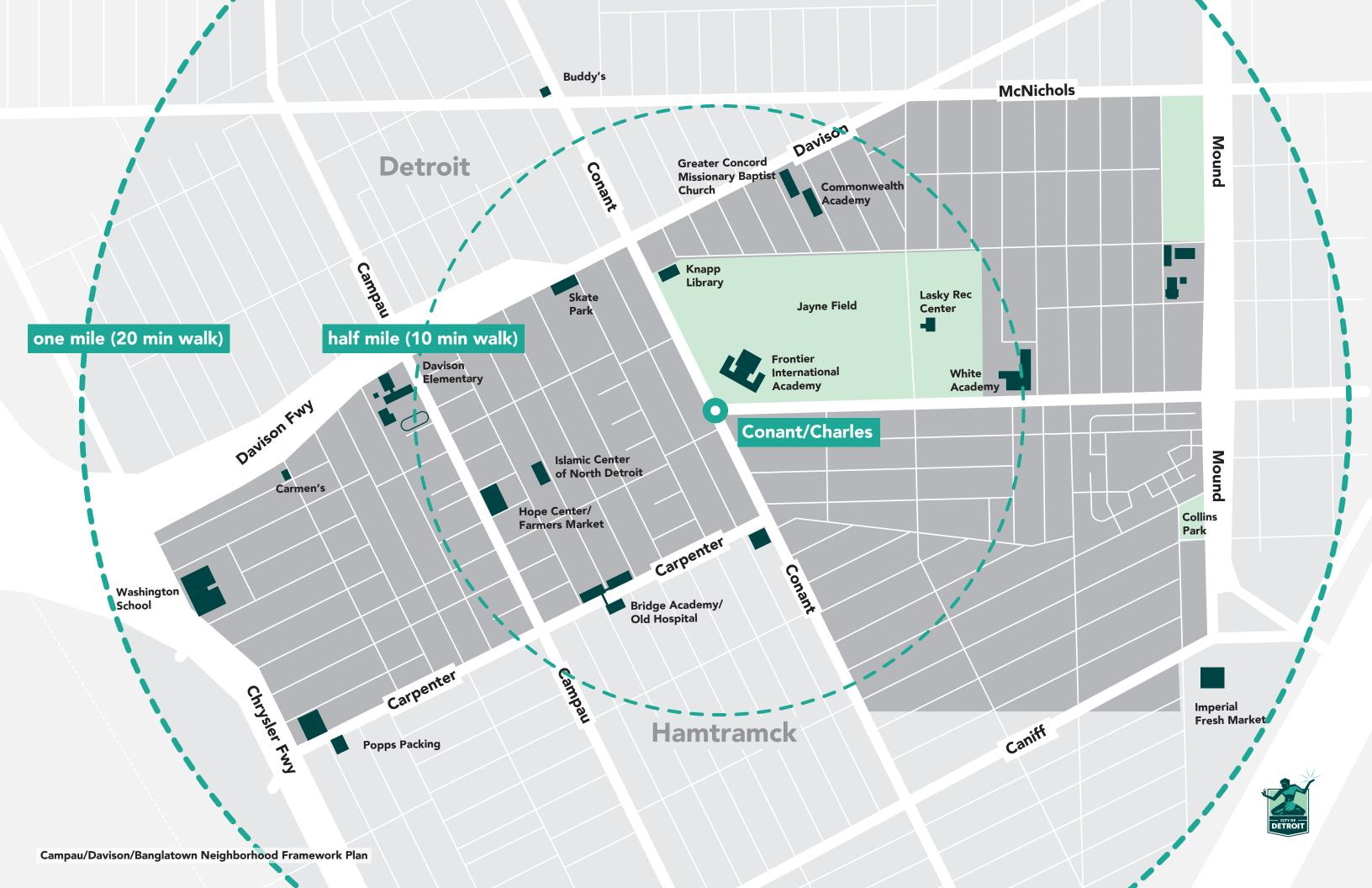
City Planning Projects



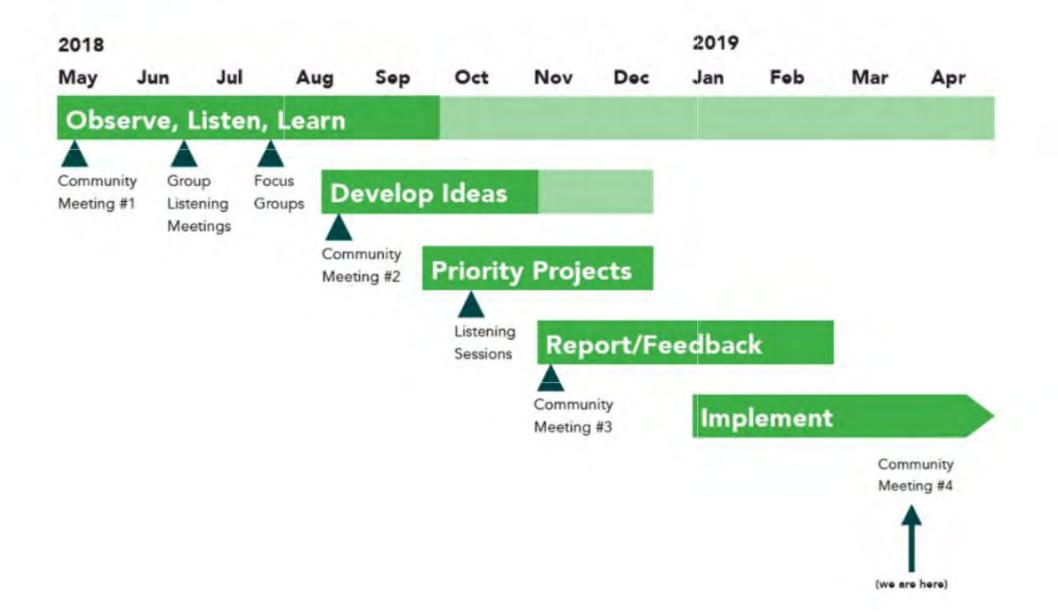


1





Project Schedule



May 8: Community Meeting #1



June 18: Artists

Campau/Davison/Banglatown Neighborhood Framework Plan

Antonia and an antonia an



June 18: East Davison Village

1999

2



June 19: Religious Organizations

EX



June 19: Farmers & Gardeners





June 19: Business Owners



July 12: Community Focus Group

Start Start



July 13: Women's Focus Group

sended states of the sender of the

april.

MELLO Mishrafs



July 12-14: Mobile Engagement

ela mira

DEVISOR Elementary

(313)60

THEFT IS THE THE

101.01.011.01011.0

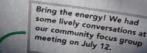
0



August 14: Community Meeting #2



September: Project Newsletter





What is this project?

The goal of the **Campau/Davison/Banglatown Neighbo Framework Plan** is to create a positive vision for East Dav Village and the communities around Jayne Field/Lasky Rec Center.

With input from community members nning and Deve

Campau/Davison/Banglatown Neighborhood Framework Plan

What project priorities

fom you and your neighbors this most important themes and

have we heard?

0

0

ed a lot fr





October 14: Listening Sessions

H2A



November 14: Community Meeting 3

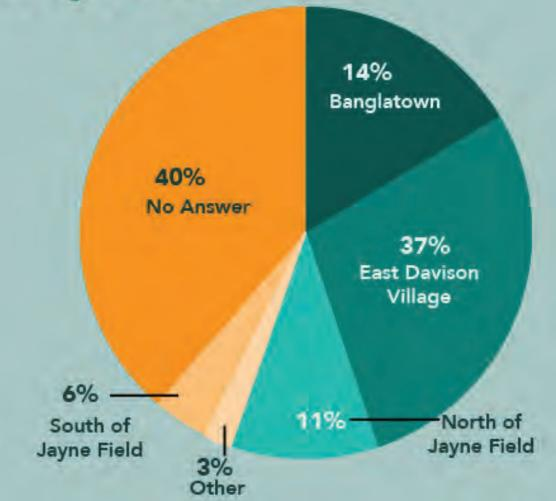


January 7: Office Hours



Community Meeting 3: Feedback

Neighborhood Representation





Safety First

of respondents said safe crossings are the highest priority in Streetscape & Connectivity Davison Elementary 88%

of respondents want to see the vacant lots near DE reused as community nodes

Community

88%

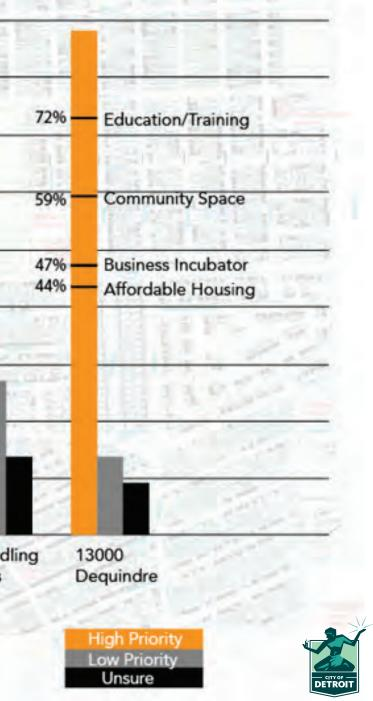
of respondents want 13000 Dequindre redeveloped with priority on education/training and community space



Community Meeting 3: Feedback

Open Space & Community Streetscape & Connectivity Nodes 100 90 80 70 60 50 -40 -30 -20 -10 -0 Conant East Cut Green-Slow Safe Jayne Davison Bundling Throughs Refresh West Davison ways Streets Crossings Elementary Lots Village **High Priority High Priority** Low Priority Low Priority Unsure Unsure

Housing & Economic Development



What Is Included in the Plan?

3 Planning Elements:

Streetscapes & Connectivity

Parks & Open Space

Neighborhood Stabilization & Economic Development





Streetscapes & Connectivity



Streetscapes & Connectivity

Road bond on Conant from **Davison to Carpenter**

Davison

Jayne Field

Lasky Rec

White Academ

Center

Davison Elementary

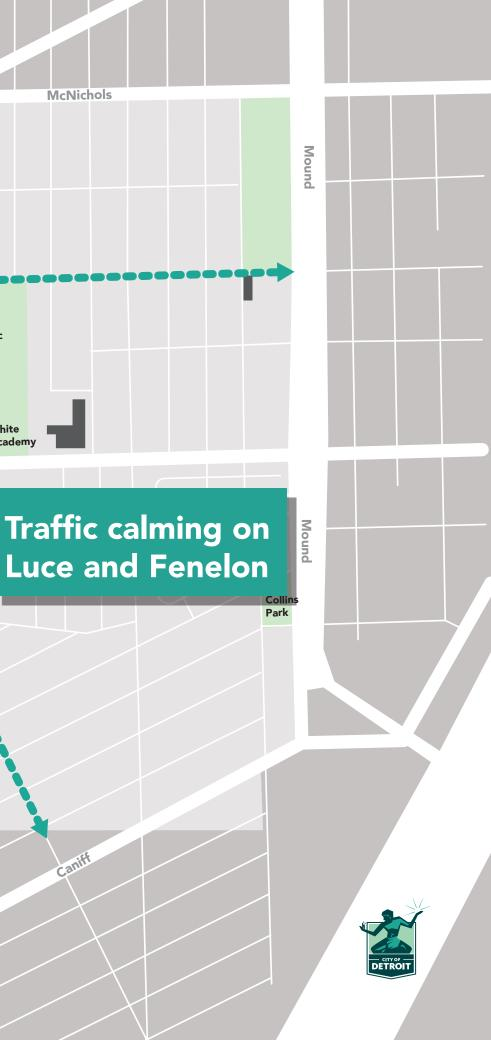
Resurfacing Campau from Davison to Carpenter

Chrysler Fwy

2n Ewy

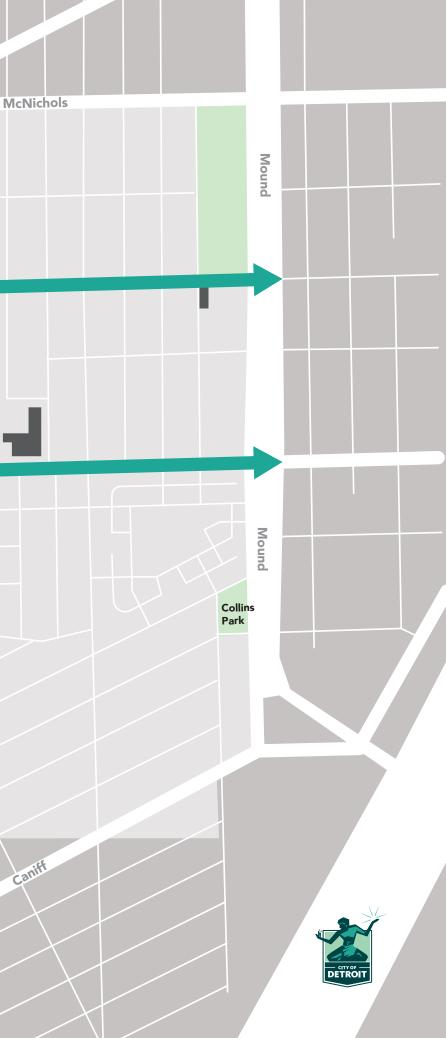
Bridge Academy/ Old Hospital

Knapp Library



East-West Connectors

Lawley and Halleck are the only Davis streets that go through the whole neighborhood. Luce Improving pedestrian crossings on Knapp Library Lasky Rec these streets is a priority! Jayne Field Center _ White Academ Davison Charles Elementary Davison FWY Bridge Academy/ Old Hospital 13000 Dequindre Chrysler Fwy





A REAL BALLER

Conant Streetscape Lawley Crossing: Before



Conant Streetscape Lawley Crossing: After



Conant Streetscape Halleck/Charles Crossing: Before

6667

THE

Campau/Davison/Banglatown Neighborhood Framework Plan



Conant Streetscape Halleck/Charles Crossing: After

892-66

THE

SHOP

HOIST CHEE ROAD TEST

FREE





Traffic Calming



Knapp Library Jayne Field Lasky Rec Center White Academy

Davison

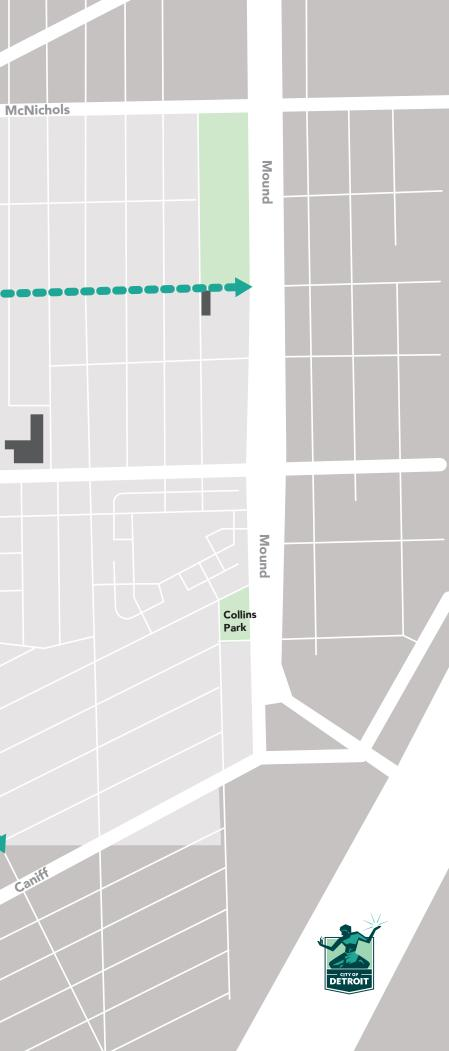
13000 Dequindre

Chrysler Fwy

Carpenter

Bridge Academy/ Old Hospital

Carp









Jayne Field Improvements Phase 1: 2019

Splash Pad + Play Areas

Pavilion





Jayne Field Improvements Phase 2

New Soccer Fields + Cricket Pitch



Multifamily Projects







Transfiguration Apartments



Carpenter Apartments

actro 21

Campau/Davison/Banglatown Neighborhood Framework Plan

MindhelliSt



Mielonupell St.

Carpenter Ave

MeDougallSt

Commercial/Mixed Use





12449 Conant: Before



12449 Conant: After

RESTAURANT

XAUAV



Neighborhood Stabilization & Economic Development



Neighborhood Stabilization North of Jayne Field

Land Bank Own It Now is a targeted sales program.

There are 10 total structures in this area.

Davison Elementary

Carpenter

13000 Dequindre

Chrysler Fwy

Bridge Academy/ Old Hospital

Knapp Library

Lasky Rec

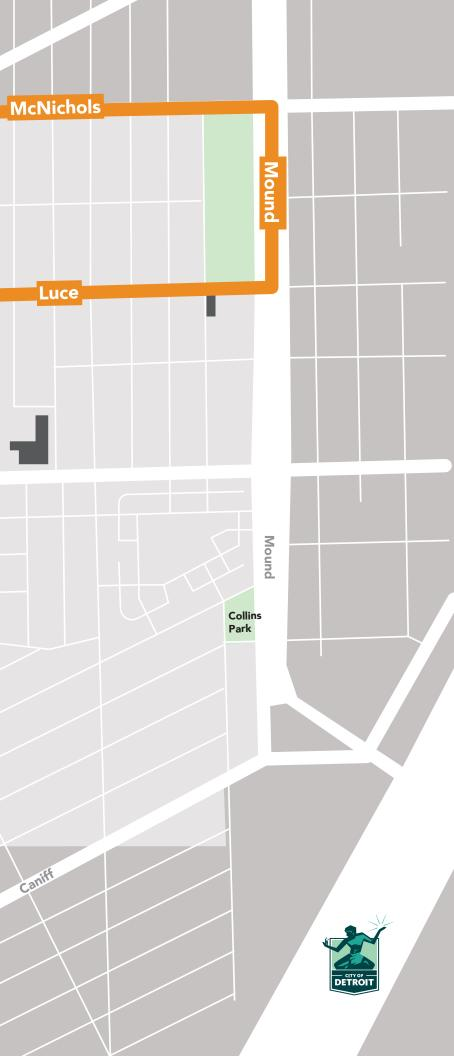
White Academy

Center

Jayne Field

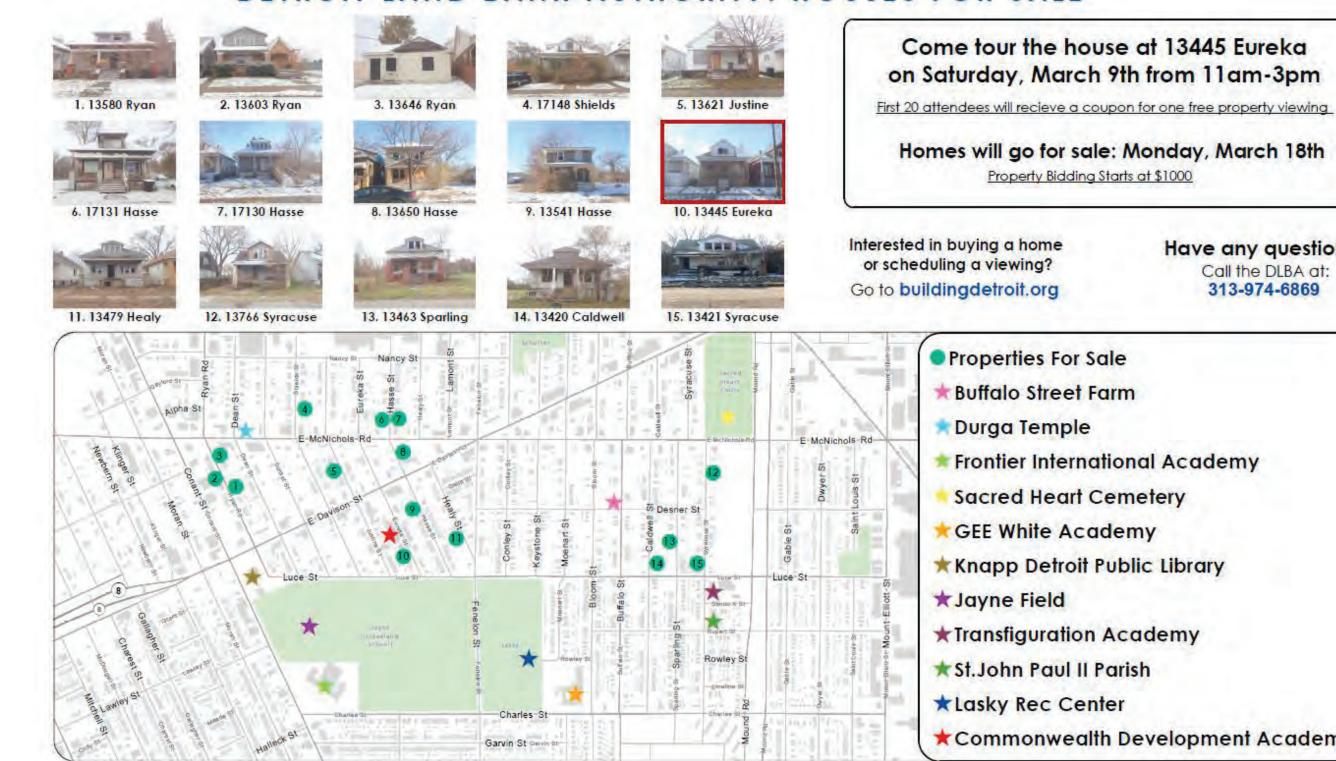


Davison FWY



Neighborhood Stabilization Own It Now

DETROIT LAND BANK AUTHORITY: HOUSES FOR SALE



Houses will need to be renovated and occupied after purchase Listing dates are subject to change. Please go to buildingdetroit.org for the most up-to-date listing info.

Homes will go for sale: Monday, March 18th

Have any questions? Call the DLBA at: 313-974-6869

★Commonwealth Development Academy



Neighborhood Stabilization Blight Removal

E Davison St

Telta St

lealy St

Red 1

UN

Desner Ave

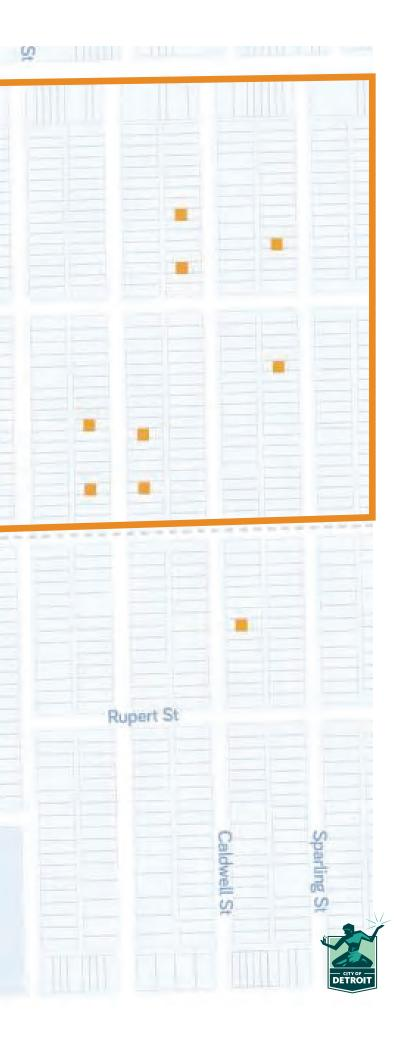
Jayne Playfield

79 structures will be demolished through the existing Blight Removal Program.

LUCE AVE

Sunset St.

Davison St



Neighborhood Stabilization East Davison Village

Davison Elementary



Chrysler Fwy

East Davison Village can be stabilized using existing DLBA programs and new pilot programs.

Davisol

Jayne Field

Lasky Rec

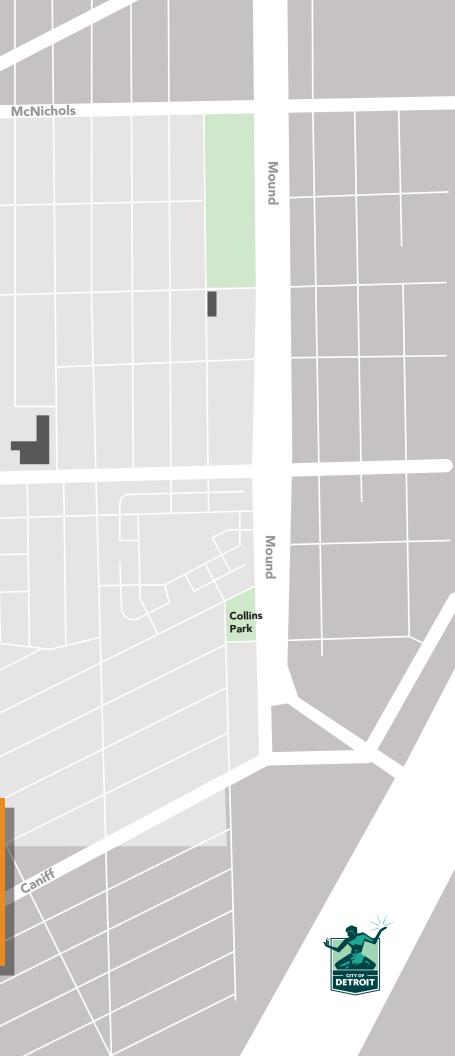
White Academy

Center

Knapp Library

Bridge Academy/ Old Hospital

Davison FWY



Neighborhood Stabilization Blight Removal

42 structures will be demolished through the Blight Removal Program.



Neighborhood Stabilization EDV Side Lot Program

Eligible residents can purchase side lots through the existing DLBA Side Lot Program.

You may have received a postcard in the mail already.



DLBA-owned Property





Future Development





Neighborhood Stabilization EDV Pilot Area

The area around Davison School will be the first to try new DLBA pilot programs.











Neighborhood Stabilization Stewardship Program

The area around Davison School will be the first to try new DLBA Stewardship pilot program. It builds on the existing side lot program.

The program will help residents lease or buy vacant land they are taking care of.

Stewarded Land Eligible Side Lot DLBA-owned Property







Neighborhood Stabilization Bundling Program

This area will also be first to try a new DLBA Bundling pilot program.

Bundles of 1 house and up to 8 vacant lots will be available by RFP.

Purchasers will improve the bundles for creative, productive uses.







Neighborhood Stabilization



Davison Elementary: Before

SCHOOL BUS

.



Davison Elementary: After

Campau/Davison/Banglatown Neighborhood Framework Plan

SCHOOL BUS

..



Neighborhood Stabilization Davison School Area

Let's improve the area around Davison School!

Our vision includes safe walking routes for kids, more homeowners and land stewards, and a strong sense of care for the neighborhood.



13000 Dequindre

1

- Co-

THE THE

1

THE PARTY AND A DESCRIPTION OF THE PARTY OF

Arcentat

The first priority is to stabilize the roof and clearboard the building.



What's Next?

DLBA Side Lots and Open Houses Jayne Field Splash Pad and Pavilion Conant and Campau Street Improvements RFP Process for 12449 Conant Further Engagement on Stewardship and Bundle Properties in EDV

6. Work with PTA and DPSCD on Davison School Yard

Imperial Fresh Market

Stay Connected

detroitmi.gov/CampauBanglatown

- Subscribe to the monthly newsletter
- Access the project document archive
- Shelby Howard, Project Manager howardshe@detroitmi.gov 313-628-0093
- Ernest Johnson, District 3 Manager johnsonErn@detroitmi.gov 313-348-8464

