## Campau/Davison/Banglatown Neighborhood Framework Plan

**Community Meeting 3 November 14, 2018** 



- In This Presentation...
- 1. Planning Goals
- 2. Where is the Planning Area?
- **3. Project Timeline**
- 4. Community Engagement
- 5. What's in the Plan?
- 6. Discuss and Evaluate
- 7. Next Steps





## Build inclusive, vibrant places with convenient, safe and pedestrian-oriented access to services and amenities.

# Stabilize neighborhoods and strengthen existing community assets.

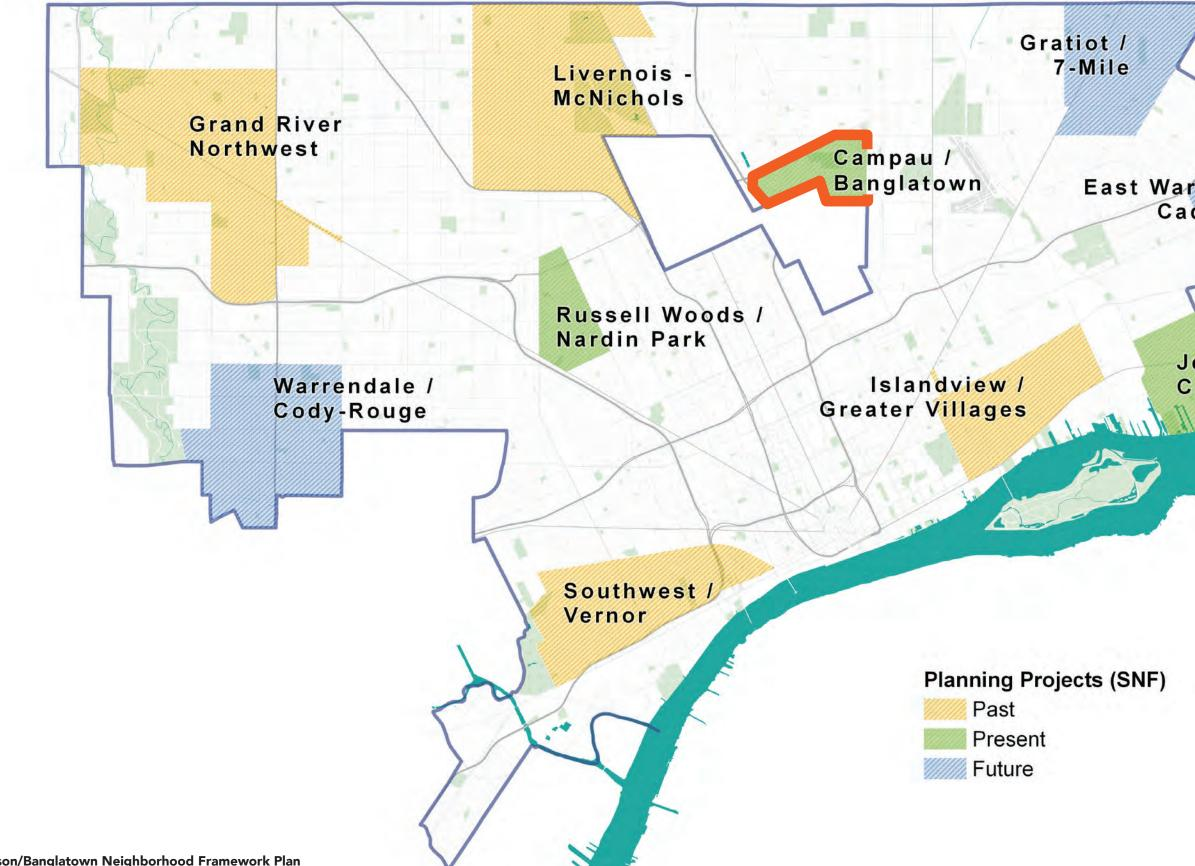


#### What Is a Plan?

## A PLAN is a vision for residents and the City that guides future growth and investment in the neighborhood.



#### Where are the City Planning Projects?





East Warren / Cadieux

> Jefferson Chalmers



### Where Is the Planning Area?





#### This neighborhood has... Super Schools!



Sec. and

#### DAVISON ELEMENTARY A National Blue Ribbon School

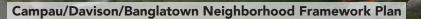
45559450

-

2005 WINNER High Performing School Good Schools Making the Grivide

21

i i i i i i



UNIFORMS REQUIRED - WHITE NAVY HOURS 7:30 - 2:45 OCT 7TH COUNT DAY ! 14TH PARENT CONFERENCES

a

41





PAPERBACKS

S

IN REAL PROPERTY.



LIC LIBRA

#### This neighborhood has... A Poppin' Park!



#### This neighborhood has... Awesome Artists!



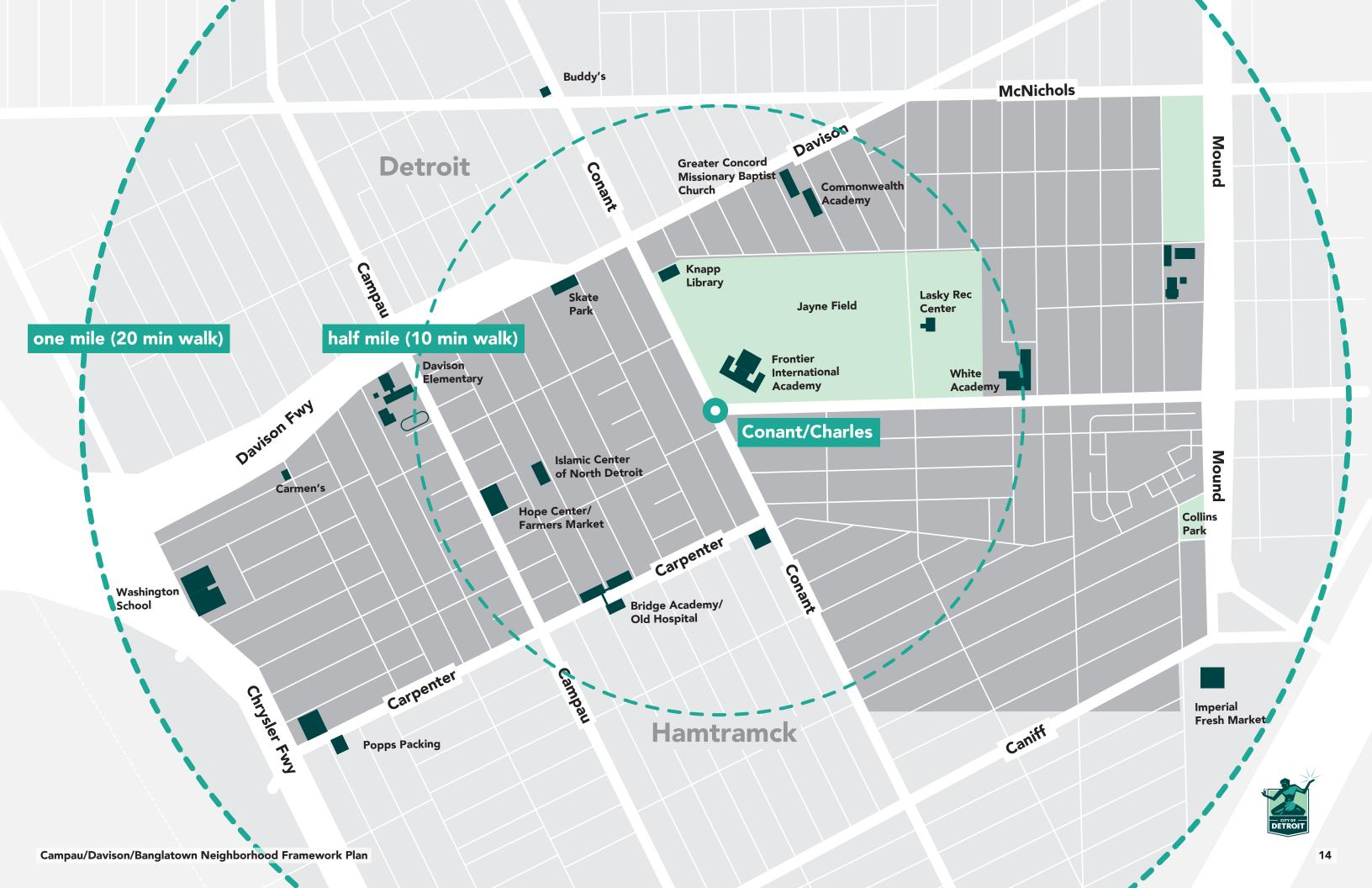
CINTAS

#### This neighborhood has... Great Green Growers!

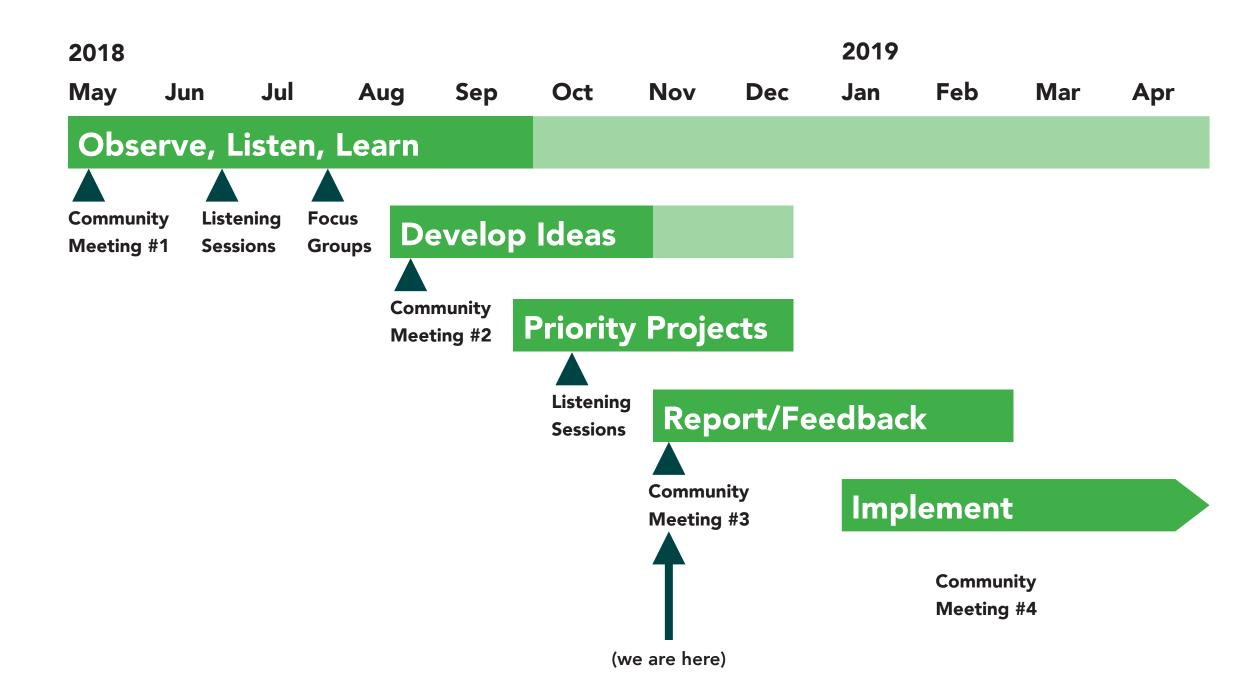
-







#### **Project Schedule**





## May 8: Community Meeting #1

11111





## June 18: Artists

Campau/Davison/Banglatown Neighborhood Framework Plan

A STATE OF THE AREA STATE OF THE ADDRESS OF THE ADD



### June 18: East Davison Village

Campau/Davison/Banglatown Neighborhood Framework Plan



出版

2

E.

## June 19: Religious Organizations



## June 19: Farmers & Gardeners

ARKETS





## June 19: Business Owners

517



## July 12: Community Focus Group

Stat Stat

+ "MARKA CATTORNAL CONTROL - LONG - LA LIGHT - LA LIGHT

Campau/Davison/Banglatown Neighborhood Framework Plan





.

## July 13: Women's Focus Group

produces and the second

24532\*

Campau/Davison/Banglatown Neighborhood Framework Plan

MELLO Mishrafs



Neighborh

### July 12-14: Mobile Engagement

Hamfred

(313)60

THE PARTY I

T 11. 111 11101

CREA

0

Campau/Davison/Banglatown Neighborhood Framework Plan

DEVISOR Elementary



# August 14: Community Meeting #2





Bring the energy! We had some lively conversations a ng on July 12.

#### What is this project?

The goal of the **Campau/Davison/Banglatown Neighbo Framework Plan** is to create a positive vision for East Dav Village and the communities around Jayne Field/Lasky Rec

With input from community me anning and Deve

## September: Project Newsletter

Campau/Davison/Banglatown Neighborhood Framework Plan

.

0











#### What Is Included in the Plan?

#### **3 Planning Elements:**

Streetscapes & Connectivity

Open Space & Community Nodes

Housing & Economic Development







# Streetscapes & Connectivity

Safer streets for walking, biking, and driving **Connect important community hubs Open and accessible neighborhoods** More beautiful streets



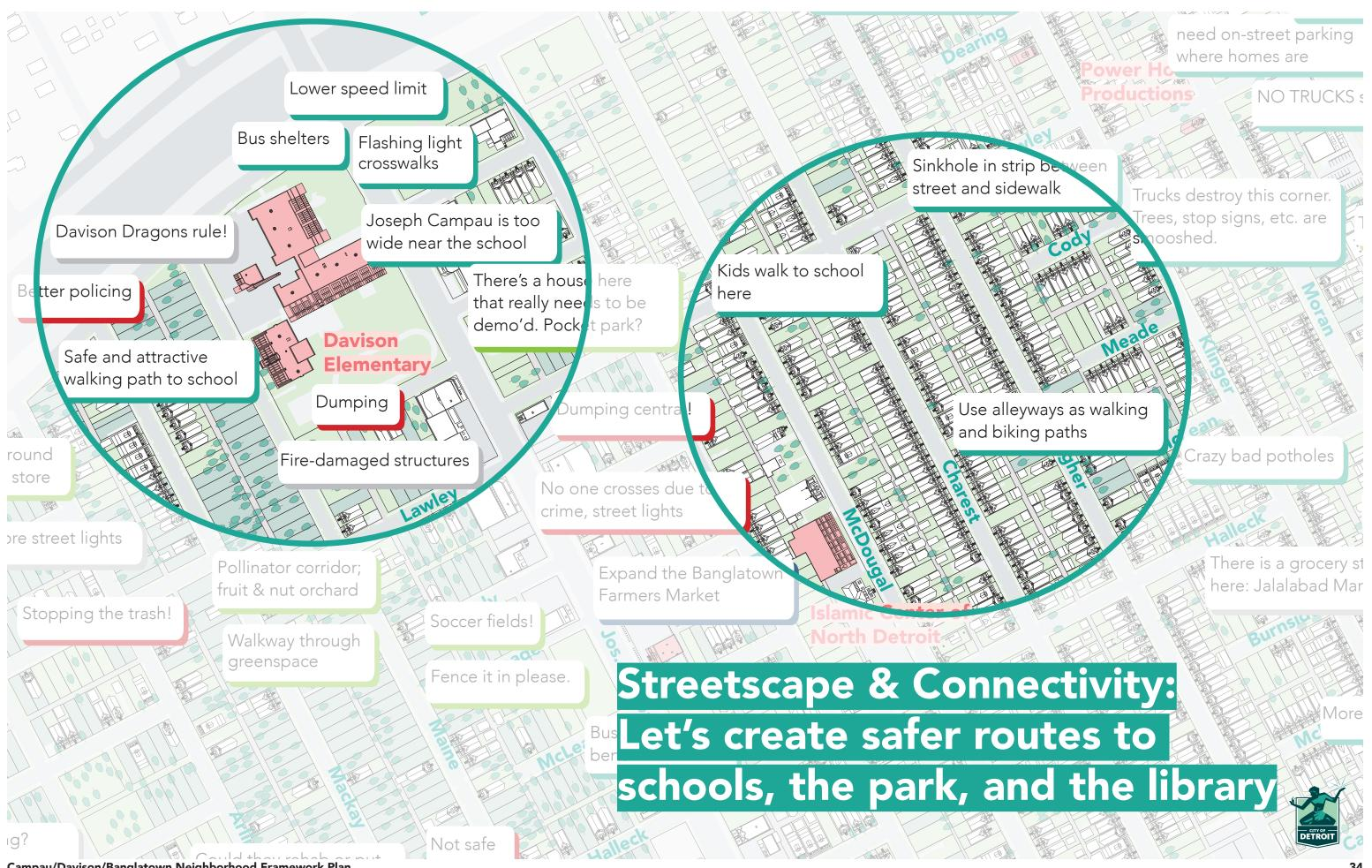


#### What Is a Streetscape

The visual elements of a street, including the road, adjoining buildings, sidewalks, street furniture, trees and open spaces, etc, that combine to form the street's character.

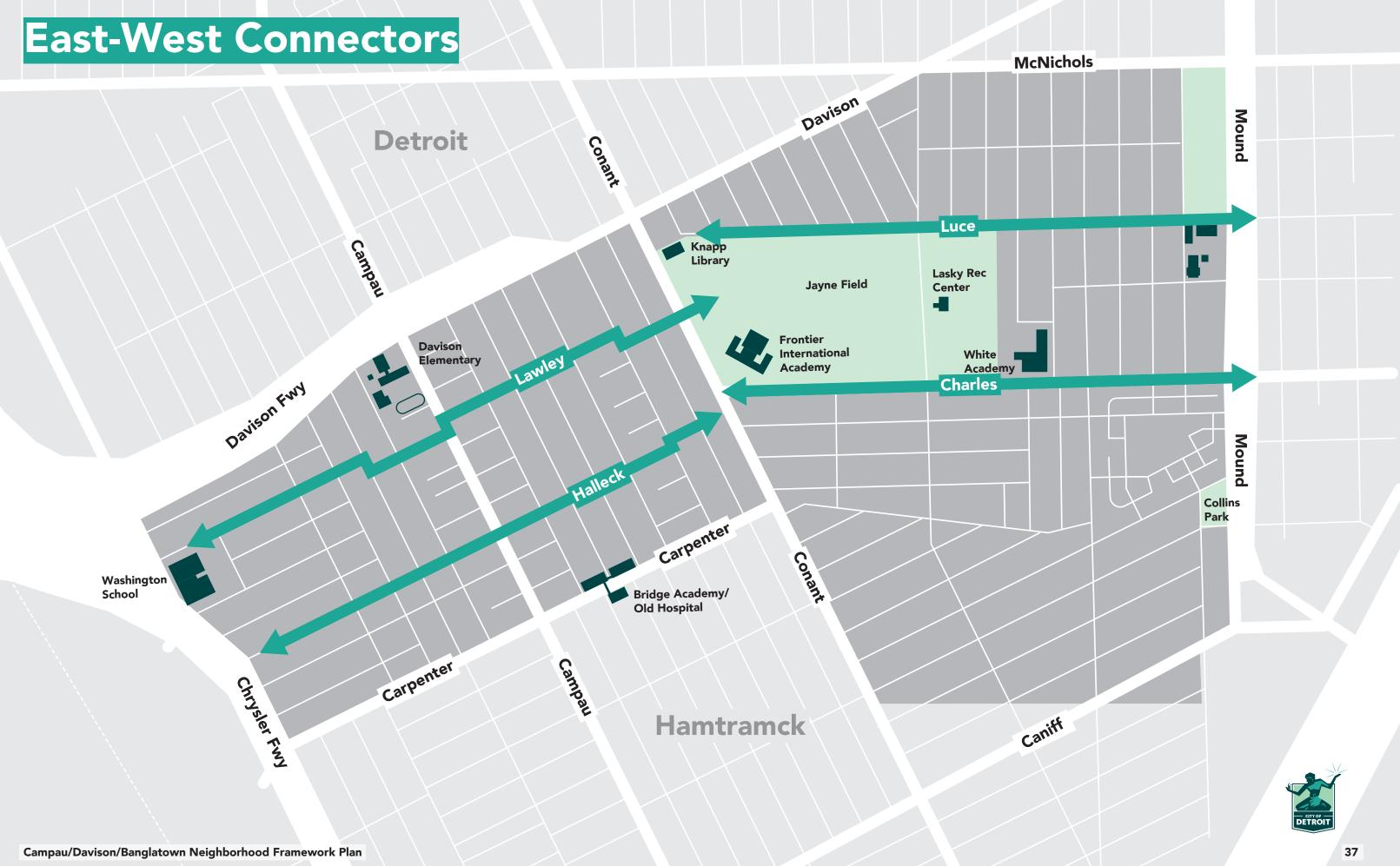


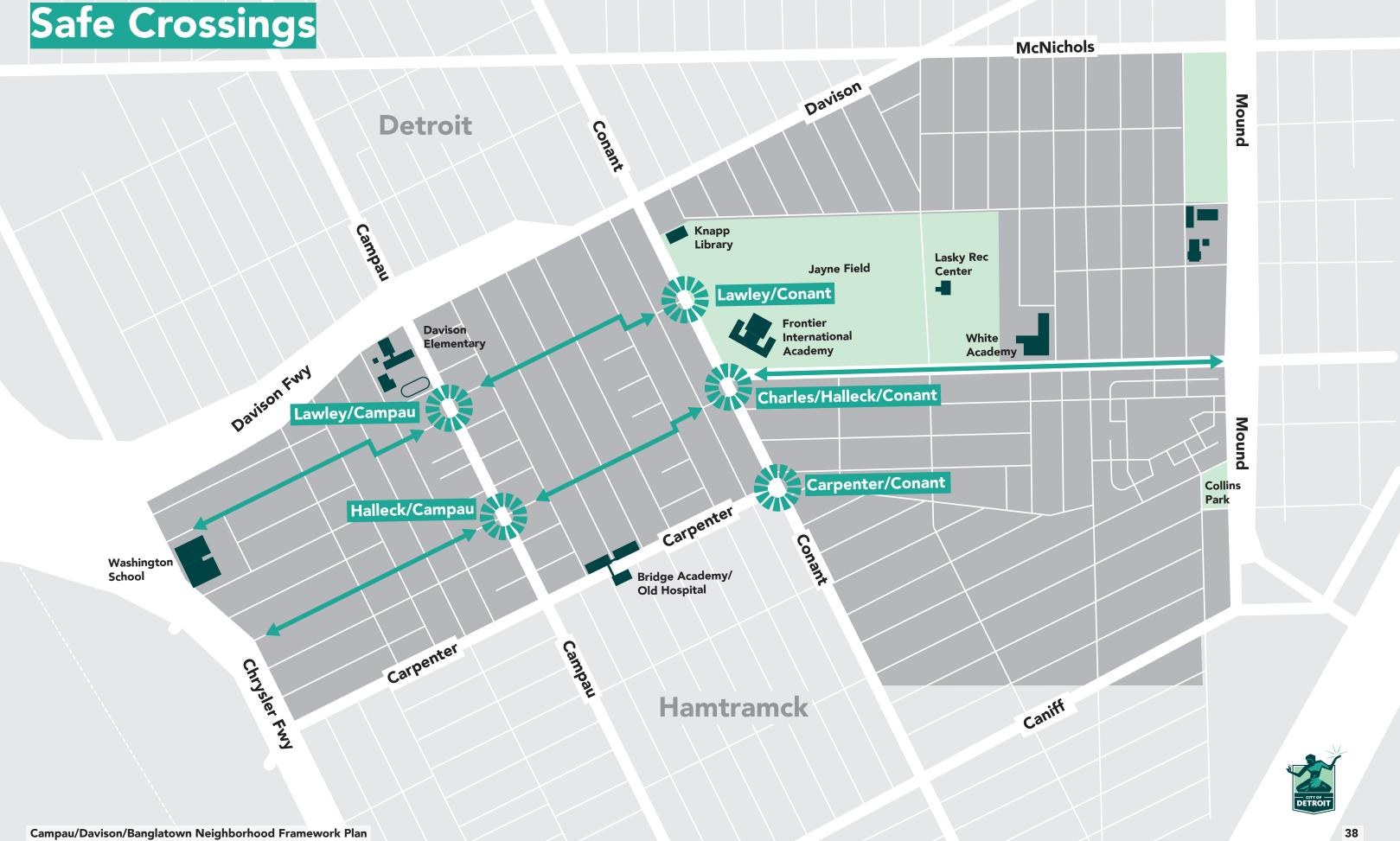










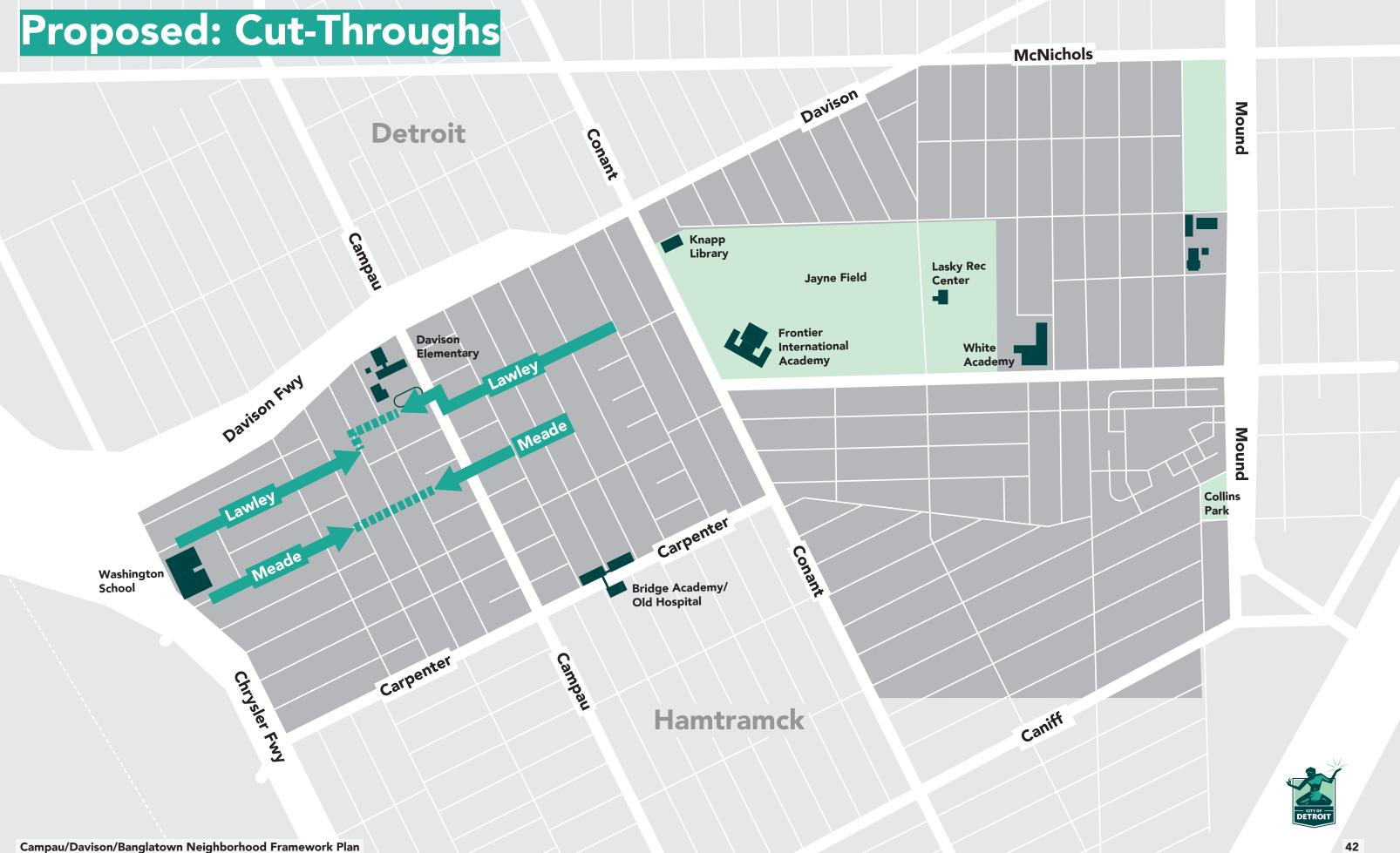






## Now: Dead End Streets





### **Before: Dead-End Street**

Station water

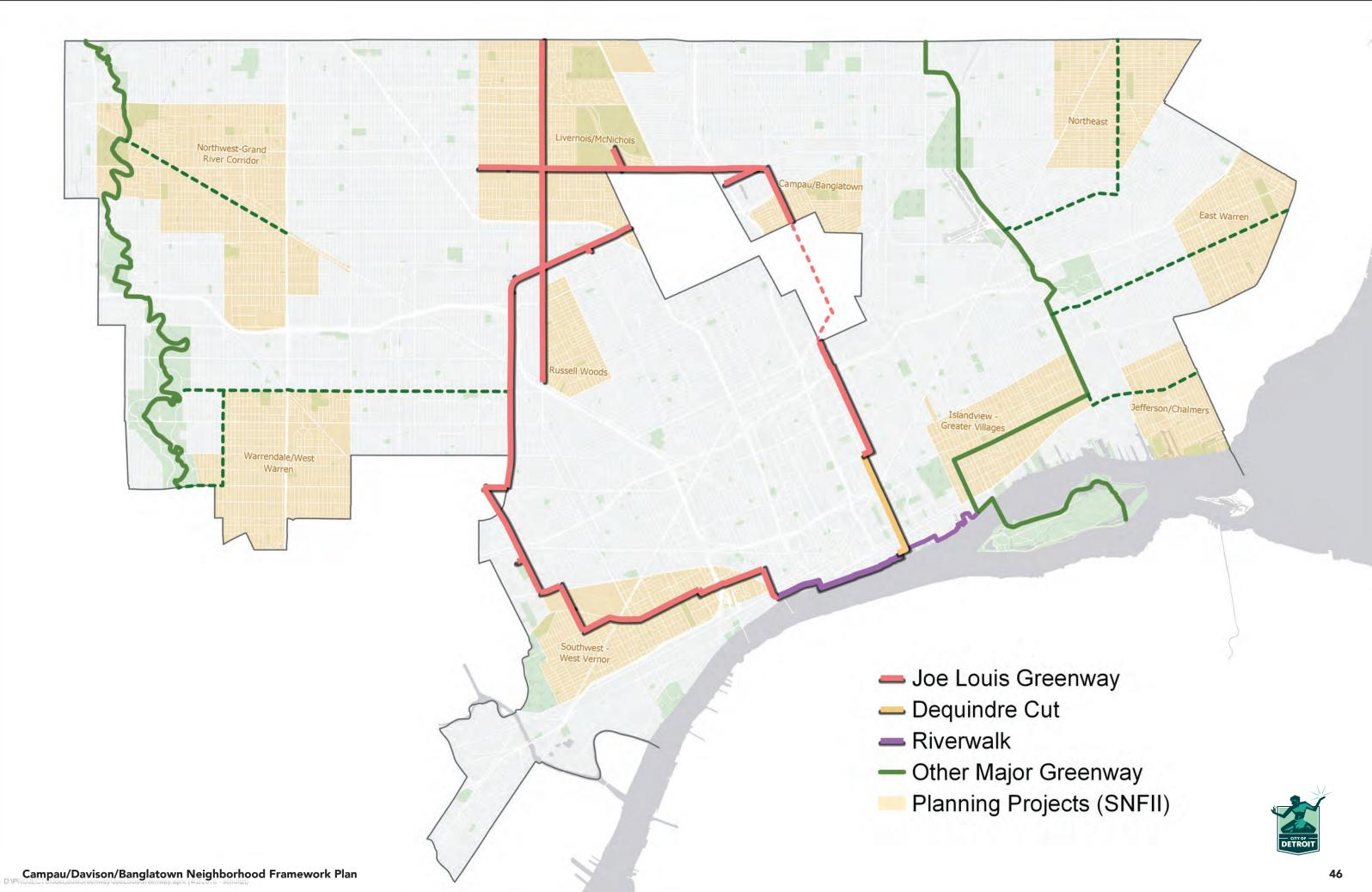


## After: New Cut-Through

Arling







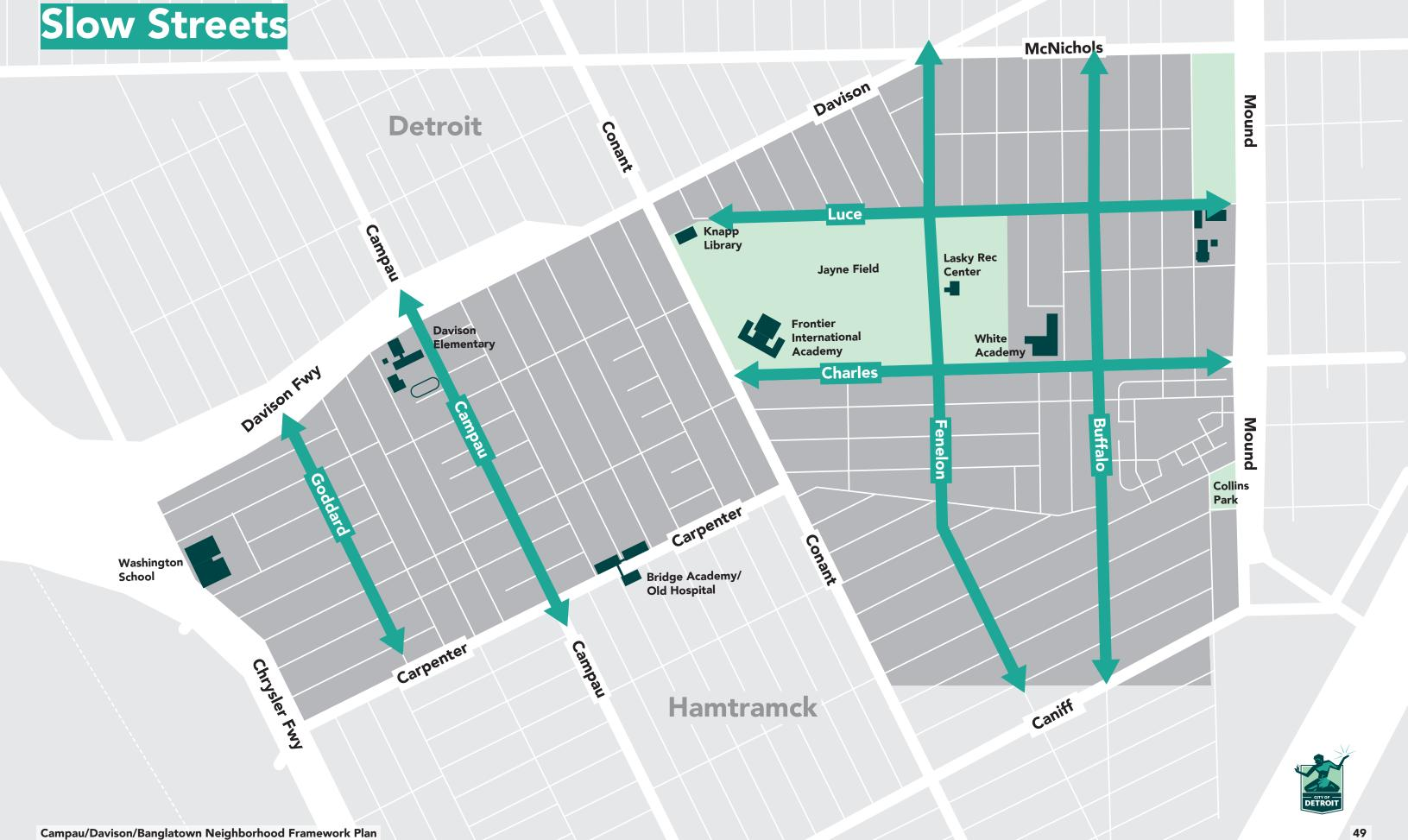




Greenways









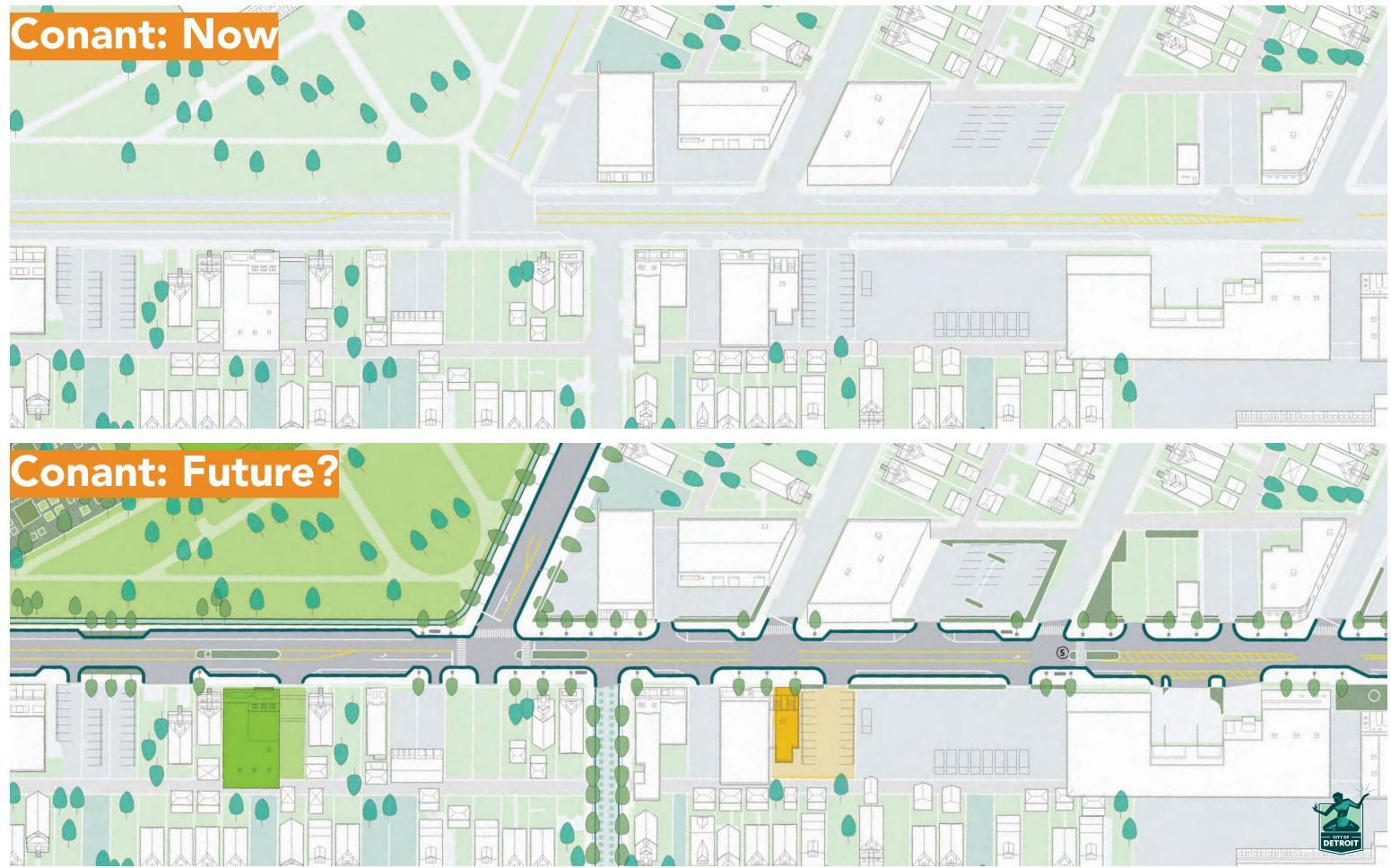


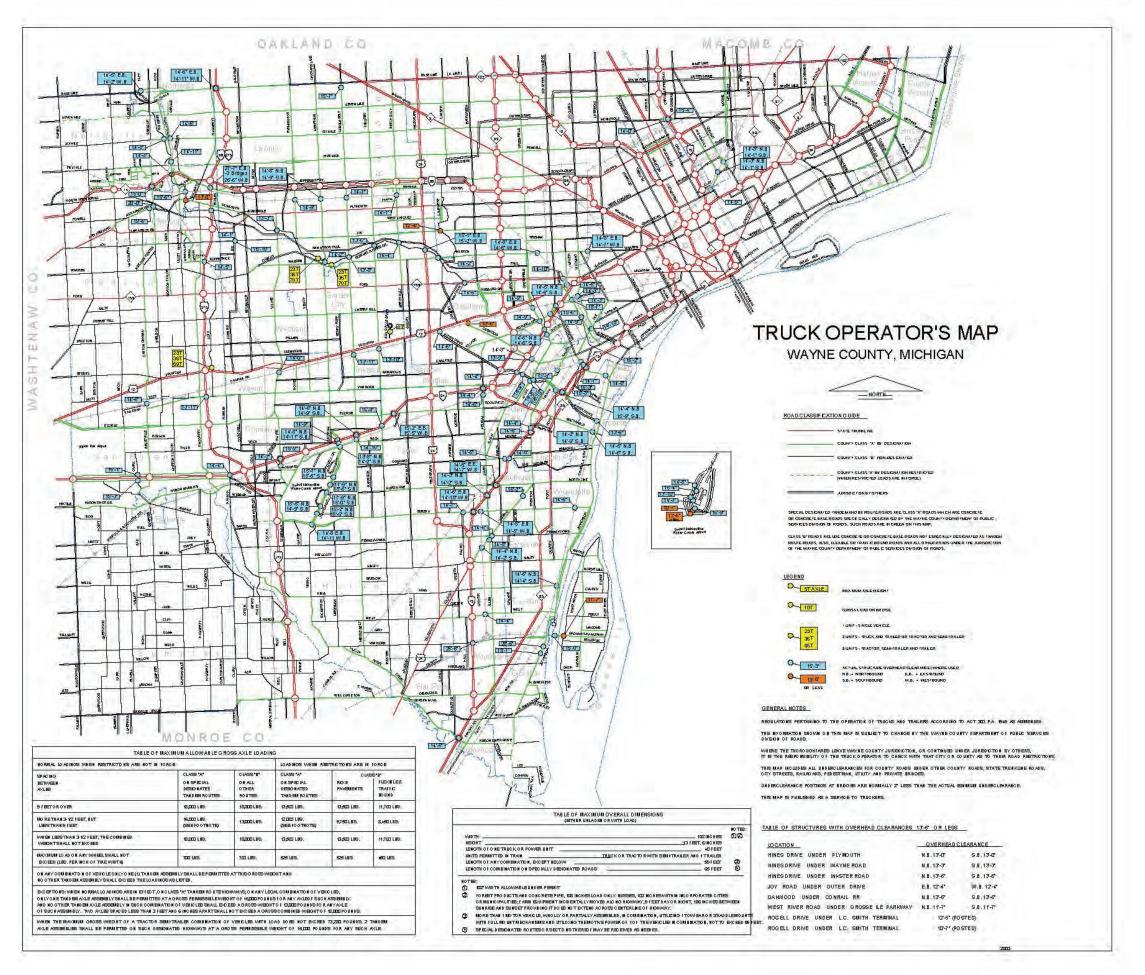
















## 12449 Conant: Future?

10



# Open Space & Community Hubs

Strengthen existing community nodes Create new community open spaces Use open space to serve the community





Campau/Davison/Banglatown Neighborhood Framework Plan



## Jayne Field Improvements

Campau/Davison/Banglatown Neighborhood Framework Plan

AND A



Ш

Phase 1:

ABA

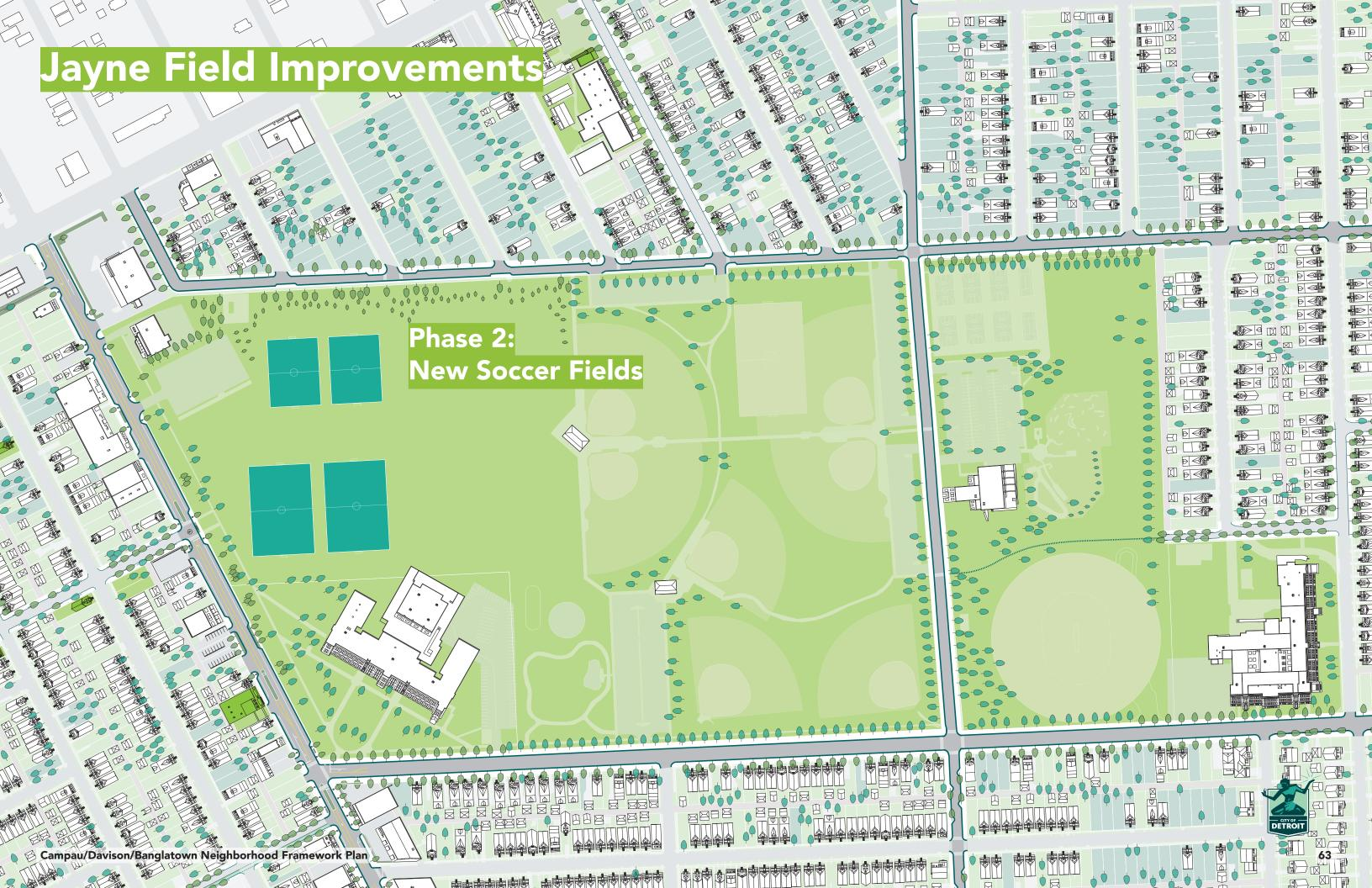
Splash Pad +

Play Areas

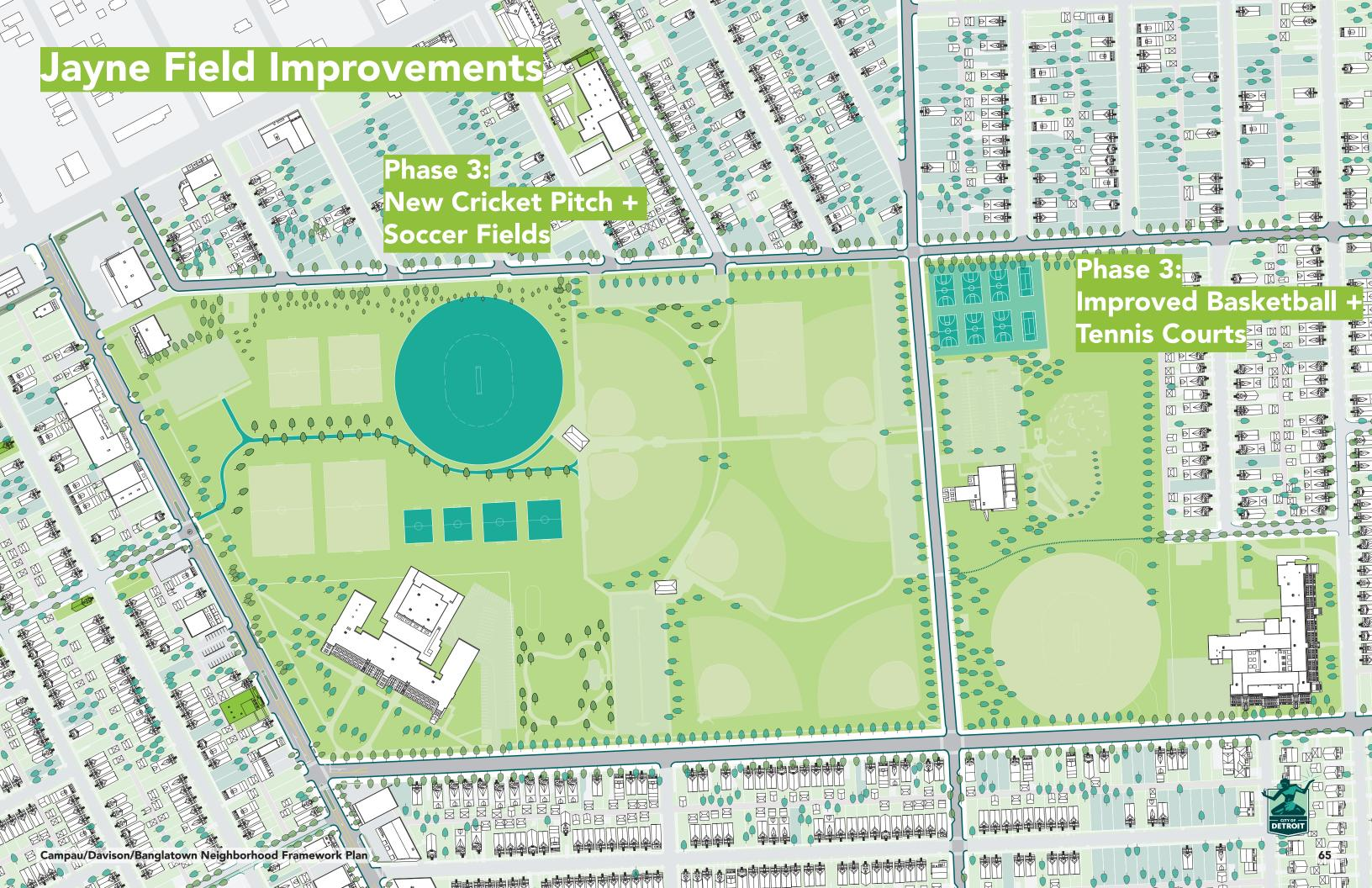
Campau/Davison/Banglatown Neighborhood Framework Plan



Street State Baller Hall











## Jayne Field West

New access to Knapp Library

Parking Lot

....

Improved street parking

Reading garden

Playground

New Park Entrance

Youth space

Conant

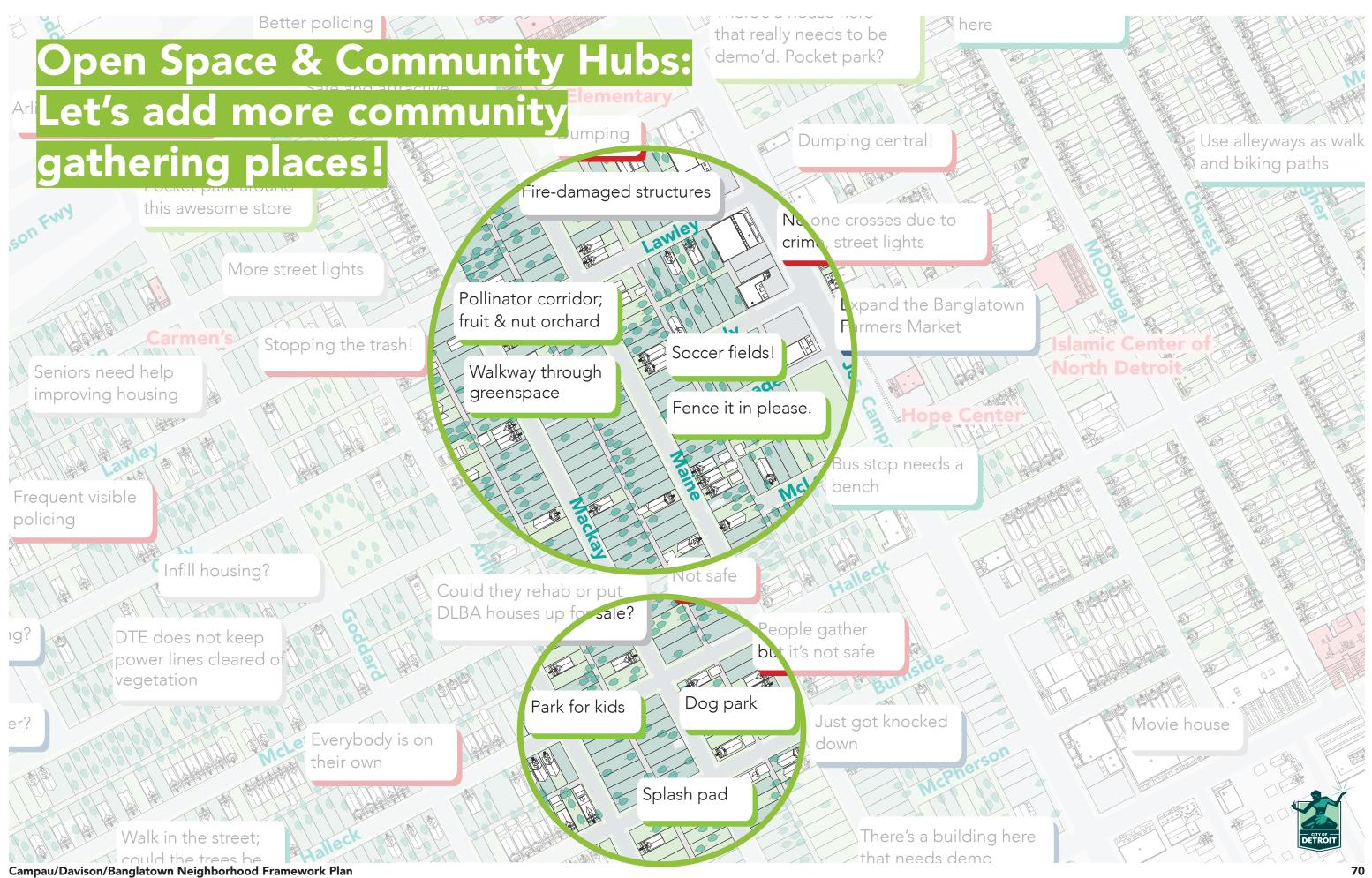
Traffic calming

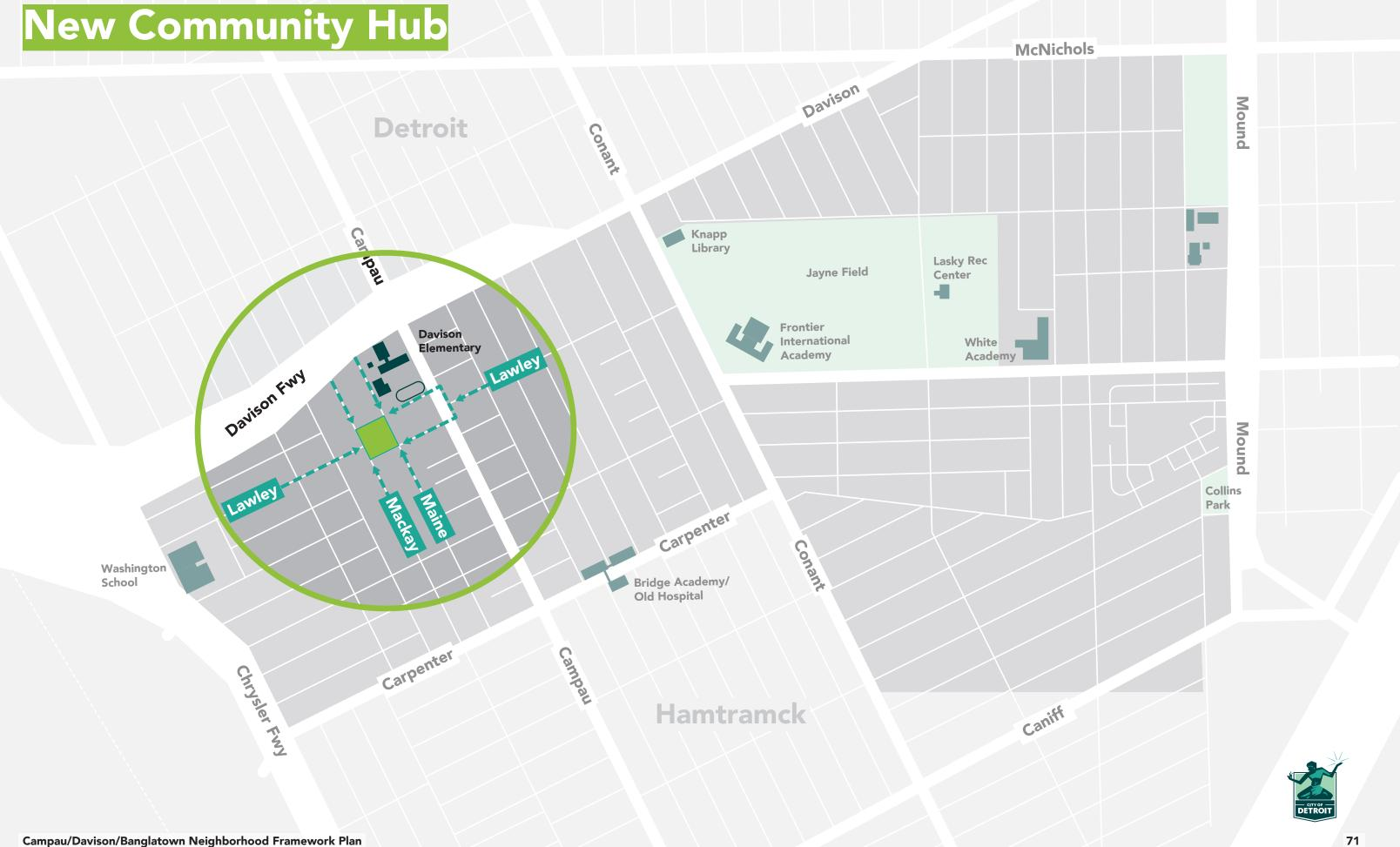
Safe crossing

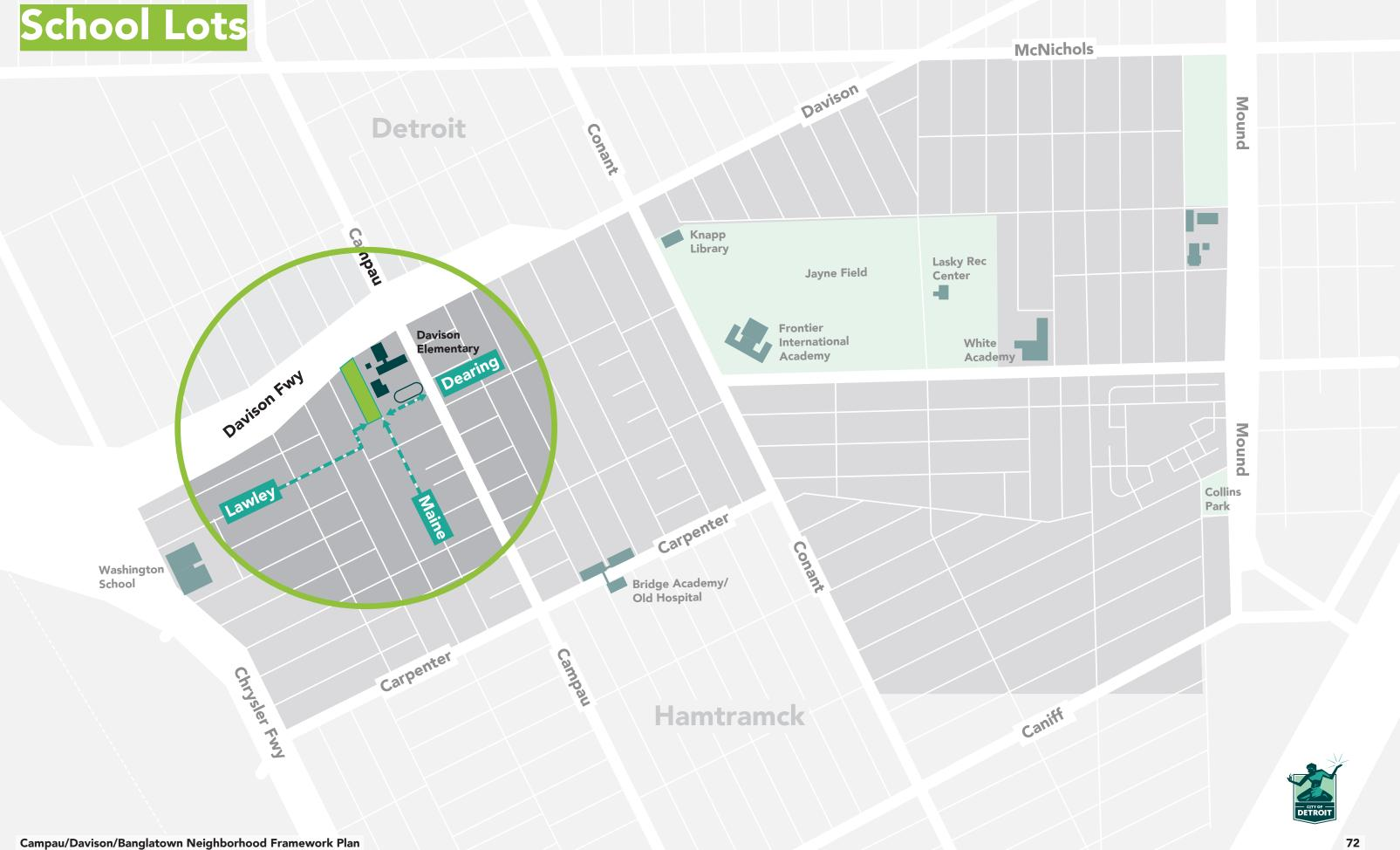
at Lawley











Does Light With Matter?

I see through cts but not

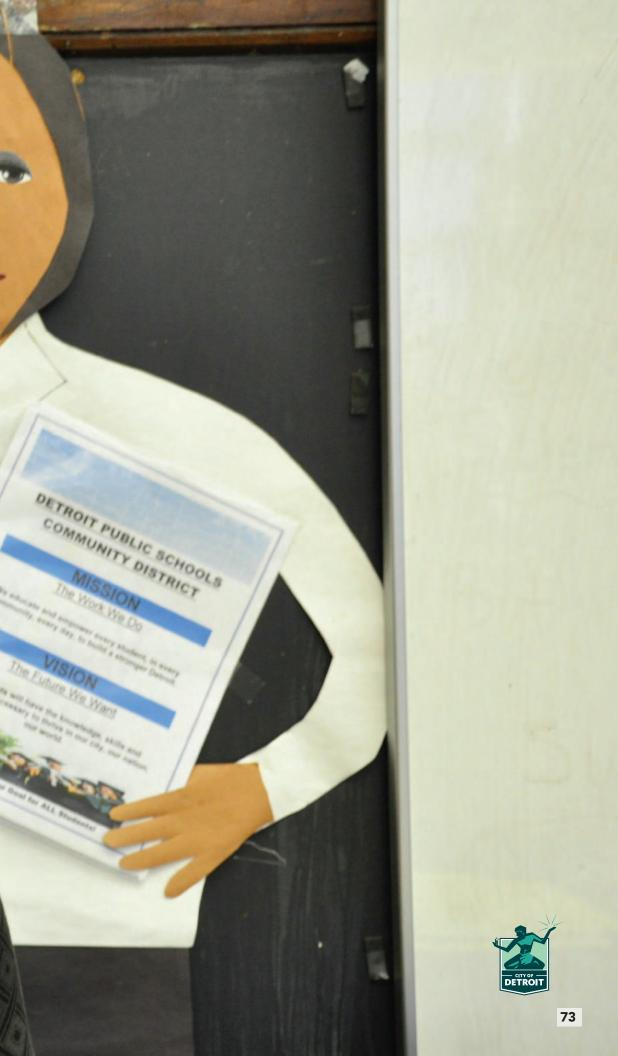
l see my n a mirror but not

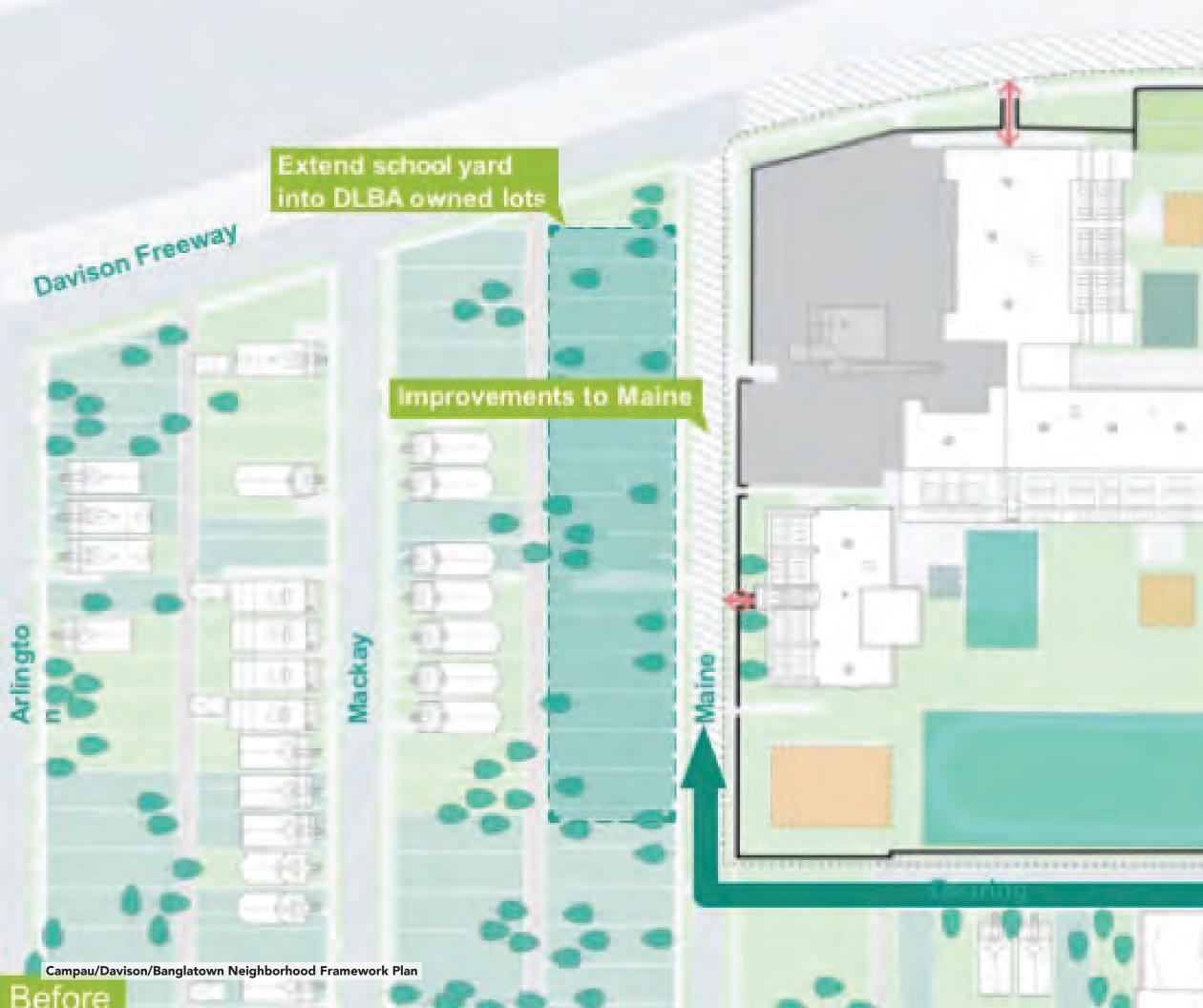
0

-Pre

or Pra

because..."





### Swing sets without swings

Connect Dearing to Maine


Campau

Jos.

















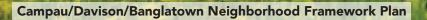












5

MALL FROM





### Improved traffic circulation



# **Neighborhood Stabilization & Economic Development**

Stabilize residential neighborhoods **Create economic opportunities for residents** and community members **Encourage new businesses** 









# 13000 Dequindre

•

I HALL THE REAL PROPERTY OF

File or newest

100

When the

1-2

2

- Co-

Min I.

Cathoophia I

ILLI-

Kenta



# 13000 Dequindre Original Layout





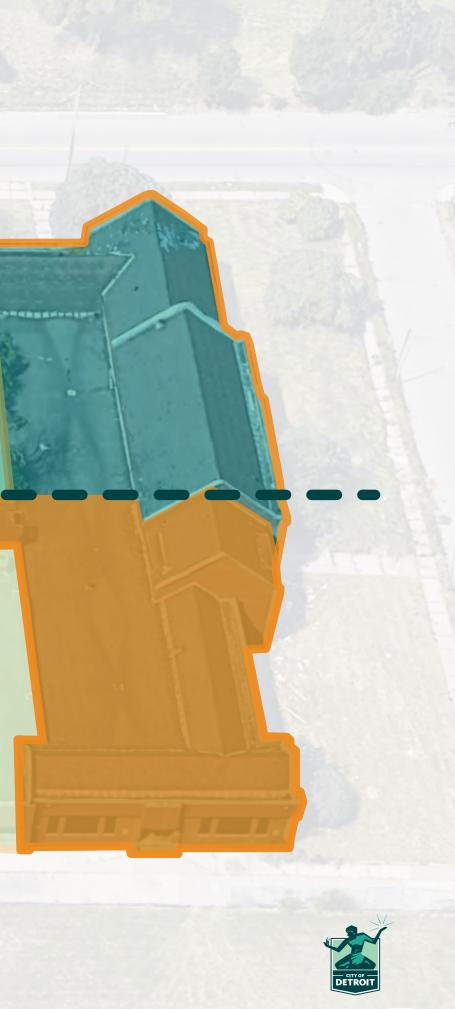
# 13000 Dequindre Front Half/Back Half

ALL ST

6

# Phase 1

Phase 2



# 13000 Dequindre Four Bars

# Phase 1 Phase 2 Phase 3 Phase 4

10

10-

10-



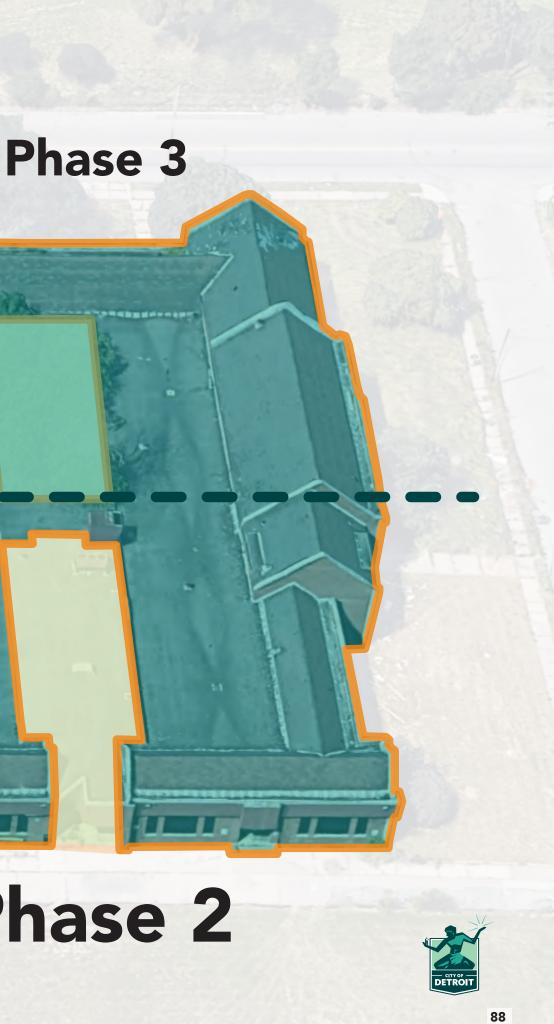
# **13000 Dequindre** Four Horseshoes ase 4

# Phase 1

Phase 2

1

10-

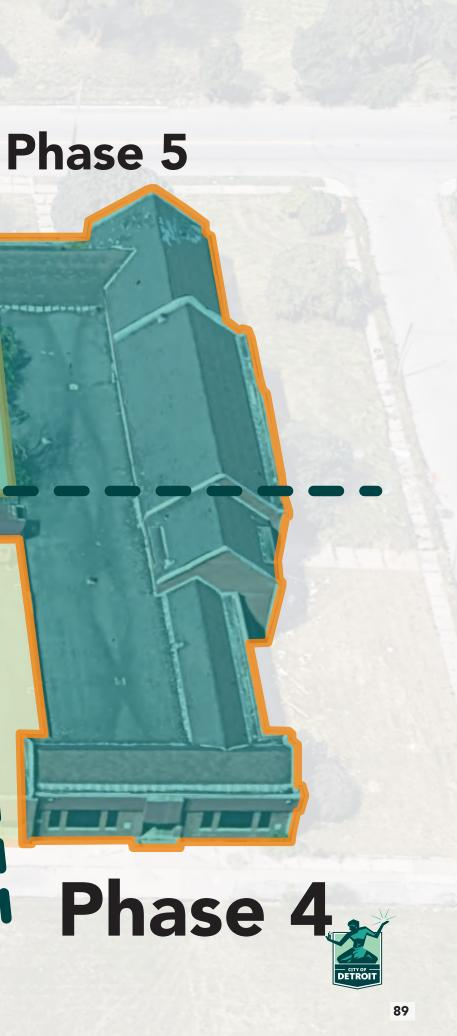


## 13000 Dequindre Eight Bits Phase 8 1 Phase 7 1 Phase 6 1

# Phase 1 Phase 2 Phase 3 Phase 4

20.

10-

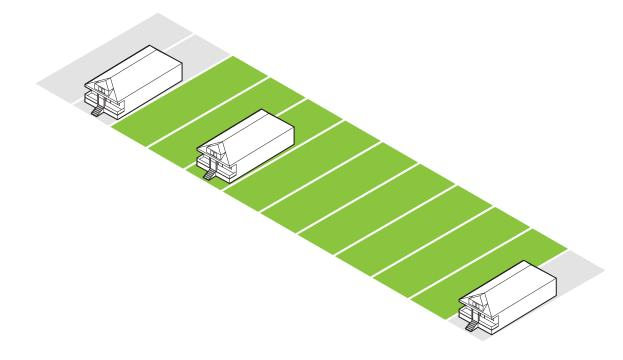






## Land Bank Property

The Detroit Land Bank Authority (DLBA) owns 710 lots in East Davison Village. That's about 60% of the neighborhood.



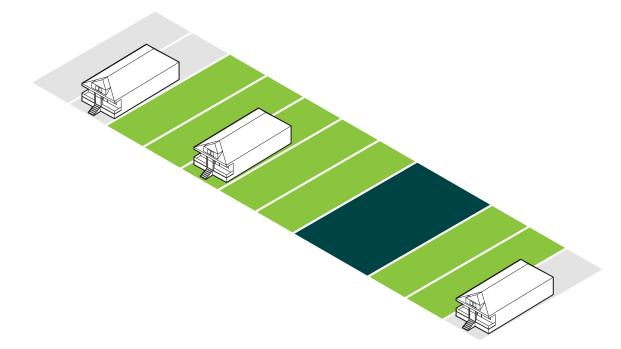
### Land Bank Properties





# **Community Nodes**

Some Land Bank parcels should be reserved for creating community nodes.



Land Bank Properties





# **Resident Land Stewards**







































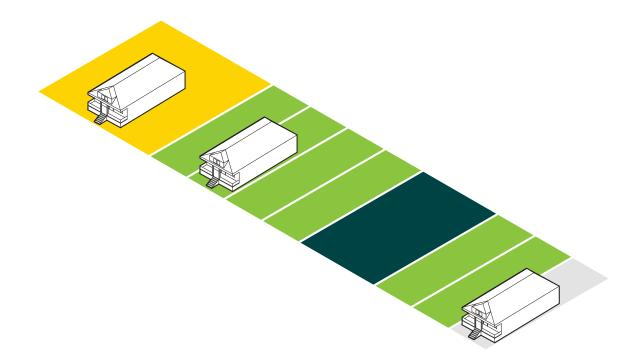








Side lots will be made available to current residents.



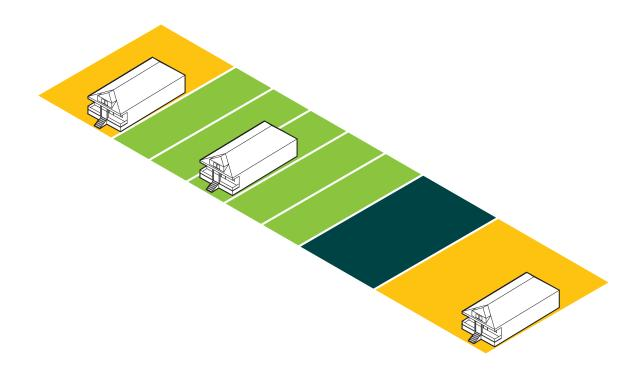
Land Bank Properties
 Community Nodes
 Side Lots





## Stewarded Land

Many current residents take care of land owned by the Land Bank. Residents should have the opportunity to purchase it.



Land Bank Properties
 Community Nodes
 Side Lots
 Stewarded Land

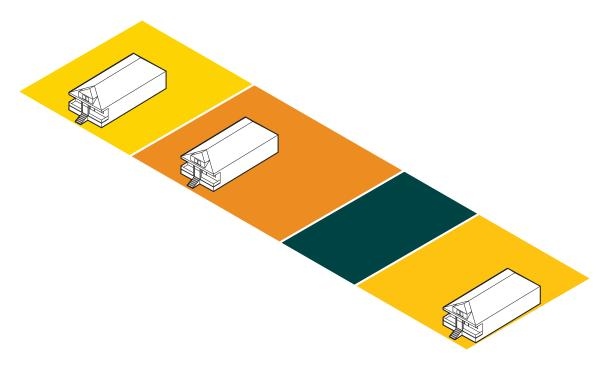




## Bundled Homes + Lots

The orange lots are potential sites for bundling. These bundles:

- have 2-9 connected parcels
- include a DLBA-owned house
- are not being taken care of now
- are not sidelots



Land Bank Properties
Community Nodes
Side Lots
Stewarded Land

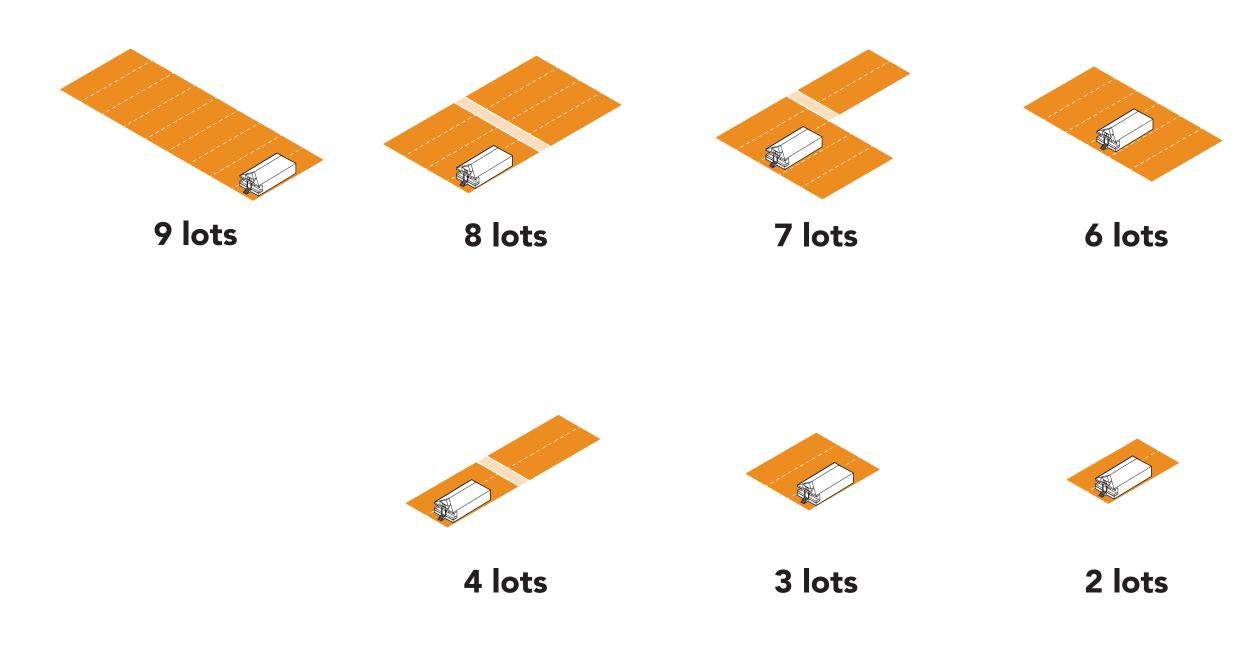
Bundled Home+Lot

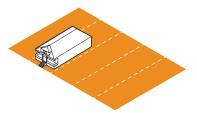






Bundles can be between 2-9 lots, and can take many different forms. Here are some examples:





### 5 lots





# Next Steps





## **Evaluate and Discuss**

## Tell us what you think about... Streetscape & Connectivity

	HIGH priority	LOW priority	l don't know
<b>Cut-throughs</b> (new paths across vacant lots)			
<b>Greenways</b> (new bike routes)			
<b>Slow Streets</b> (neighborhood traffic calming)			
Safe Crossings (Conant and Campau)			
<b>Conant Refresh</b> (sidewalk and landscape improvements)			

### Where is your neighborhood?

Please mark on the map below.



More comments? Please write on the back of this sheet.



# Planning Office Hours: Mondays at Knapp Library 5:00 - 6:30pm

