GRAND RIVER / NORTHWEST Grand River Avenue Streetscape Improvements Pre-Launch Informational Meeting





October 22nd / 23rd 2018

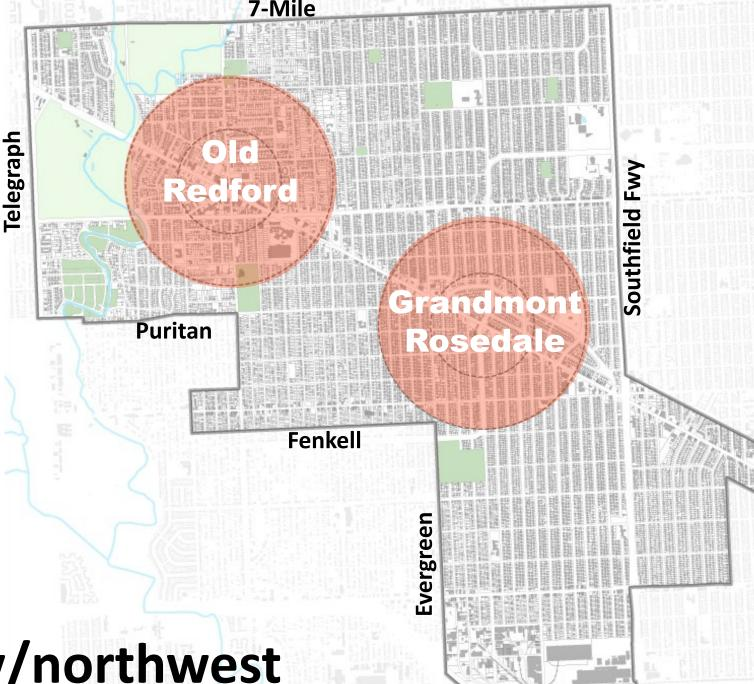
www.detroitmi.gov/northwest



GRAND RIVER NORTHWEST



www.detroitmi.gov/northwest



BUILDING Strength on Strength What we found:

1. Dedicated Entrepreneurs, Small Business Owners 2. Intact Town Center & Traditional Main Street 3. Strong Neighborhoods of Single Family Housing 4. Extensive Inventory of Historic Buildings for rehab 5. Arts & Culture Community Identity 6. Strong Local Organizations & Civic Leadership



SUPPORT SMALL BUSINESS





OFFICE OF COUNCILMAN JAMES TATE



Detroit Vegan Soul

INCREASE SAFETY **& MOBILITY OPTIONS GRAND RIVER TODAY**

metro

FIRES and BRAKES

DETROIT-TIRE

SAFETY & ACCESS FOR PEDESTRIANS

- Repair Sidewalks
- Bicycles off the sidewalks
- "Traffic calming" effect

- Shorter crossing distance
- Better visibility
- Refuge areas for crossing



SAFETY & ACCESS FOR DRIVERS

NO

TURN

 \triangleright

- Resurface Road
- Increased visibility
- Orderly flow of traffic
- Clearly marked parking
- Buffer for drivers to get out of car & Walkable areas

SAFETY & ACCESS FOR BICYCLISTS

- Increased comfort level for bicyclists of all ages
- Protected space
- Reduces fear & risk of collisions with vehicles
- "Traffic calming" effect to reduce speeding
- Reduces the risk of "dooring"



WHAT DID WE HEAR FROM RESIDENTS AND BUSINESSES DURING PLANNING?

Existing Conditions & Priority Setting

- Primary uses: Commuting and Visiting Shops & Restaurants
- Priorities:
 - Outdoor amenities (trees, benches and lights)
 - Better Sidewalks and Crosswalks
 - Transit needs: Better Signage and Amenities at bus stops



Specific Feedback & Workshops

- **Street Section:** preferred to keep existing lane configuration, but with added amenity, including bike lanes.
- Top 3 New Amenities: planting, bike lanes, and bus shelters
- Priority intersections: Lahser, Outer Drive & Greenfield.



Recommendations & Options

- Feedback was mixed between 3 and 4 lane options as shown
- **Top Priority:** Shorter crossing distances and additional crosswalks were a priority feature for all options
- Top Concern: Reducing parking to accommodate other uses

April 2017 Open House with 90 Attendees

DESIGN GOALS FOR GRAND RIVER AVENUE

- Create a signature environment to strengthen retail and support new business growth.
- Slow traffic to posted speed
- Improve safety for crossing Grand River
- Improve experience for local neighborhood users (of all ages and modes)



Street Section:

A cut through the entire width of the Road Right-of-Way that shows how much space is allocated to different uses (Sidewalk, Plantings, Parking, Drive lanes, etc...)

Drive

GRAND RIVER AVENUE

Drive

Drive

urn

Drive/Park

Walk

Drive

Street Section:

A cut through the entire width of the Road Right-of-Way that shows how much space is allocated to different uses (Sidewalk, Plantings, Parking, Drive lanes, etc...)

Drive

GRAND RIVER AVENUE

Irr

Drive

Drive

Drive

Drive/Park

Walk

Complete Street:

A complete street assures that the entire roadway is designed for all users, including drivers, bicyclists, transit riders & pedestrians



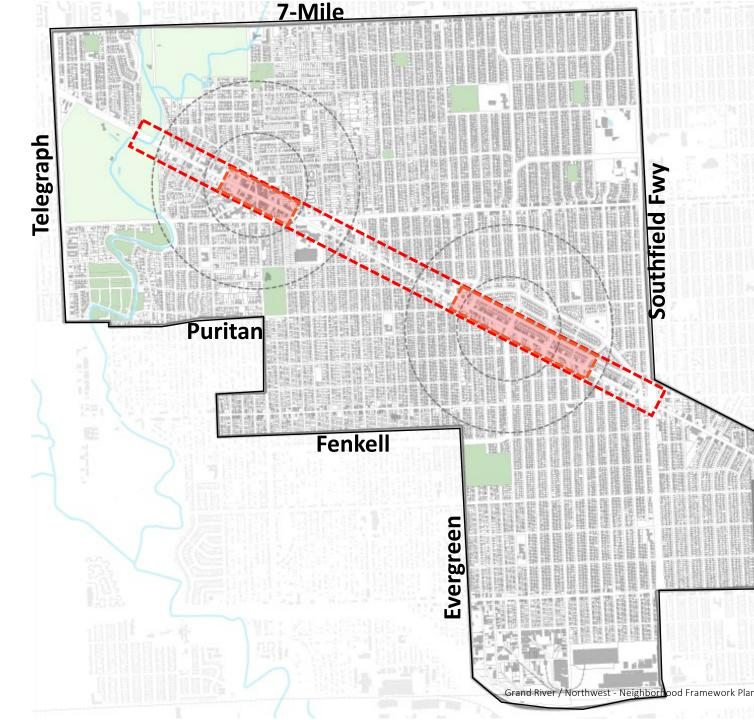
Midblock Crossing

Seating & Amenities New Trees & Plantings Protected Bike Lane Striped Parking

WHAT IS THE SCOPE OF THE UPCOMING GRAND RIVER ROAD PROJECT?

GRAND RIVER TRAFFIC STUDY COMPLETED

- Extended Scope to Re-surface and Re-Stripe Entire Corridor
- Plans for next year to continue project south toward 94
- Reducing travel lanes to one in each direction (3-lane section) will not accommodate MDOT traffic flow standards.



M-5 GRAND RIVER AVENUE MDOT ROADWAY & STREETSCAPE PROJECT

Project Area

3.28 Miles Berg Rd to Southfield Freeway

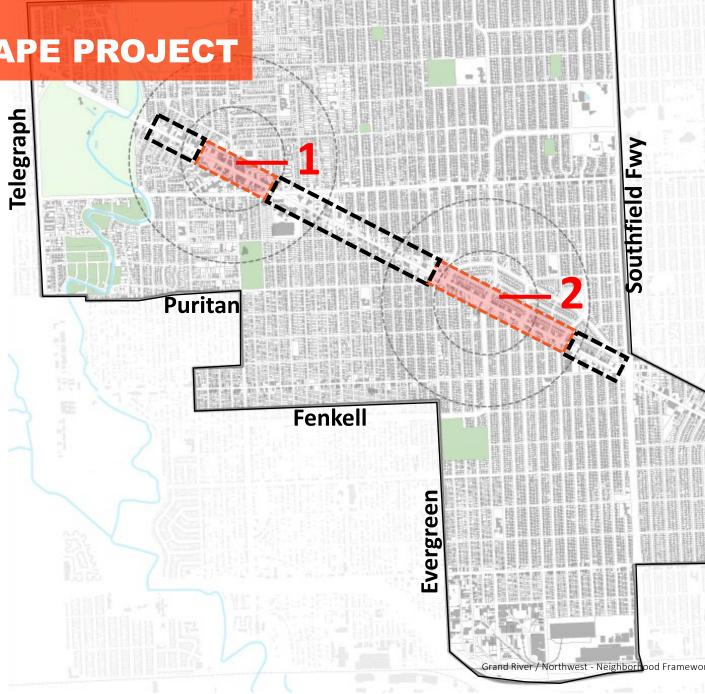
Streetscape Nodes

0.4 Miles
 Cooley to McNichols

2 **0.75 Miles** Evergreen to Glastonbury

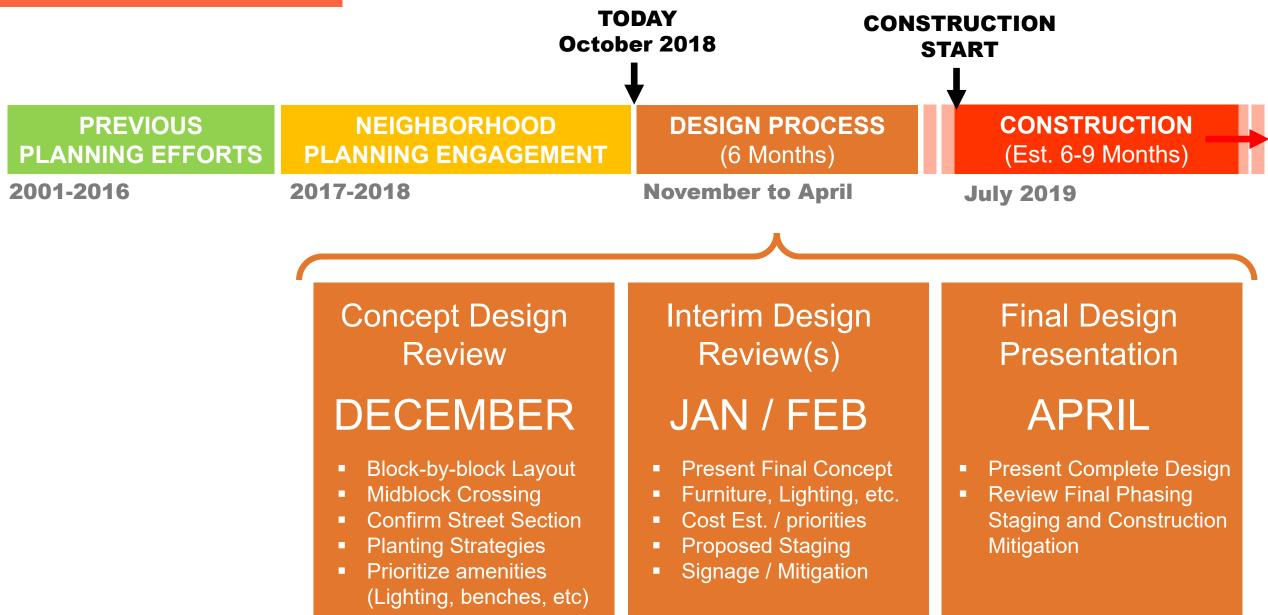
\$8 Million Road Investment

State Contribution: \$7M City Contribution: \$1M

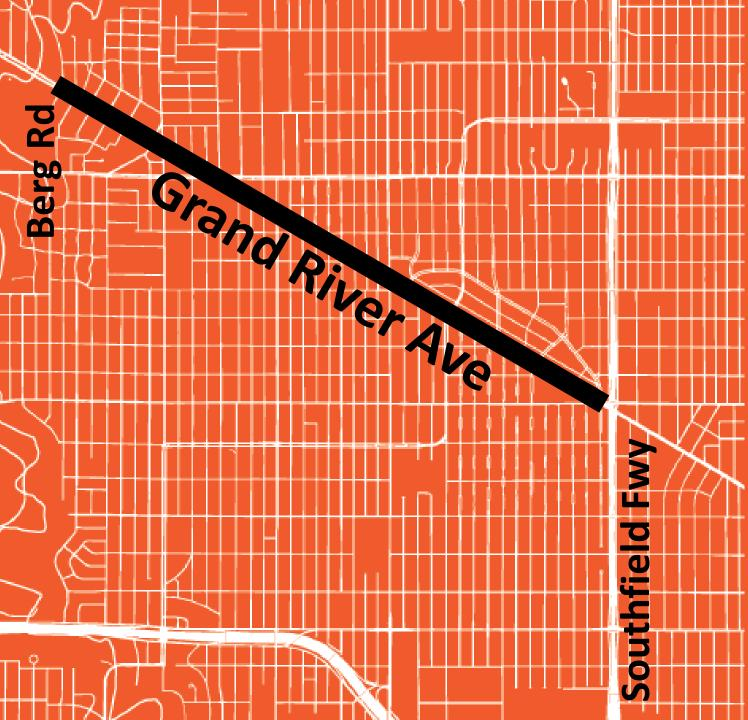


7-Mile

Timeline Overview



WHAT ARE WE GOING TO BE TALKING ABOUT DURING DESIGN?



Corridor Scope:

- Water Main replacement
- Sidewalks Survey
- ADA Ramp Compliance
- Re-surface & Re-stripe
 including crosswalks
- Define Parking Lane
- Evaluate Signals & Turns
- Intersection Enhancements
 at commercial nodes
- Option to Stripe Protected
 Bike Lanes

Grand River is wider North of McNichols

TIRES and BRAV

DETROIT-TIRE

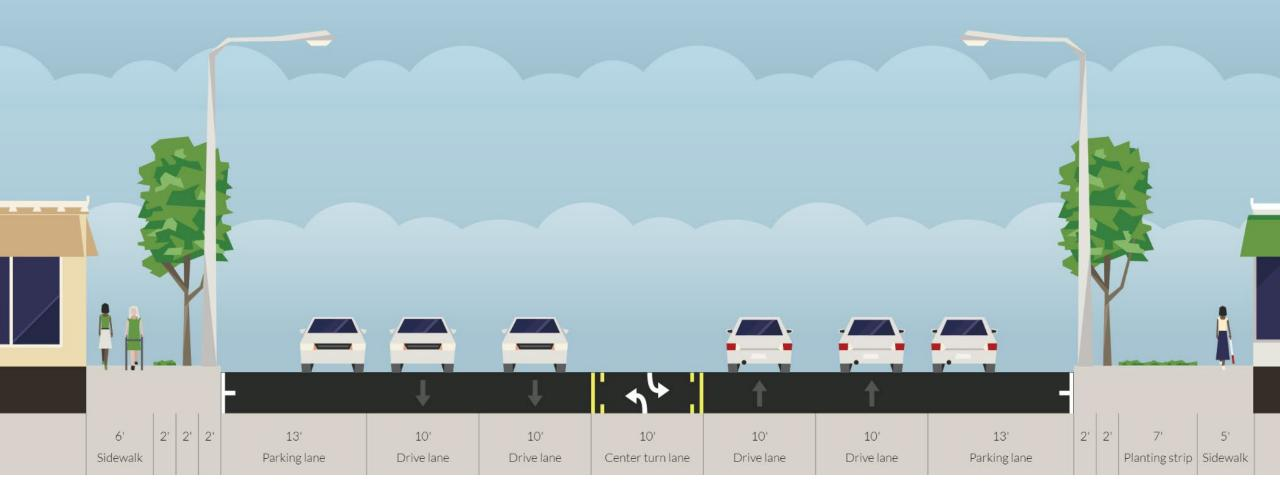
90 feet Curb to Curb

metro

Grand River is narrower South of McNichols

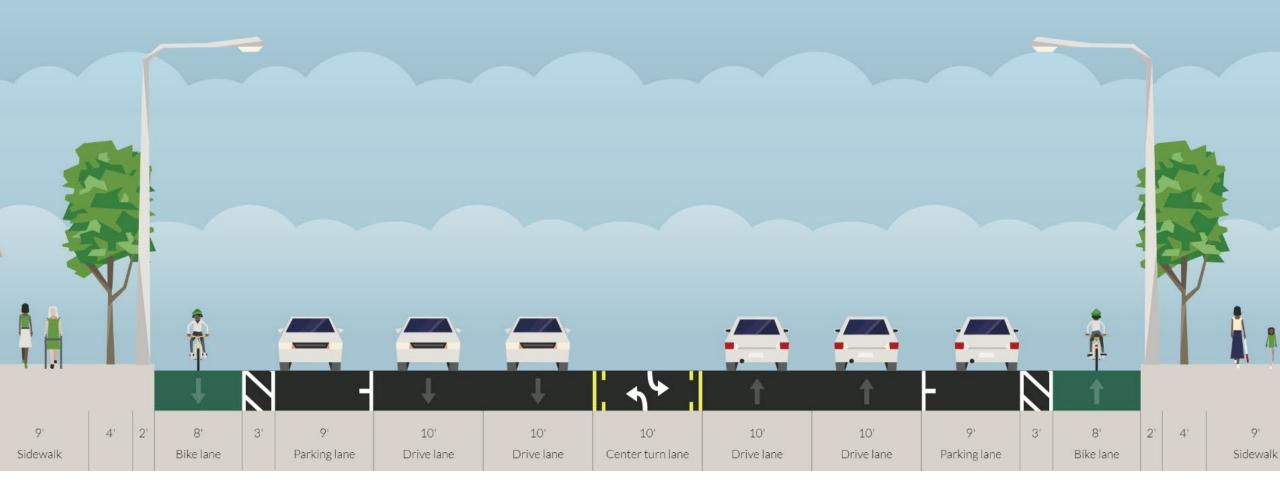
76 feet Curb to Curb

Option A: 5-Lane without bike lanes



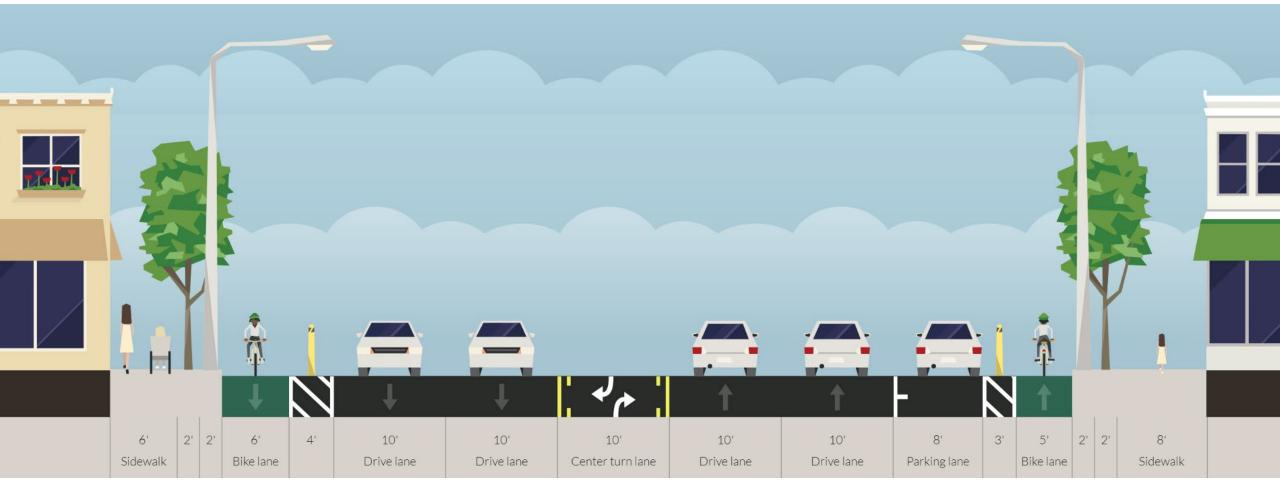
76 feet McNichols to Southfield Fwy

Option B: 5-Lane w/ 1-way bike lanes



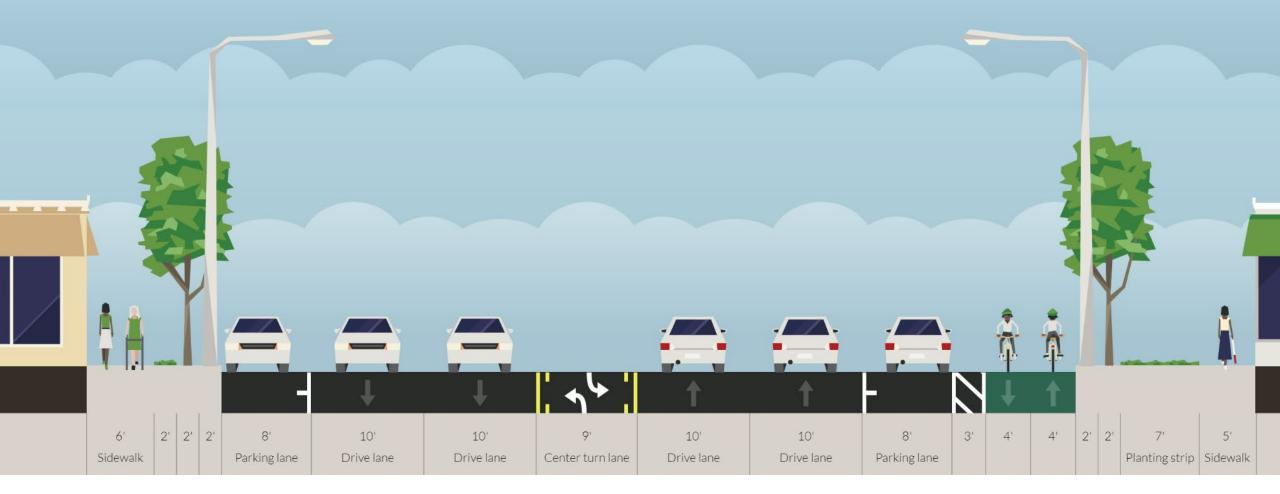
90 feet Berg to McNichols

Option B: 5-Lane w/ 1-way bike lanes



76 feet McNichols to Southfield Fwy

Option C: 5-Lane w/ 2-way bike lane



76 feet McNichols to Southfield Fwy

Streetscape Improvements

- Street Trees
- Pedestrian Lighting
- Mid-block Pedestrian Crossings
- Curb Extensions & Pedestrian Refuge Islands
- Bus Shelters & Bike Racks
- Benches & Trash Cans
- "Gateway Signage" and Neighborhood Banners



CONNECT TO BUSINESSES

ADDITIONAL IN

SQUARE FEET NEIGHBORHOOD GOODS & SERVICES

Grocery Retail | Drug Stores | Pharmacies

SQUARE FEET FOOD & BEVERAGE

ADDITIONAL

9560

19556

Bakeries | Coffee shops | Take-out Establishments

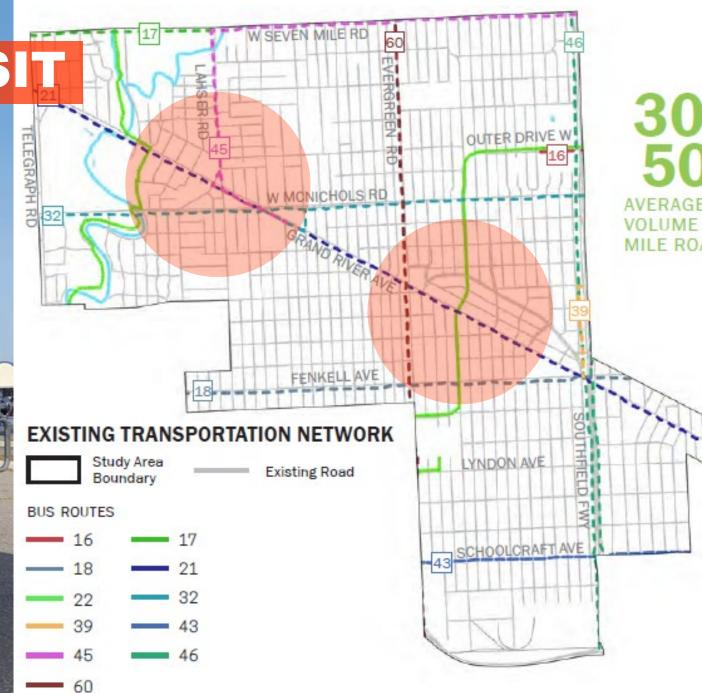
CONNECT TO PARKS



9 .25 mile FRAMEWORK FEATURES Existing Community Park Existing Neighborhood Park Existing Mini Park Existing Park Planned for Upgrades Recommended Community Park Recommended Neighborhood Park Recommended Open Space Rouge River Greenway Recommended Community Plaza Neighborhood Trail Rouge River Recommended Bike Route

CONNECT TO TRANSIT





CREATE SPACES FOR PEOPLE

GRANDMONI ROSEDALE

GRANDpark(let)

