GRAND RIVER/NORTHWEST DETROIT NEIGHBORHOOD PLANNING







Cine Feare of the City

Coffee and "The Soul of the City"

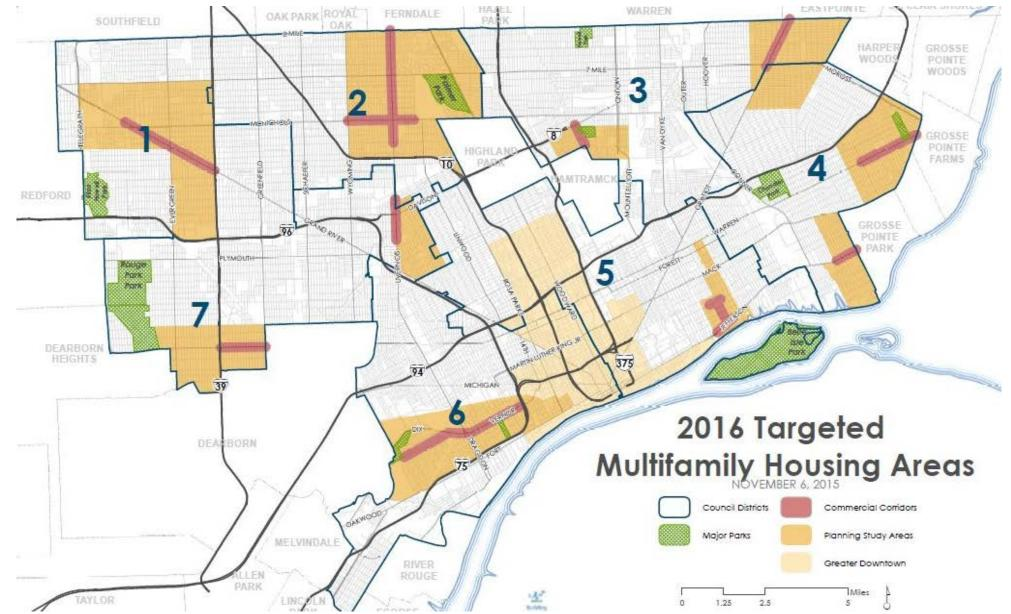
TONIGHT'S AGENDA



Project Update and Schedule
 Presentation & Keypad Polling
 Q+A
 Next Steps

10 min 60 min 10 min 10 min

CITYWIDE PLANNING



STUDY AREA



NW DETROIT STUDY AREA

AREA NEIGHBORHOODS



Study area touches 17+ neighborhoods:

Malvern Hill Bentler-Pickford **Evergreen-Outer Drive** North Rosedale Park **Rosedale Park** Westwood Park Grand River – St. Marys **Old Redford Greater Sandhill**

Brightmoor Minock Park Grandmont Grandmont #1 Schoolcraft-I96 Oak Grove Riverdale Miller Grove

THIS STUDY INCLUDES



RESEARCH & COMMUNITY ENGAGEMENT



LANDSCAPE & GSI

(Green Stormwater Infrastructure)



STREETSCAPE & MOBILITY

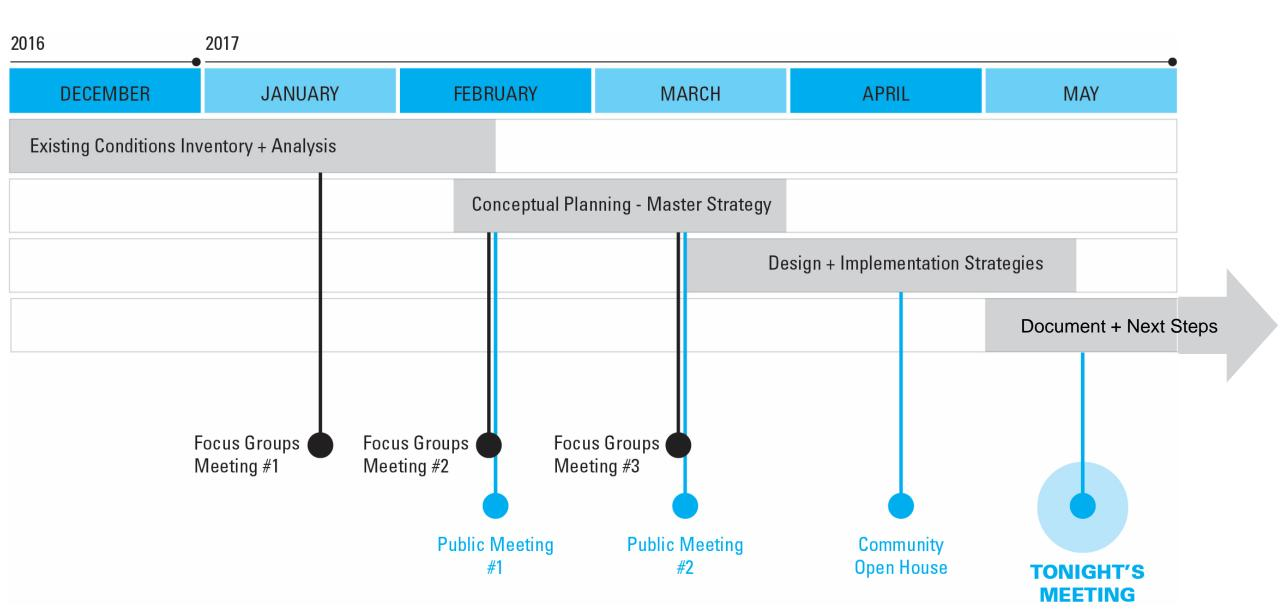


DEVELOPMENT: ECONOMIC, HOUSING, PRESERVATION



ZONING / PARKING STRATEGY

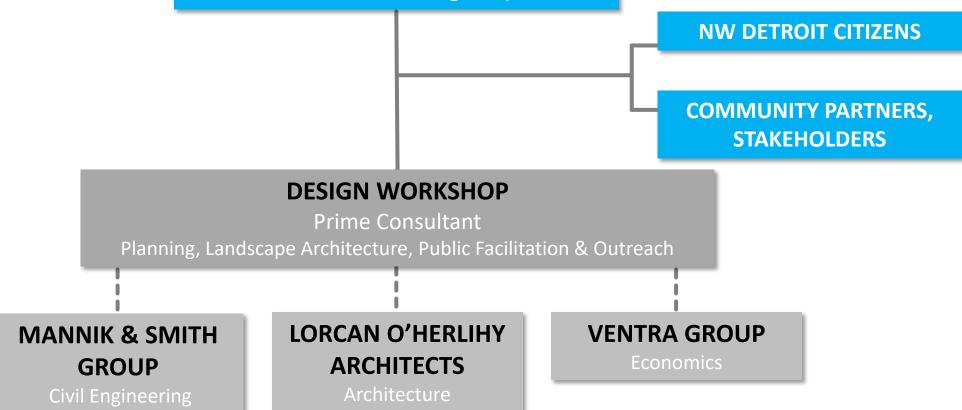
PROJECT SCHEDULE



THE TEAM

CITY OF DETROIT

Planning and Development Department Department of Neighborhoods Mayors Office Housing and Revitalization Department Detroit Water and Sewerage Department



PURPOSE OF TONIGHT'S MEETING

Provide feedback on concepts and alternatives
 Contribute to the development of final strategies for NW Detroit

Learn about next steps for implementation

VISION

NW Detroit will be a vibrant area that is reflective of its diverse community members, businesses, landscapes and architecture

PROFIT

HE TH

STRATEGIC FRAMEWORK


Integrate Green Stormwater Infrastructure

Enhance Open Space + the Public Realm

Improve Connectivity + Experience of Travel

Create New Housing + Economic Opportunities

PROJECT GOALS



- 1. Conduct productive community engagement
- 2. Create a master green infrastructure landscape design strategy
- 3. Develop design concepts for the **Rouge River Greenway**
- 4. Identify **opportunity** sites for housing + economic investment
- 5. Connect NW Detroit to city-wide transit and **mobility** initiatives
- 6. Preserve historic sites + stabilize neighborhoods in NW Detroit

1

COMMUNITY DRIVEN PLAN

13 FOCUS GROUP MEETINGS
 3 PUBLIC ENGAGEMENT SESSIONS
 400 COMMUNITY MEMBERS

TONIGHT'S AGENDA

WHAT WE HEARD.....

1. Improve access to Rouge River from neighborhoods

- 2. There is interest in changing uses at the Rogell Golf Course
- 3. Introduce stormwater management systems
- 4. Reduce vacant land
- 5. Improve street amenities
- 6. Reevaluate road spaces on Grand River
- 7. Improve pedestrian crossings and walkable neighborhoods
- 8. Densify and increase the variety of local businesses
- 9. Reutilize historic buildings



INTEGRATE GREEN STORMATER INFRASTRUCTURE

2014 FLOOD 89 BLOCKS IN NW DETROIT EXPERIENCED BASEMENT BACKUPS.

707 MILLION GALLONS OF WATER



69% OF PARTICIPANTS SUPPORT USING A RANGE OF GSI STRATEGIES

the factor

Huns the state of the second state of the seco

25

ARE WE ON THE RIGHT TRACK? Does the Team's concepts for green infrastructure strategies match your vision? (select one)

3%	А.	Does not match at all
34%	Β.	Matches somewhat
44%	C.	Matches closely
16%	D.	Matches my vision exactly
3%	Ε.	Other

40%

OF PARTICIPANTS WANT THE EDGE OF ROGELL TO LOOK LIKE NATURAL FOREST

and the second

STEP 1: REMOVE FENCE

Call Table

STEP 2: REMOVE EXTRA PLANT MATERIAL

STEP 3: PLANT TREES

STEP 4: ADD PATH

STEP 6: ADD AMENITIES

ARE WE ON THE RIGHT TRACK? Does the Team's concept for the edge of Rogell match your vision? (select one)

^{12%} A. Does not match at all

^{27%} B. Matches somewhat

47% C. Matches closely

D. Matches my vision exactly

E. Other

6%



ENHANCE OPEN SPACE + THE PUBLIC REALM



NW DETROIT | 2 PARK ACRES PER 1000 RESIDENTS CITY OF DETROIT AVERAGE IS 8

MORE THAN 2,500 PARCELS OF LAND ARE CURRENTLY UNDERUTILIZED IN NW DETROIT

PARTICIPANTS WHO WANT TO CREATE A GREENWAY ALONG THE ROUGE RIVER





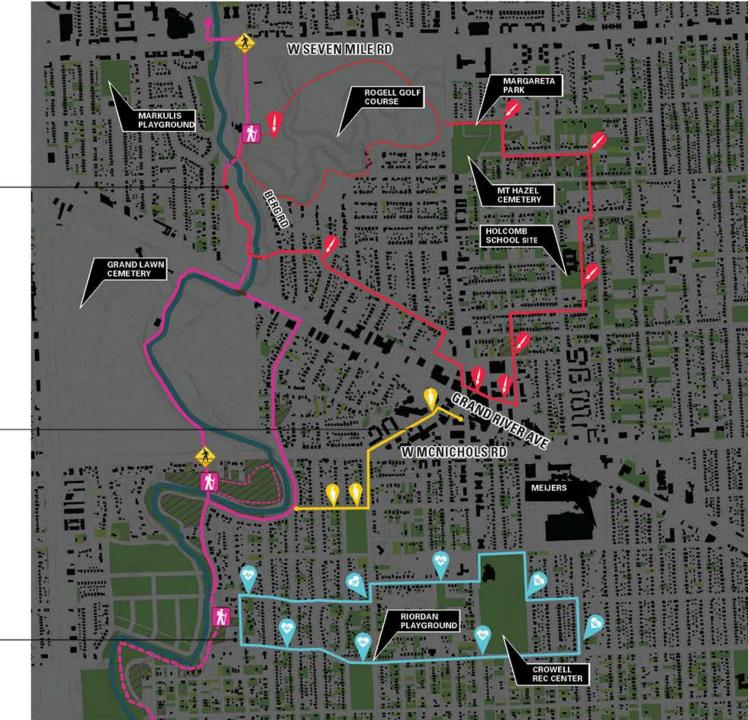
ROUGE GREENWAY at RIDGE ROAD

NEIGHBORHOOD CONNECTIONS

North Loop: The Art Trail

Grand River Connect: The Garden Trail

South Loop: The Fitness Trail





80%

OF PARTICIPANTS BELIEVE THERE SHOULD BE MORE PUBLIC ART

Depter

59%

PARTICIPANTS WANT TO SEE THE ART TRAIL IMPLEMENTED FIRST



ART TRAIL AT HOLCOMB

ARE WE ON THE RIGHT TRACK? Does the Team's concept for reusing underutilized parcels to create greenways and neighborhood connections match your vision? (select one)

4%	A.	Does	not	match	at all	

B. Matches somewhat

^{54%} C. Matches closely

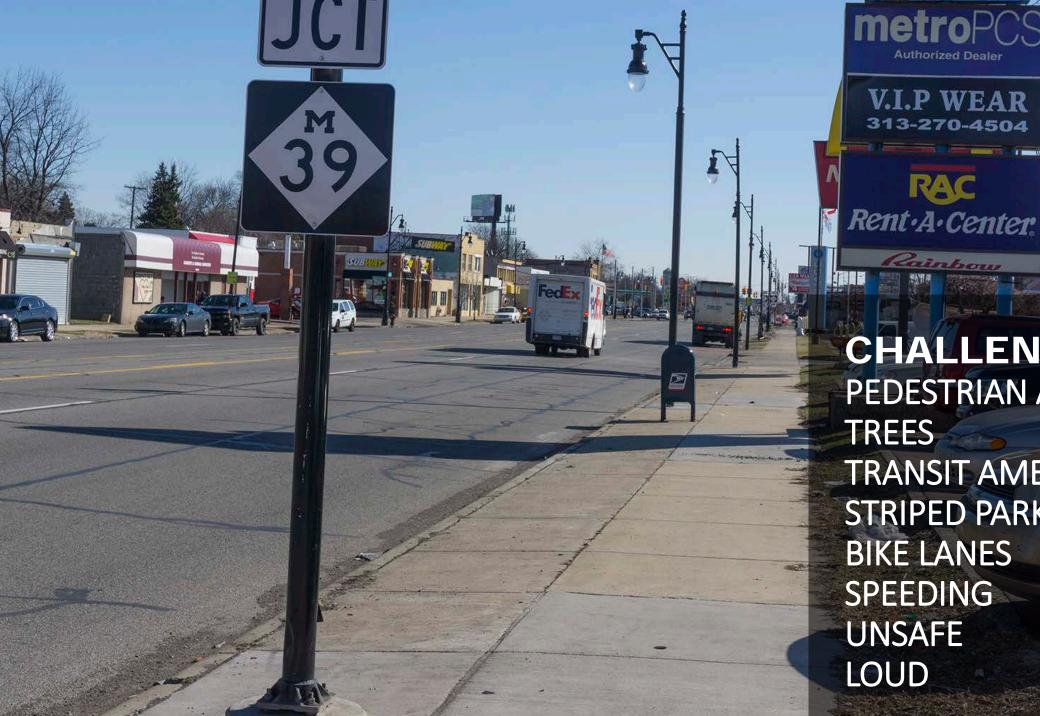
18% D. Matches my vision exactly

E. Other

1



IMPROVE CONNECTIVITY + THE EXPERIENCE OF TRAVEL



CHALLENGES **PEDESTRIAN AMENITIES** TREES TRANSIT AMENITIES STRIPED PARKING **BIKE LANES** SPEEDING UNSAFE

Mc

Authorized Dealer

V.I.P WEAR

313-270-4504

RAC

inbou

LOUD

PARTICIPANTS WHO WANT MORE AMENITIES ALONG GRAND RIVER 61%



ARE WE ON THE RIGHT TRACK? Does the Team's concept for amenities along Grand River match your vision? (select one)

A. Does not match at all

^{25%} B. Matches somewhat

C. Matches closely

D. Matches my vision exactly

E. Other

8%

5

CREATE NEW HOUSING + ECONOMIC OPPORTUNITIES

OLCOMB ELEMENTARY

MORE THAN 250 UNOCCUPIED STRUCTURES IN NW DETROIT

HOLCOMB SITE

23

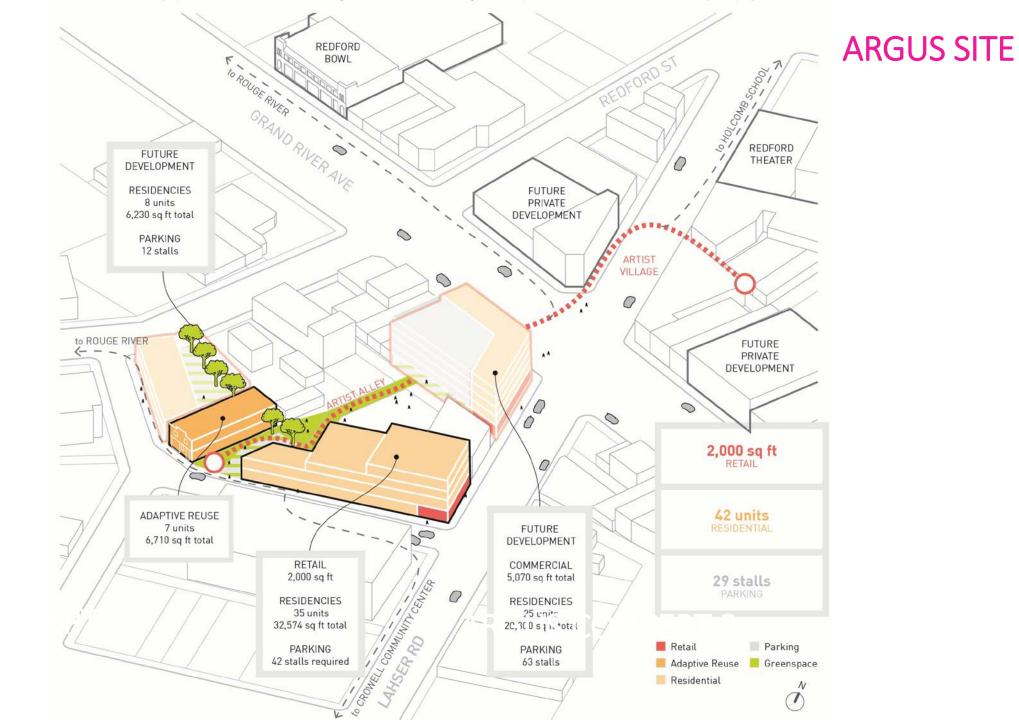
MOST RESPONDENTS WOULD LIKE TO SEE BUILDINGS REUSED AS THEIR #1 PRIORITY

HOLCOMB SITE



15,600 sq ft ART LOOP PUBLIC SPACE





ARE WE ON THE RIGHT TRACK? Does the Team's concept for rehabilitating vacant buildings match your vision? (select one)

^{15%} A. Does not match at all

B. Matches somewhat

42% C. Matches closely

E. Other

5%

HILS + / So

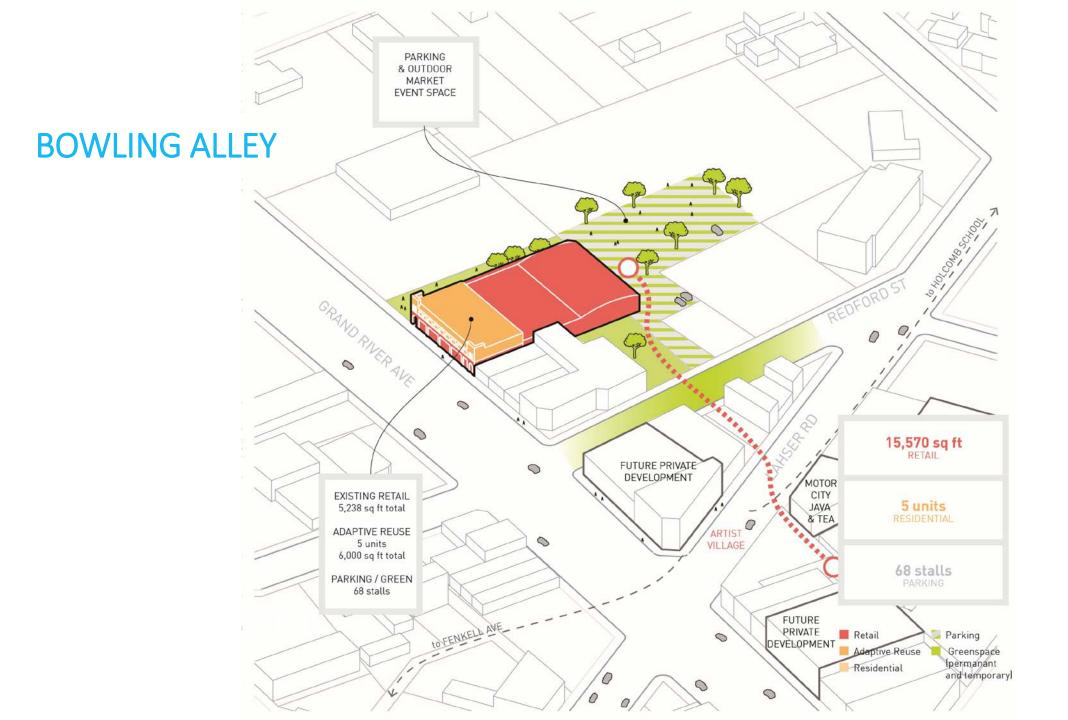
D. Matches my vision exactly



HISTORIC PRESERVATION + ADAPTIVE REUSE

BOWLING ALLEY

~~



MAMMOTH BUILDING

PARTICIPANTS BELIEVE THAT THE MAMMOTH BUILDING SHOULD BE PRIORITIZED FOR ADAPTIVE REUSE

S

EDERAL

GRANDMONT SPRING FAIR FRI/SAT/SUN

I DE YOU WINDING

MAMMOTH BUILDING



to Downtown Detroit

ARE WE ON THE RIGHT TRACK? Does the Team's concept for historic preservation through adaptive reuse match your vision? (select one)

7% A. Does not match at all
29% B. Matches somewhat
46% C. Matches closely
15% D. Matches my vision exactly
3% E Other

7

NEXT STEPS

THIS STUDY INCLUDES



RESEARCH & COMMUNITY ENGAGEMENT



LANDSCAPE & GSI

(Green Stormwater Infrastructure)



STREETSCAPE & MOBILITY



DEVELOPMENT: ECONOMIC, HOUSING, PRESERVATION



ZONING / PARKING STRATEGY

RESEARCH & COMMUNITY ENGAGEMENT

Public the Ballang Fast Press Public Owned Property

forms Stap

- Host Harry

 Duesdespre Republik Devolutionsen ins 2. Garci Nove mediti: Cantan 3. Recentular Pain Harrier Darakor 4. Avalua Roverag Darakor 5. Duesek Oly Hat Orlage 8. Garcet Rev. Work Preve

7 Ferrenau Kelmy Cara Northeast Durant

9 North Reveale's Park Community History

IFALTEN RESTIGUERANT.

R Coulo hui K . B

18. Fill Gdoel Dental Cambr

11. Mateo Faulde Maria 12. Celli Pranisacio 13. Res. Aul Pharmacio

14. Kryladen Dewleitige

Summer – Refine the Vision

- Meet with community associations
- Identify community partners for project implementation
- Engage with schools / youth
- Present final framework strategy
- Fall Begin Testing ideas
- Pop-up installations

Rentro

Secure funding for design & construction

what is brantitul? Northing

GREEN STORMWATER INFRASTRUCTURE

- Work DWSD / DPW to identify potential pilot neighborhood projects Meet with community associations and block clubs to talk details.
- Identify locations for medium & large scale GSI & meet with neighborhood stakeholders

ROUGE RIVER GREENWAY & NEIGHBORHOOD CONNECTIONS

- Work DWSD / DPW / GSD
- Identify opportunities for pilot or pop-up installations to test routes

Street and and

Seek funding for design & construction

STREETSCAPE & MOBILITY

- Work with community groups to identify locations for pop-up installations
- Collaborate with MDOT to run traffic studies & refine recommendations
 - Develop scope of work for engineering and construction drawings

DEVELOPMENT: ECONOMIC, HOUSING, PRESERVATION

- City of Detroit Housing & Revitalization
 Department to release public RFPs late
 summer
- Motor City Match & DEGC Retail study to continue working with local business owners to identify opportunity sites
- Provide consultation to private building owners interested in re-development / historic preservation

ZONING & PARKING STRATEGY

- Work with CPC to refine zoning recommendations to facilitate planning vision
- Collaborate with residents and businesses to review specific parking & zoning recommendations

ULL 1925

LET'S TALK



Northwest/Grand River Planning Strategy



www.detroitmi.gov/northwest