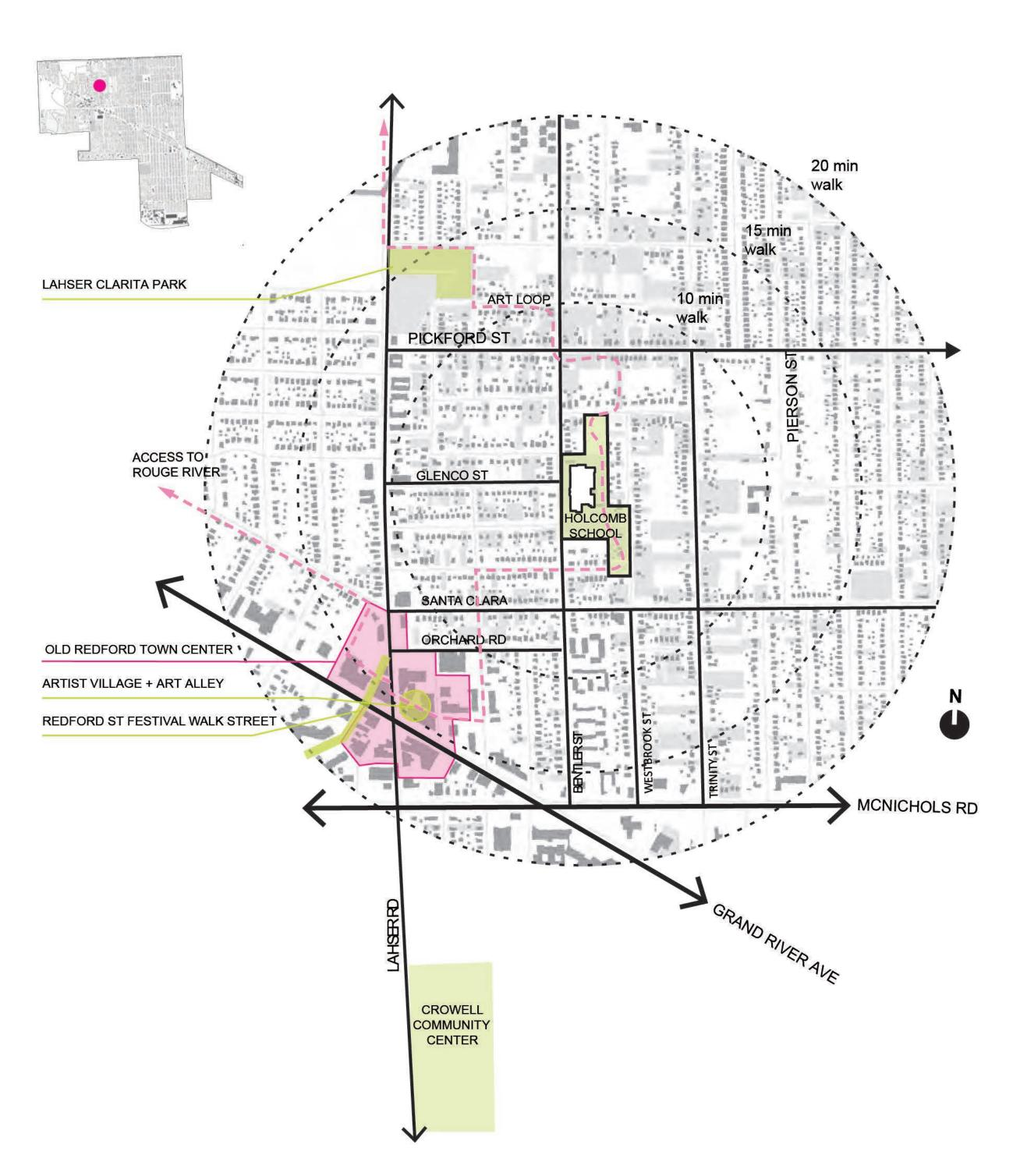


HOUSING


SUPPORT NEIGHBORHOOD STABILIZATION AND CREATE NEW HOUSING OPPORTUNITIES





HOLCOMB ELEMENTARY

Residential rehabilitation of this
1925 school building will maintain
a public anchor for the community.





CAMPUS STRATEGY

Activate underutilized adjacent parcels/structures for re-use.

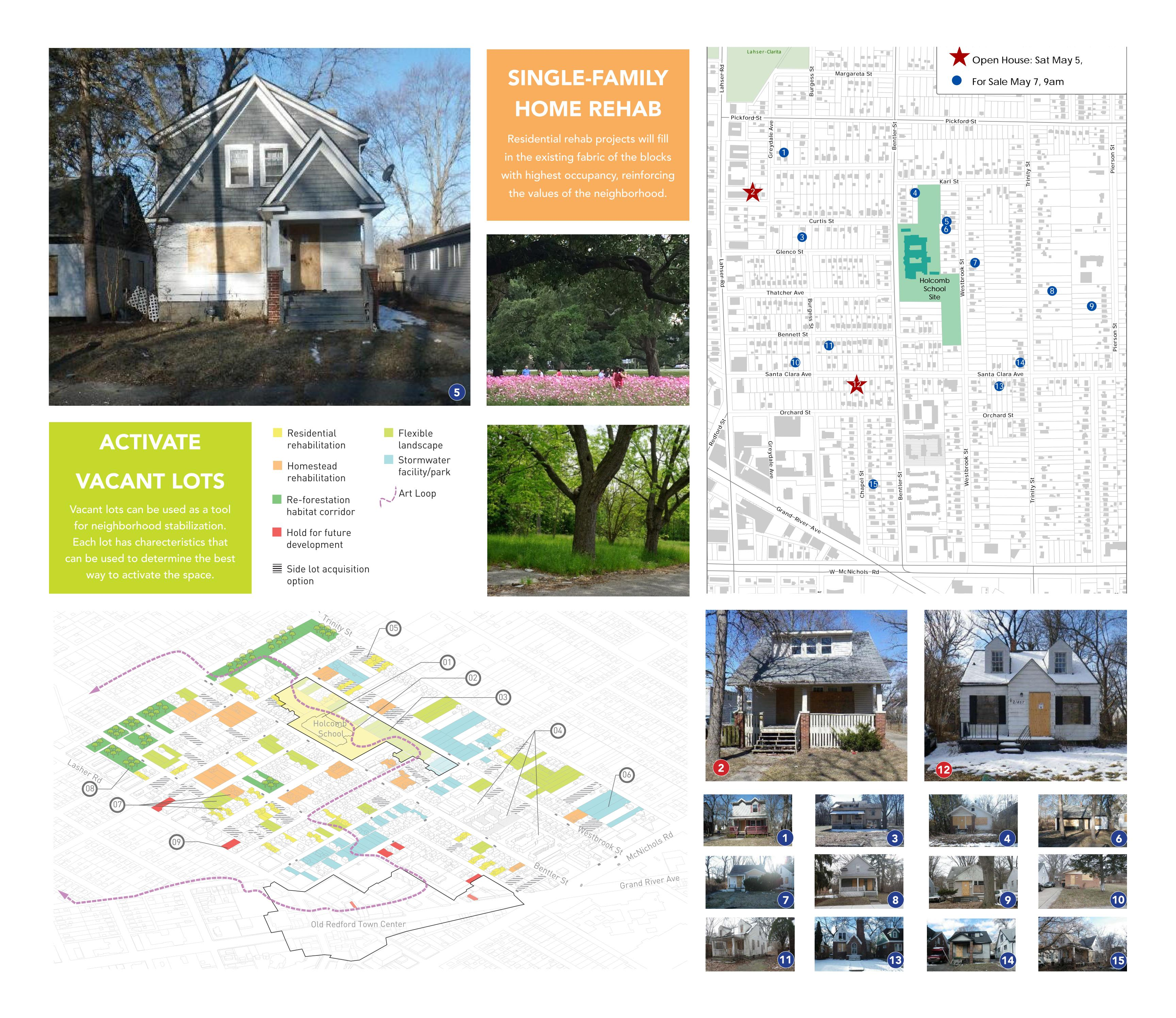
Encourage use of permeable surfaces and productive re-use of buildings.







"MORE THAN JUST STRUCTURES, HISTORIC BUILDINGS HELP TO DEFINE A PLACE AND ITS NEIGHBORHOOD CHARACTER."





PARKS & GREENWAYS

BEAUTIFY & ACTIVATE VACANT LAND TO PROVIDE ACCESS TO NATURE & OPEN SPACE



Green Stormwater Infrastructure, wetland and habitat restoration, and areas for future development.

Site History

Phoenix Club Opens

The Phoenix Club purchases the

land for a golf course in Northwest Detroit. Architect Tom Bendelow

The Course is sold to

the City of Redford.

The Course is sold to

the City of Detroit.

designs the nine-hole course.



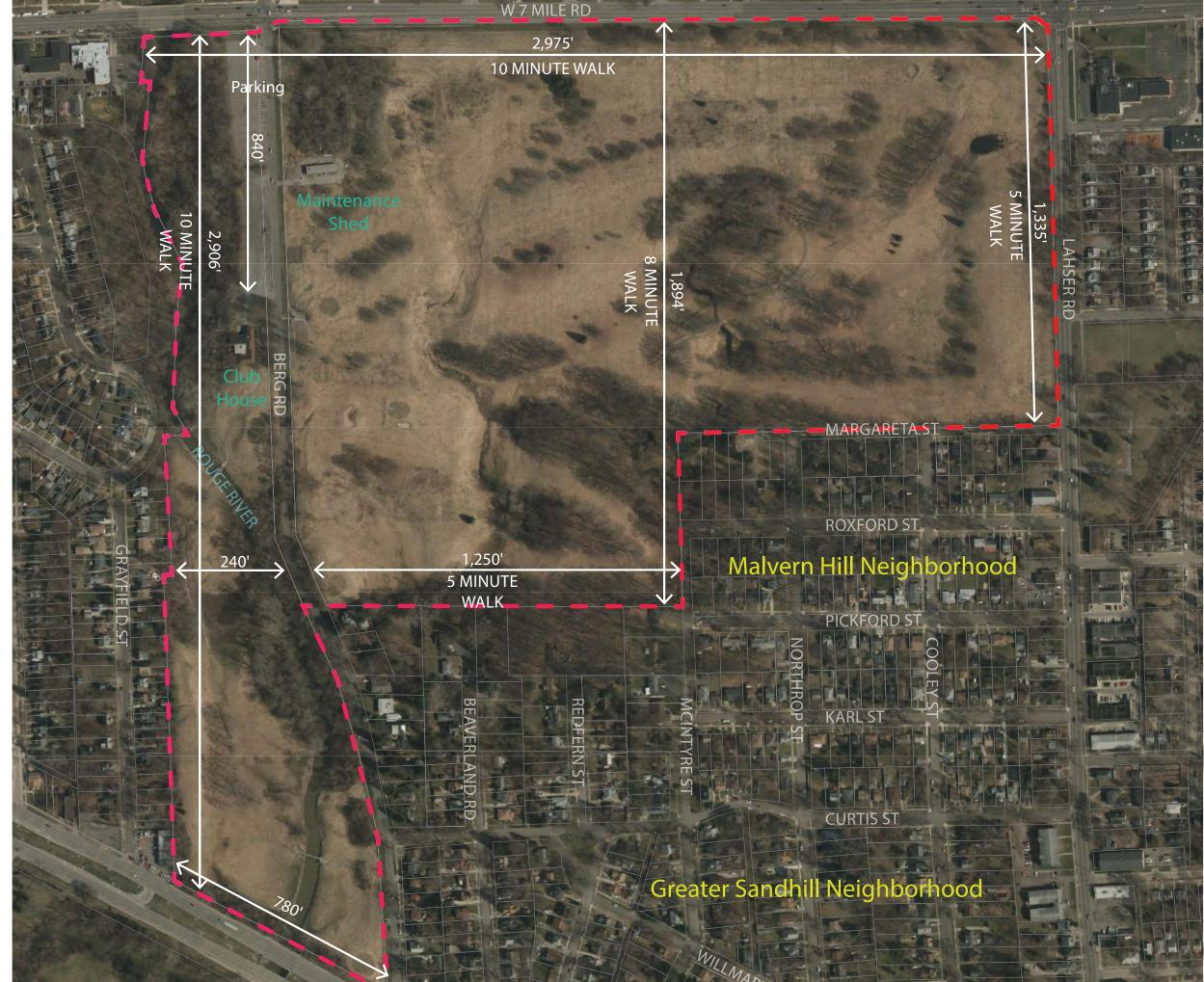
becomes "The New Rogell"


Unable to maintain profitability, Greater Grace Temple shuts down the historic









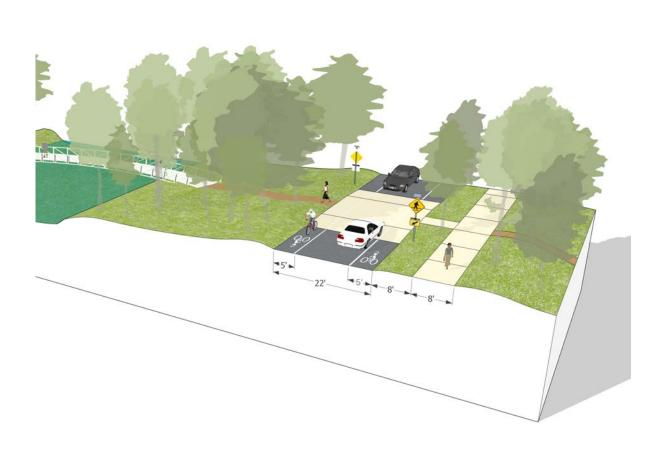


neighbor Greater Grace Temple and becomes

first Black-owned golf course in Michigan.












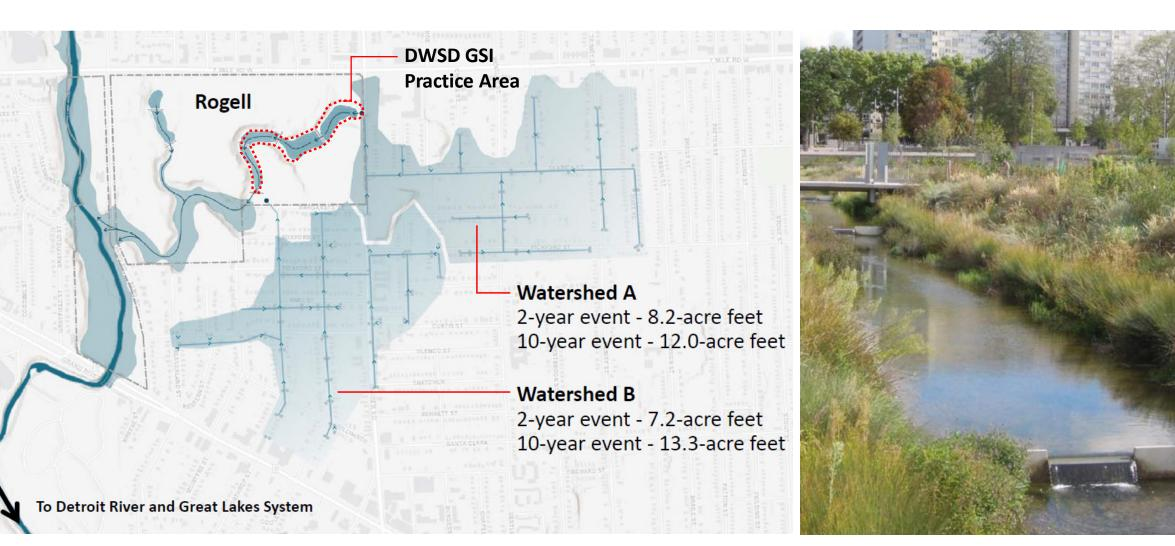
GSI

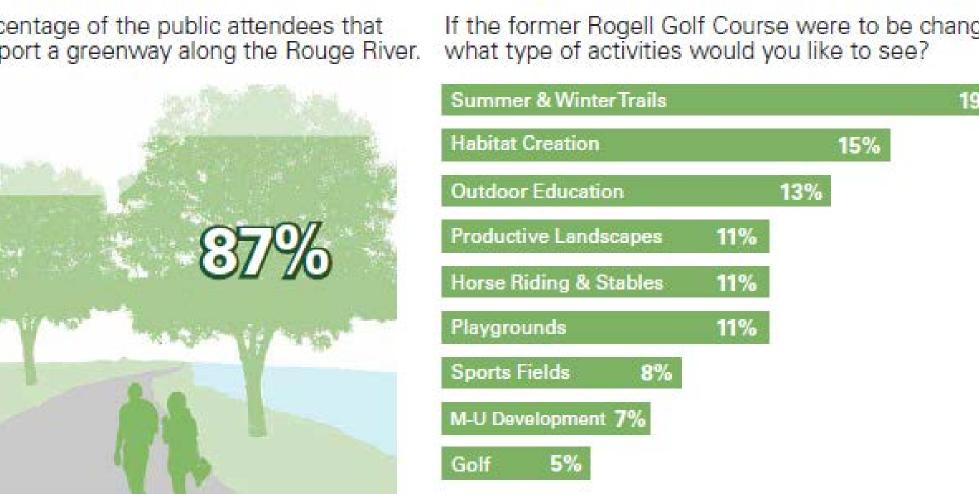
FRAMEWORK







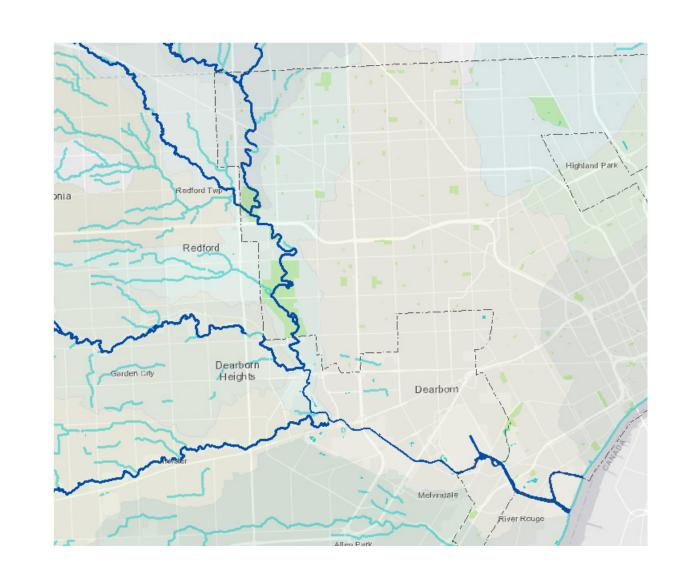







ROUGE RIVER GREENWAY

The Rouge River traverses some of the City's largest and most unique parks. A multi-use path is imagined to connect these parks and adjacent neighborhoods.












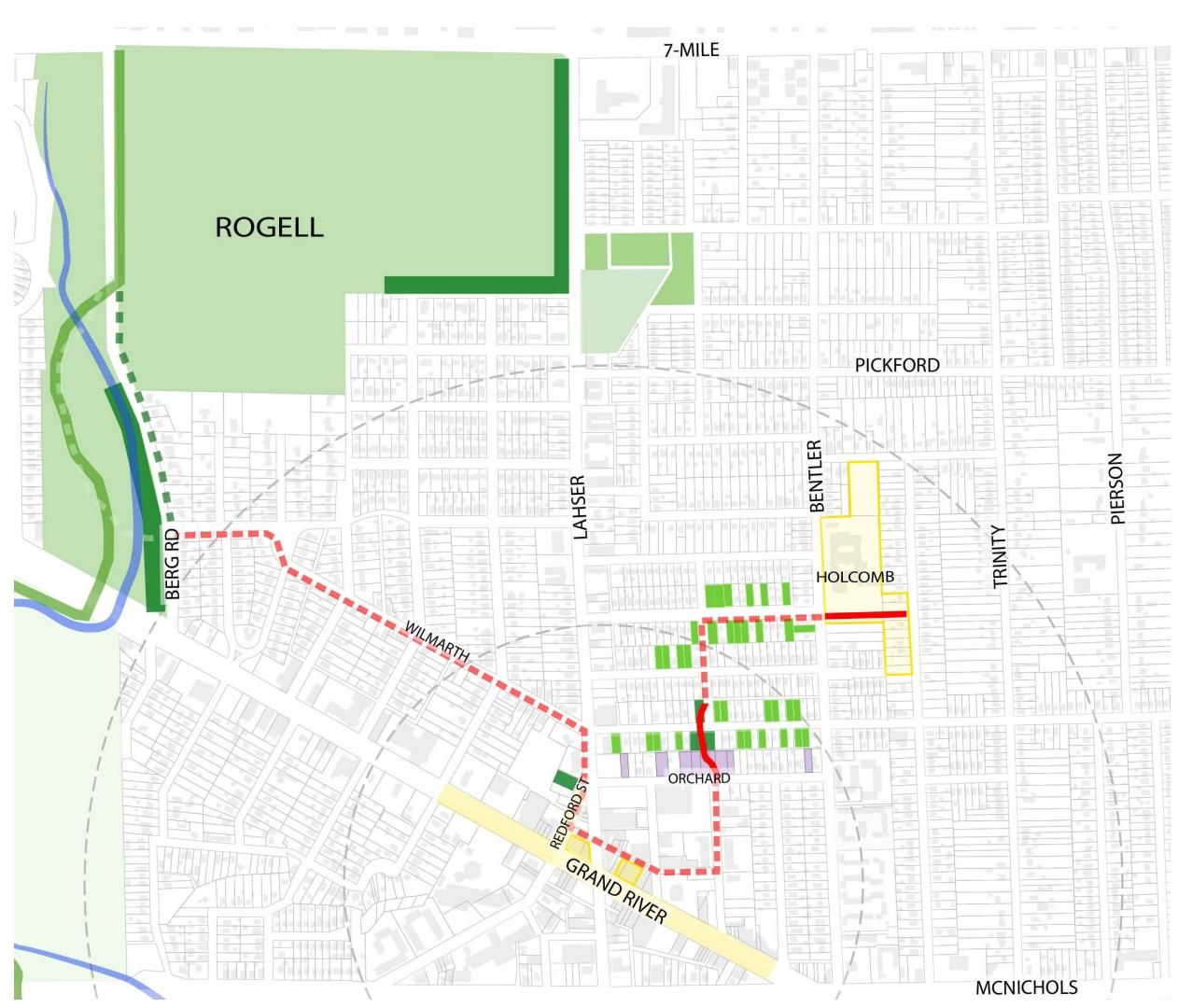






ACTIVATE
VACANT LOTS

Vacant lots can be used as a tool for neighborhood stabilization, via neighborhood pathways, artist installations or simply an intentional planting strategy.





ART LOOP

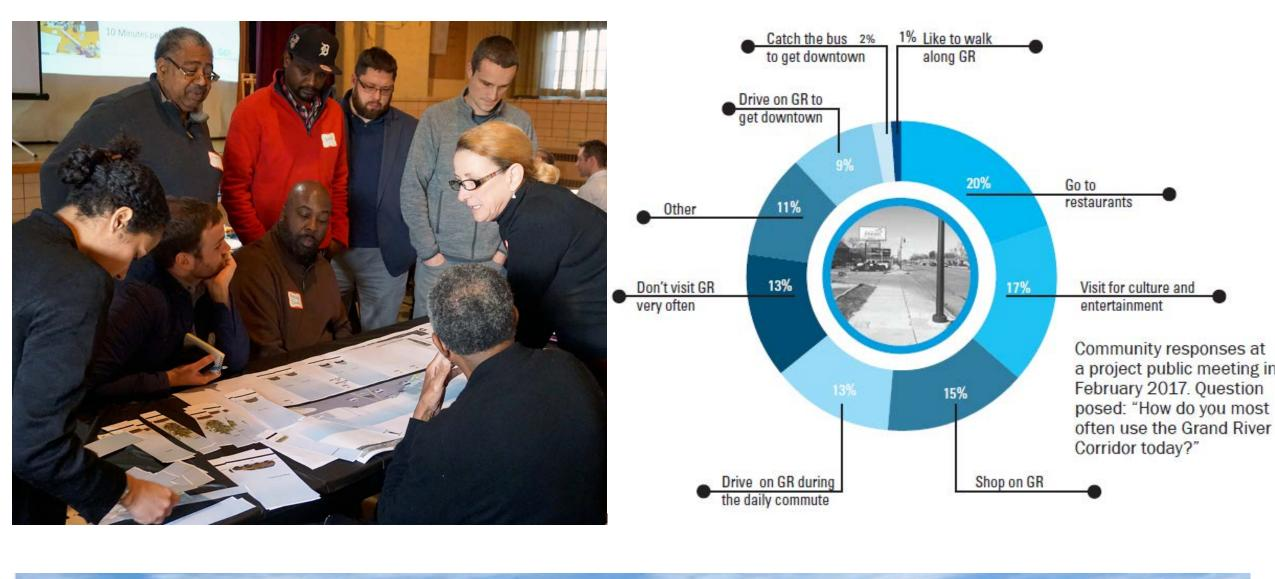
The path concept reflects the growing artist and artisan community; connecting this important asset to other neighborhoods and the Rouge River greenway.






STREETSCAPE & PUBLIC SPACES

PROVIDE SAFE, WELL-LIT, WALKABLE STREETS TO SUPPORT LOCAL BUSINESS

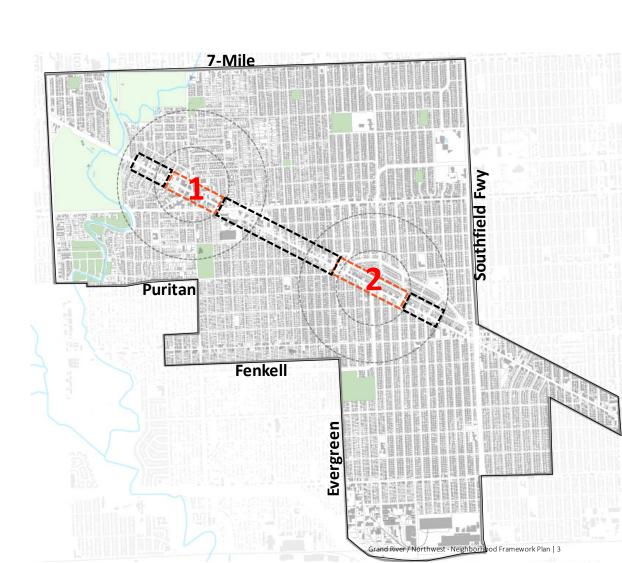




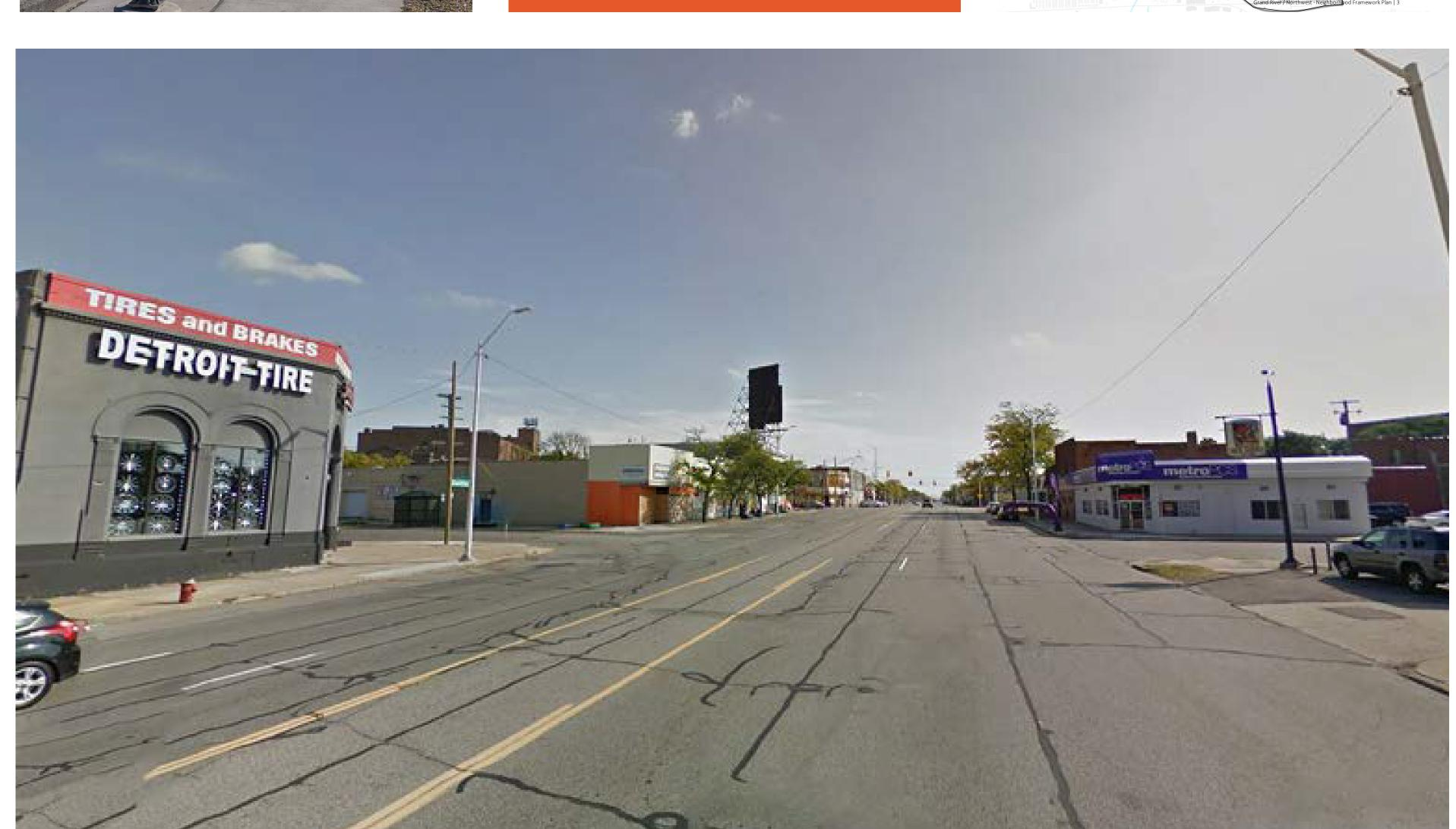


MDOT began a traffic study in

Spring of 2018.






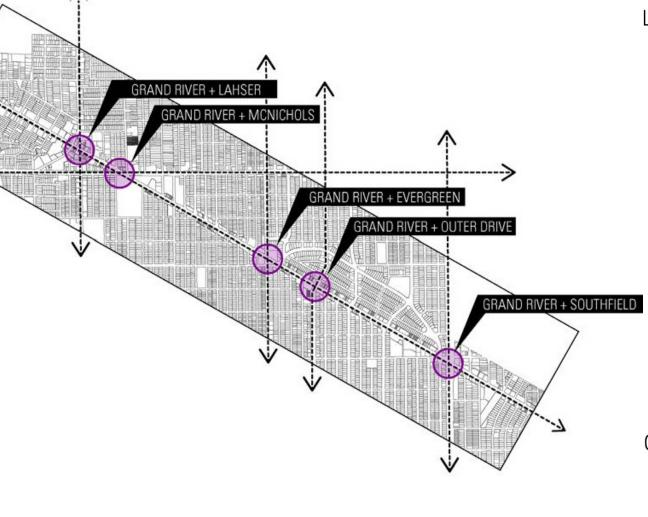

















"SHARED COMMUNITY SPACES SHOULD BE AT THE CENTER OF NEIGHBORHOOD LIFE."




SHARED STREET

Year round opportunity for programming in a pedestrian environment that supports Local Business



GRANDPARKLET

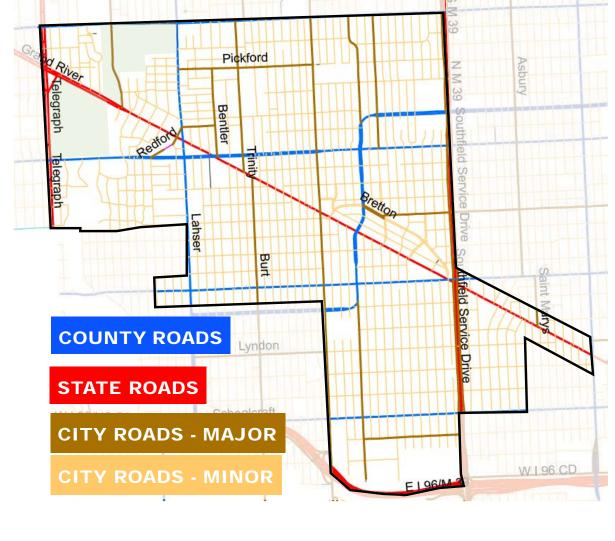
The GRANDpark(let) Converts
unused road space at a dangerous
intersection into a public amenity
with improved safety. One of
many ways City investment can
support change on Grand River.











CITY ROAD BOND

\$6.8 Billion has been allocated to the Grand River Corridor for streetscape improvements from 2018-2021